

Iceland Responsible Fisheries Foundation (IRFF)

Iceland Responsible Fisheries Certification Programme



Icelandic Saithe Commercial Fishery

3rd Surveillance Assessment Report

Certification Body (CB):	Global Trust Certification	
Assessment team:	Vito Romito, Lead Assessor Dankert Skagen, Assessor	
Fishery client:	Samtök fyrirtækja í sjávarútvegi (SFS) (Fisheries Iceland), The Nationa Association of Small Boat Owners, Iceland (NASBO)	
Assessment Type:	Surveillance Assessment 3	
Report Code:	ICE/SAI/002.3/2022	
Report Date:	24 th February 2023	

Global Trust Certification

Quayside Business Park, Mill Street, Dundalk, Co. Louth, Ireland. T: +353 42 932 0912

E: ClientServicesie@nsf.org

Form 9h Issue 2 June 2021 Page 1 of 127



Foreword

The Iceland Responsible Fisheries (IRF) Certification Programme is based on articles and substantive criteria from the United Nations Food & Agriculture Organization (FAO) reference documents, FAO Code of Conduct for Responsible Fisheries (CCRF(1995)) as well as the FAO Guidelines for the Ecolabelling of Fish and Fishery Products from Marine Capture Fisheries (2005/2009).

A full description of the standard-setting arrangements, normative references and processes can be obtained from the Iceland Responsible Fisheries Foundation owns and operates the brand of Iceland Responsible Fisheries including the certification programme.

Form 9h Issue 2 June 2021 Page 2 of 127



1 Contents

Forew	vord	2
1	Contents	3
1.1	List of Figures	5
1.2	List of Tables	6
2	Glossary	7
3	Executive Summary	8
3.1	Assessment Team Details	8
3.2	Details of applicable IRF Documents	
4	Fishery Applicant Details	9
5	Units of Certification	9
6	Assessment Process	_
6.1	Surveillance Meetings	
7	Summary Findings / Background	
7.1	Relevant changes to Legislation/Regulations and the Management Regime	
7.2	Stock status update	
7.3	Landings update	
7.4	Enforcement and Compliance update	
	7.4.1 Enforcement by Fiskistofa	
	7.4.2 Enforcement by the Icelandic Coast Guard	
7.5	Bycatch, habitat and ecosystem update	
	Endangered, Threatened and Protected (ETP) and vulnerable species interactions	
	7.5.1.2 Foodweb considerations	
7.6	Update on consistency to the fundamental clauses of the RFM Fishery Standard	
	tion 1. Fisheries Management	
Jecc	7.6.1 Clause 1.1 Fisheries Management System and Plan for Stock Assessment, Research, Advic	
	Controls 72	e and harvest
	7.6.2 Clause 1.2 Research and Assessment	73
	7.6.3 Clause 1.3 Stock under Consideration, Harvesting Policy and the Precautionary Approach	
	7.6.4 Clause 1.4 External Scientific Review	
	7.6.5 Clause 1.5 Advice and Decisions on TAC	
Sect	ion 2. Compliance and Monitoring	
	7.6.6 Clause 2.1 Implementation, Compliance, Monitoring, Surveillance and Control	
	7.6.7 Clause 2.2 Concordance between actual Catch and allowable Catch	
	7.6.8 Clause 2.3 Monitoring and Control	
Sect	tion 3. Ecosystem considerations	
	7.6.9 Clause 3.1 Guiding Principle	86
	Endangered, Threatened and Protected (ETP) and vulnerable species interactions	86
	Foodweb considerations	91
	7.6.10 Clause 3.2 Specific Criteria	91
8	Update on compliance and progress with non-conformances and agreed action plans	93
	8.1.1 Closed non-conformances	
	8.1.2 Progress against open non-conformances	
	8.1.3 New non-conformances Error! Bookmark	
	8.1.4 New non-conformances	
	8.1.5 New or revised corrective action plans	
	8.1.6 Update on Recommendations	
9	Recommendations for continued certification	
9.1	Certification Recommendation	
9.2	Certification Committee Determination	118



10	References	119
11	Appendices	127
	1 Appendix 1 – Assessment Team Bios	
	11.1.1 Assessment Team Rios	127



1.1 List of Figures

Figure 1. Screenshot of an example of the map in Hafsjá. The colored fields are various closures. One (with	yellow
outline in the West) has been marked, and the label at the bottom gives details of that regulation. The small	all dots
are location of catches (all gears in this example)	20
Figure 2. Spatial distribution of saithe catch as tonnes per square nautical mile per year	22
Figure 3. Number of saithe samples and number of saithe aged at sea and at landing	23
Figure 4. Stations in the Spring groundfish survey (and Autumn groundfish survey (blue)	24
Figure 5. Observed aggregated age-based survey indices (points) and modelled indices (line) - spring surve	
Figure 6. Catch residuals from the model of the catch at age. Blue: measured values above the model fi	it, Red:
measured values below the model fit	26
Figure 7. Survey residuals from the model fit to the abundance indices in the spring survey by year and ag	e (blue
– measured values above the model fit, red – measured values below the model fit	26
Figure 8. Current assessment (red line) compared with previous estimates (2020-2021)	27
Figure 9. Main results of the 2022 assessment	28
Figure 10. Equilibrium catch curve (right panel) and corresponding SSB (left panel) as a function of harve	est rate
(HR). In both panels, the solid red curves indicate the median of the distribution and the ribbons 5, 10, 25,	
and 95 percentiles. The vertical line is HRMGT (0.2) and the horizontal lines Bpa and Blim	31
Figure 11 . History of catches of saithe	32
Figure 12. Historical advice, TAC and landings	33
Figure 13. Quota balance for saithe. Transfer from other species means that parts of the saith quota is u	used to
cover catches of other species	33
Figure 14. Overall number of ICG inspection from 2012 to 2022. Source: ICG, November 2022	39
Figure 15. Air Surveillance hours by RPAS (drone) between May 31st until August 31st 2022	40
Figure 16. Overview of ICG infringement reports in 2017- (1st September) 2022. Source: provided by the	ICG on
the 8 th of November 2022	41
Figure 17. Icelandic cod harvest rate and biomass	42
Figure 18. Icelandic haddock harvest rate and biomass	
Figure 19. Icelandic golden redfish harvest rate and biomass	44
Figure 20. Demersal beaked redfish. Catches, and IS-SMH juvenile (≤30 cm) and biomass indices. Shaded ar	rea and
error bars represent 95% CI. Red horizontal lines indicate average biomass indices for 2017–2019 and for	2020-
2021 used in the advice calculations	
Figure 21. Greenland halibut harvest rate and biomass	
Figure 22. Ling harvest rate and biomass	47
Figure 23. Mackerel harvest rate and biomass.	48
Figure 24. Starry skate harvest rate and biomass	49
Figure 25. Atlantic wolffish harvest rate and biomass	
Figure 26. Spotted wolffish catches, juveniles index, harvest rate and biomass	51
Figure 27. Greater silver smelt harvest rate and biomass	53
Figure 28. Plaice harvest rate and biomass	54
Figure 29. Lemon sole harvest rate and biomass	
Figure 30. Witch harvest rate and biomass	
Figure 31. Tusk harvest rate and biomass.	
Figure 32. Dab harvest rate and biomass.	
Figure 33. Leaf scale gulper shark caught in the annual autumn survey, from 1996 to 2022	
Figure 34. Dogfish caught in the annual spring survey, 1985 to 2022.	
Figure 35. Greenland shark caught in the annual spring survey	63

Form 9h Issue 2 June 2021 Page 5 of 127



Figure 36. Annual total bottom-trawl fishing effort (1000 kW day) based on logbooks from trawl fishery to	argeting
(a) fish, (b) Norway lobster, and (c) shrimp in the whole Icelandic Waters ecoregion between 1996 and 20)21 64
Figure 37. Spatial distribution of bottom-trawl effort (1000 kW hr) based on logbooks from trawl fishery t	argeting
demersal fish, shrimp, and Norway lobster in 2000, 2008, 2014, and 2020.	
Figure 38. MFRI overview of seabed mapping in Icelandic waters between 2000 and 2022.	
https://www.hafogvatn.is/en/research/seabed-mapping.	
Figure 39. Benthos recorded in the autumn Icelandic autumn groundfish survey in 2020. Number (kg) per	
Figure 40. Long term closures and selected fishing distribution around Iceland between 2009-2019	69
Figure 41. Regulatory long-term closures in Iceland, all gear types. Red closures tend to be bottom tr	awl and
sometime all gear closures. Yellow/orange boxes with internal lines near the coast (East, West and Nort	h West)
are longline closures. Open yellow/orange boxes south and southeast of Iceland are lobster trawl restricted	d areas.
For details on each closure including dates and gear restrictions please click on each red box in the A	tlas/GIS
website managed by Fiskistofa at http://atlas.lmi.is/mapview/?application=haf	70
Figure 42. Catches, acoustic index for immatures from autumn surveys, and SSB at spawning time (w	ith 90%
confidence limits since 2016). The SSB value for 2016 and onwards is not directly comparable to historical	al values
because it is based on different assumptions about natural mortality. Catches from the fishing year 2023	
obtained at publishing date and therefore not final	
Figure 43. Main results of the 2022 assessment for saithe	
Figure 44. Overview of ICG infringement reports in 2017- (1st September) 2022. Source: provided by the	
the 8 th of November 2022	80
1.2 List of Tables	
Table 1. Relevant GULF RFM program documents including applicable versions	
Table 2. Applicant details.	
Table 3. Unit of Certification (UoC).	
Table 4. Summary of assessment meetings that took place on October 11 th – 13 th 2022 in Iceland	
Table 5. Reference points for Icelandic saithe.	
Table 6. Harvest rule for Saithe, as reported by ICES	
Table 7. Short term closures in Iceland for the years 2018-2022.	
Table 8. Directorate inspector days on fishing vessels (Source: Fiskistofa, October 2022 on-site audit)	
Table 9. Fiskistofa suspected violations in 2020 and 2021. Source: Fiskistofa 2020 and 2021 Annual Report	
the information between 2020 and 2021 is not directly comparable, and offenses of a similar nature m	•
been combined into one case.	
Table 10. Status of bycatch and associated species in the saithe target and non-target fisheries	
Table 11. Precautionary and management reference points	
Table 12. Short term closures in Iceland for the years 2018-2022.	
Table 13. Fiskistofa suspected violations in 2020 and 2021. Source: Fiskistofa 2020 and 2021 Annual Repo	
the information between 2020 and 2021 is not directly comparable, and offenses of a similar nature m	•
been combined into one case	78

Form 9h Issue 2 June 2021 Page 6 of 127



2 Glossary

AIS Automatic Identification System

B₄₊ Biomass of 4 years and older fish

B_{lim} The biomass limit reference point below which there is a high risk that recruitment will be impaired and that the stock could collapse

B_{loss} The biomass below which there is no historical record of recruitment

B_{MSY} SSB that is associated with Maximum Sustainable Yield (MSY)

B_{pa} Precautionary reference point designed to have a low probability of being below B_{lim}

EEZ Exclusive Economic Zone

EU European Union

ETP Endangered, Threatened and Protected species*
FAO United Nations Food and Agriculture Organization

Fishing mortality which in the long term will result in an average stock size at B_{lim}

Fishing mortality rate that maximizes equilibrium yield per recruit

F_{MGT} Management elected fishing mortality target/limit; usually specified in FMP

FMP Fishery Management Plan

F_{MSY} Fishing mortality which in the long term will result in an average stock size at B_{MSY}

F_{pa} Precautionary reference point for fishing mortality to avoid true fishing mortality being above F_{lim}

HCR Harvest Control rule

ICES International Council for the Exploration of the Sea

ICG Icelandic Coast Guard

ITQ Individual Transferable Quota

IUU Illegal, Unreported and Unregulated fishing

IWC International Whaling Commission

kt kilo tonnes

MCS Monitoring, Control and Surveillance
MII Ministry of Industries and Innovation

MFRI Marine and Freshwater Research Institute (formerly MRI)

MRI Marine Research Institute (now MFRI)

 $MSY \; B_{trigger} \; ICES \; MSY \; framework \; parameter \; that \; triggers \; advice \; on \; a \; reduced \; fishing \; mortality \; relative \; to \; F_{MSY} \; and \; framework \; parameter \; that \; triggers \; advice \; on \; a \; reduced \; fishing \; mortality \; relative \; to \; F_{MSY} \; and \; framework \; parameter \; that \; triggers \; advice \; on \; a \; reduced \; fishing \; mortality \; relative \; to \; F_{MSY} \; and \; framework \; parameter \; that \; triggers \; advice \; on \; a \; reduced \; fishing \; mortality \; relative \; to \; F_{MSY} \; and \; framework \; parameter \; that \; triggers \; advice \; on \; a \; reduced \; fishing \; mortality \; relative \; to \; framework \; parameter \; that \; triggers \; advice \; on \; a \; reduced \; fishing \; mortality \; relative \; to \; framework \; parameter \; that \; triggers \; advice \; on \; a \; reduced \; fishing \; mortality \; relative \; to \; framework \; parameter \; that \; triggers \; advice \; on \; a \; reduced \; fishing \; mortality \; relative \; to \; framework \; parameter \; that \; framework \; parameter \; that \; triggers \; that \; framework \; parameter \; that \; parameter \;$

MSY Maximum Sustainable Yield; the largest average catch or yield that can continuously be taken from a stock under existing environmental conditions

NAFO Northwest Atlantic Fisheries Organisation

NAMMCO North Atlantic Marine Mammal Commission

NEAFC North East Atlantic Fisheries Commission

NPA National Program Action

NWWG North-Western Working Group (within ICES)

SSB Spawning stock biomass; total weight of all sexually mature fish in the stock

SSB_{MGT} Management elected SSB target/limit; usually specified in FMP

SSB_{trigger} SSB level that acts as a trigger when the stock fall below a certain level

TAC Total Allowable Catch

UN United Nations

VMEs Vulnerable Marine Ecosystems

VMS Vessel Monitoring System

Form 9h Issue 2 June 2021 Page 7 of 127

^{*}Species recognised by Icelandic legislation and/or binding international agreements to which the Icelandic authorities are party. Binding international agreements as applicable in Icelandic jurisdiction.



3 Executive Summary

This 3rd Iceland Responsible Fisheries (IRF) surveillance audit was conducted in late 2022 by a team of two auditors, Vito Romito and Dankert Skagen, MD, whose experience, qualification and responsibilities has been detailed below in Section 3.1. These auditors also took part in previous surveillance audits for this fishery. The site visits for the current surveillance were held on site, in Iceland. Meetings with the Client, industry, management, science and enforcement representatives were held on week commencing the 10th of October 2022 to gather information on the fisheries under assessment and to discuss progress relative to any open non-conformances, in addition to the desktop review part of the audit. This fishery audit was combined with the other 6 fisheries certified under the IRF program.

The fishery under assessment continues to remain in compliance with the IRF Standard Revision 2.0. Corrective actions and progress to close the active non-conformances are behind target and new corrective actions have been submitted by the Client and accepted by the CB. No new non-conformance has been identified during the 3rd surveillance activities. The Assessment Team recommends for the existing certification to be maintained.

3.1 Assessment Team Details

Vito Romito, Lead Assessor

NSF International/Global Trust Certification Ltd. Quayside Business Centre, Dundalk, Co. Louth, Ireland.

T: +353 (0)42 9320912 E-mail: <u>vromito@nsf.org</u>

Dankert Skagen, MD, Assessor

Fisheries Science Consultant Fjellveien 96, 5019 Bergen, Norway

Website: www.dwsk.net

The Assessment Team for this assessment was as follows; further details are provided in Appendix 1:

- Vito Romito Lead Assessor, responsible for Section 2 (Compliance and Monitoring) and Section 3 (Ecosystem Considerations).
- Dankert Skagen Assessor, responsible for Section 1 Fisheries Management (which includes requirements on harvest control rule and policy, stock assessment and status, advice and decisions on TAC).

3.2 Details of applicable IRF Documents

This assessment was conducted according to the relevant program documents outlined in Table 1 below.

Table 1. Relevant GULF RFM program documents including applicable versions.		
Document title	Version number, Issue Date	Usage
IRF Responsible Fisheries Management Standard Revision 2.0	Revision 2.0, June 2016	Standard
IRF Certification Requirements Revision 1.2	Version 1.2, October 2018	Process

Form 9h Issue 2 June 2021 Page 8 of 127



4 Fishery Applicant Details

Table 2. Applicant details.			
Applicant Contact Information			
Organisation/Company Name: Samtök fyrirtækja í sjávarútvegi (SFS) (Fisheries Iceland)			
Date:		November 2020	
Address:	Building:		
	Street:	Borgartún 35	
	City:	Reykjavík	
	Country:	Iceland	
	Postal Code:		
Phone:		(354) 591 0300	
Web:		<u>www.sfs.is</u>	
Contact pers	on:	Heiðrún Lind Marteinsdóttir	
Position:		CEO	
E-mail Addre	ss	heidrun@sfs.is	
Applicant Co	ntact Information		
Organisation	/Company Name:	The National Association of Small Boat Owners, Iceland (NASBO)	
Date:		November 2020	
Address:	Building:		
	Street:	Hverfisgötu 105	
	City:	101 Reykjavik	
	Country:	Iceland	
Postal Code:		IS-101	
Phone:		(354) 552 7922	
Web:		www.smabatar.is	
Contact pers	on:	Örn Pálsson	
Position:		Managing Director	
E-mail Address		orn@smabatar.is	

5 Units of Certification

The Unit of Certification (i.e., what is covered by the fishery certificate) is as described below.

Table 3. Unit	Table 3. Unit of Certification (UoC).		
	Common name	Icelandic saithe (Ufsi)	
Species:	(ENG and ISL):		
	Latin name:	Pollachius virens	
Geographical	Area(s)	Iceland 200-mile EEZ within FAO Fishing Area 27	
Stock(s)		Saithe in ICES Division 5a (Iceland grounds)	
Management	t System	Ministry of Industries and Innovation (Iceland)	
		Demersal trawl;	
		Gill-net;	
Fishing gear(s	c)/mathad(c)	Longline;	
risilling geart	s)/illetilou(s)	Danish Seine;	
		Hook and line (Handline) by small vessels;	
		Gears from other Icelandic fisheries legally landing saithe*	
Client Group		Samtök fyrirtækja í sjávarútvegi (SFS) (Fisheries Iceland), The National	
		Association of Small Boat Owners, Iceland (NASBO)	

^{*} Comprised of all other gears contributing <1% to total Icelandic landings of the target species.

Form 9h Issue 2 June 2021 Page 9 of 127



6 Assessment Process

This Assessment constitutes a summary evaluation of the applicant fisheries' continuing conformance (or not) to the relevant IRF Fisheries Standard and Scheme Requirements.

Surveillance audits are required to consider all sections of the IRF Standard, although this may take the form of a summary of relevant and new information that demonstrates the level of conformity to the criteria.

IRF surveillance audits are required to include:

- Compliance and progress of the fishery, specific to agreed corrective action plans against non-conformances raised in the initial certification or subsequent surveillance reports.
 - o Sufficient detail on progress and evidence of close out shall be presented in surveillance reports.
- Changes in the management regime and processes that may affect the outcome of certification.
- New information on the status of stocks from recent survey, assessment and other information of a scientific basis that may affect the outcome of certification.
- Continued compliance with the IRF Standard.

Where areas of new non-conformity arise, these shall be managed in accordance with the Certification Requirements for assigning non-conformances.

6.1 Surveillance Meetings

The table below provides information about the on-site visit meetings held on October $11^{th} - 13^{th}$, 2022 in Iceland for the combined audit of the Icelandic cod, haddock, saithe, Golden redfish, common ling, tusk and summer spawning herring commercial fisheries.

Table 4. Summary of assessment meetings that took place on October 11 th – 13 th 2022 in Iceland.			
Meeting Date and Location	Personnel	Areas of discussion/agenda points	
Date: Tuesday 11 th October 2022 Location: Fornubúðir 5 220, 220 Hafnarfjörður, Iceland	Marine and Freshwater Research Institute (MFRI): Bjarki Elvarsson, Advisory Group Lead, MFRI. Lisa Anne Libungan, Stock assessment herring, MFRI. Steinunn Olafsdottir, Marine biologist, MFRI. GT Assessment Team: Vito Romito Dankert Skagen	 Time schedule for future benchmarks. Changes or revisions to sampling regimes? Contribution by observers at sea (does that mean Fiskistofa?) vs. at landings. At least for saithe, at sea sampling gets smaller fish, perhaps because that is what the freezer trawlers get. For some stocks (e.g. tusk), the number of samples is low – is it sufficient? Previously logistics has been mentioned as a problem – getting samples from landings far from the nearest observer. Is it still so? How about sampling from catches that are processed on board. Discards – updates or new studies? Plans for alternative approaches? Herring: There is a greater contribution from the East where summer spawners is 'bycatch'. How does that influence your control of the total catch over the whole year? We see the clever way of including the I. Hoferi contribution to natural mortality. Are there thoughts of other ways to verify the estimates? Any thoughts of revising reference points according to variations in natural mortality, and more in general: Any plans to revise reference points according to WGREF1-2 and other revisions of standards? Are there closures to protect herring nowadays? Tusk: The contribution from Subarea XIV. Any new developments or initiatives? 	

Form 9h Issue 2 June 2021 Page 10 of 127



- Reasons for the shift in transfer of quotas from negative to positive? Tusk was presumably less valuable than other species in the long line fishery, still true?
- Ling. Apparently, the number of otoliths read goes down for the long liners but not for the trawlers. Problem?
- Golden redfish.
 - Agreement with Greenland practiced but not formally effective any more: plans to revive it
 - Plans for firmer action to bring the fishing mortality down to the target as the stock is expected to decline?
- Recent changes in assessment method, ling and tusk in particular. Have a brief discussion on motives, effects, further plans.
- Cod:
 - Shift from ADCAM to Muppet. Retro-problem solved? There was a mention in the WG report that the discrepancy in the effect on assessed biomass between the surveys could be worth an in-depth study. Plans for that?
 - Reviewers comments to WKICECOD 2021: Explore other time blocks and multi-fleet models for the fishery. Plans to do that?
 - News about stock diversity and metapopulation ideas?
- Long term trends in recruitment: For herring, downward until 2017-18. Ling: Peak 2000 2010, Golden redfish down since 2013, Spotted wolffish downward 1993 2010, low since then. Mostly a scientific question is there something in common, and are there thoughts about more generic ways of handling these fluctuations.
- Retrospective errors: Clearly, a good deal is being done on several stocks, noticed saithe in particular is there more coming? A related question: Is there a better performance measure than Mohs rho? Another, perhaps related issue: Is this a case for really systematic studies of conflicting evidence in various sources of data cfr. note on cod.
- Reference points: Thoughts on recent developments in ICES. How much does that matter for Iceland? Are there stocks where reference points cause problems (for example undue constraints on the fishery, difficulties with explaining changes and their implications etc.)

Ecosystem effects of the fisheries

- Non-Conformance 1: (applicable to all certified fisheries): Although required by legislation, there is evidence of extensive non-reporting/under-reporting of seabirds and marine mammals bycatch in fishing logbooks.
 Regarding NC 1, what are the updates and developments addressing the issue for
 - 2021/2022?

 Non Conformance 2: There is insufficient evidence that adverse impacts of the
 - cod, haddock and saithe fisheries on the following ecosystem components:
 - 1. Spotted wolffish, and;
 - 2. Common loon

are being considered and appropriately assessed and effectively addressed, consistent with the precautionary approach.

Regarding NC 2, what are the updates and developments addressing the issue for 2021/2022?

- What survey abundance, interaction, catch and / or status updates information can be provided about the OSPAR listed threatened and/or declining species: 1) dogfish/spurdog, 2) Greenland shark 3) porbeagle shark, 4) basking sharks and 5) leafscale gulper sharks?
- Can the assessment team be provided with total catch in numbers of Grey skate (Dipturus flossada / batis) for the latest available MFRI survey? Any additional

Form 9h Issue 2 June 2021 Page 11 of 127



		updates on the state of this endangered species / complex? Any specific management measures for this species? Whales. Have there been any recent interactions (past 2 years) with Blue whales and Northern right whales for the fisheries under assessment? Updates on the use of use bycatch mitigation measures on longline fisheries (e.g. tori lines, night settings, acoustic devices) for gillnetters (e.g. pingers trials, actual deployment, other) and for trawlers (escape panels, excluder devices, bobbins, rock hoppers) or equivalent practices? To what extent are such bycatch reduction devices / practices used in these fisheries? Harbour porpoise updates in Iceland (e.g. surveys), status and management? Any updates on the work carried out by Iceland in relation to the upcoming US MMPA seafood importing requirements? Do you have updated bycatch information in Icelandic fisheries (e.g. cod gillnets, lumpfish nets, other gear) for A) harbour porpoise, harbour seals, grey seals, harp, ringed, hooded and bearded seals or B) seabirds for 2020-2021? (data was provided for 2016-2019). Any updated MFRI or other reports on the by-catch of seabirds and marine mammals in Icelandic fisheries (not specifically relating to lumpfish)? Any updated MFRI or other reports on the by-catch of seabirds and marine mammals in Celandic fisheries (not specifically relating to lumpfish)? Any pingers testing updates from 2021 or 2022? Habitat. The 2021 ICES Ecosystem overview report¹ highlights that based on analysis of electronic logbook data an area of about 79,000 km² in total was disturbed/fished by towed bottom-fishing gears in 2013, composing 10% of the ecoregion. This figure jumped to 132,485 km² in 2018, corresponding to ca. 17.5 % of the ecoregion's spatial extent. This happened despite the fact that overall bottom trawl effort has decreased (Figure 7) between 2013 and 2018. Is that because the effort has spread out more in the region? Have any management considerations being discussed or made on how to potentially manage the spr
		Are there research or management updates resulting from the work of this group? Last year the MFRI reported noted that they had proposed new closures to protect vulnerable ecosystems to the Ministry of Fisheries. Did these include
Date: Wednesday 12 th October 2022	Icelandic Coast Guard:	Enforcement Laws and Regulations. In the past 12 months, have there been any significant amendments or changes to Icelandic fisheries laws / regulations with a bearing on enforcement activities?

 $^{1} \underline{\text{https://www.hafogvatn.is/static/files/2022 2/ecosystemoverview icelandicwaters 2021.pdf}} \\ ^{2} \underline{\text{https://www.frontiersin.org/articles/10.3389/fmars.2020.00131/full}}$

Form 9h Issue 2 June 2021 Page 12 of 127



Location: Skógarhlíð 14, 105 Reykjavík

Asgrimur L. Asgrimsson, Chief of Operations, Icelandic Coast Guard.

Björgólfur H. Ingason, Chief controller, Icelandic Coast Guard;

GT Assessment Team: Vito Romito Dankert Skagen

- Post Covid operational updates.
- Has the level of resources and monitoring effort remained similar/changed in past 1-2 years?
- Have there been changes over the 2021/2022 season in the systems or patrolling vessels/assets used for enforcement (i.e. new vessels or other)?
- How many airborne fisheries patrol hours have been conducted over the last fishing season?
- Any other updates regarding enforcement assets (e.g. drones)? Use other electronic reporting systems?
- Boardings rate and type/ number of violations recorded (most recent year/season)? What are the most commonly occurring violations? Is enforcement data available by gear type or fishery (i.e. for cod, haddock, saithe, golden redfish, ling, tusk, herring under assessment)? Foreign vessels boarded? Could you please provide us with tables/figures for this information as done in past years?
- How many prosecutions and reprimands made against skippers did these activities (overall enforcement activities) result in? Could you please provide us with tables/figures for this information as done in past years?
- Are there many violations of fishermen fishing over their TAC, or buying new TAC late (for overages)?
- This is the topic of Non Conformance 1. Enforcement of, and levels of compliance with, logbook reporting of interactions/bycatch between seabirds and marine mammal (especially in gillnets, longlines and trawl gear)? Is the new App in use in small vessels effective for catch recording? Updates and changes in the past 1-2 years? Any prosecutions for failing to report bycatch?
- This is the topic of Non Conformance 2. Spotted wolffish can now be released after capture as per new 2020 regulation. Are fishermen reporting released vs landed spotted wolffish as different entries in the logbooks? Any other information on the subject?
- Have there been any major changes in overall violation/compliance rate in the past 2-3 years?
- Reporting requirements and or issues with lost fishing gear (e.g. longline, gillnets)?
- Any changes to the range of monetary and operational penalties for infractions to fisheries regulations?
- Are there any repeating offenders in Icelandic waters?
- Any instances of serious IUU fishing by Icelandic or foreign vessels in the past 2 years?

Date: Wednesday 12th October 2022

Location: Planned to be in at the Fiskistofa HQ but revised to remote video call due to staff unavailability.

Directorate of Fisheries/Fiskistofa:

Erna Jónsdóttir, Head of Administration Division, Fiskistofa.

Sævar Guðmundsson, Head of Department, Fiskistofa.

GT Assessment Team: Vito Romito Dankert Skagen

- Legislation. Changes that matter? Plans for revisions there was a process some years ago to revise fishery regulations as a whole, has it stopped? Any good places to find laws and regulations on the internet, English translations in particular.
- Rules and regulations for the smaller vessels any updates for the past 2 seasons?
- Transfer of quotas, in particular between species. Is this a potential problem if they lead to overages – are there thoughts of revisions or modifications of that rule? Is there information about which species are source and receiver?
- What is the actual status now for accounting for expected catches by foreign vessels when setting the local TAC? Haddock and several others.
 - Changes or revisions to sampling regimes? Contribution by observers at sea (does that mean Fiskistofa?) vs. at landings. At least for saithe, at sea sampling gets smaller fish, perhaps because that is what the freezer trawlers get. For some stocks (e.g. tusk), the number of samples is low is it sufficient? Previously, logistics has been mentioned as a problem getting samples from landings far from the nearest observer. Is it still so? How about sampling from catches that are processed on board.
- Discards any monitoring activities by Fiskistofa?

Form 9h Issue 2 June 2021 Page 13 of 127



- How many days have directorate inspectors spent on board of fishing vessels in the last fishing season for which information is available? What is the average inspector coverage % on bottom trawlers, longliners, gillnetters (cod if possible) and pelagic trawlers? Can the assessment team be provided with figures for the 2021/2022 season, as done in previous audits?
- The short-term closure monitoring system was transferred to Fiskistofa in the fall of 2020. Regulation regarding the short-term closures was changed in 2020, and the size limit was increased for cod, which led to significant decrease in the number of closures." How many closures have there been in 2021/2022 for each species in question (cod, haddock, saith, redfish, ling, tusk, ISS herring)?
- Monitoring of less valued species including elasmobranchs in the catch record (landed species) – is this something which has been started already by Fiskistofa? We note that a number of shark species are listed by OSPAR as threatened and/or declining species: 1) dogfish/spurdog, 2) Greenland shark 3) porbeagle shark, 4) basking sharks and 5) leafscale gulper sharks?
- We discussed previously a report from the Icelandic National Audit Office (NAO) from 2018, noting that more quantitative data are needed to substantiate the conclusions that rate if discards are low and that there are few irregularities in connection with re-weighing of catches after de-icing in Iceland. In continuing to review actions implemented to improve some of the shortcoming identified in the report, what progress / updates have there been in the past 12 months? Act No. 57/1996 empowers the Fisheries Directorate to monitor all weighing by a weighing license holder for a period of up to six weeks in cases where monitoring of the weighing license holder by the Directorate detects a significant deviation of the percentage of ice in the vessel's catch in a particular fish species, compared to the average ice percentage for that vessel, has this measured been applied in 2021/22? Are there examples of this?
 - Corrective Action relating to Non-Conformance 1 (applicable to all certified fisheries): Although required by legislation, there is evidence of extensive non-reporting/under-reporting of seabirds and marine mammals bycatch in fishing logbooks. Regarding NC 1, are there updates, new information or developments addressing the issue?
 - 2. <u>Corrective Action relating to Non-Conformance 2</u>: There is insufficient evidence that adverse impacts of the cod, haddock and saithe fisheries on the following ecosystem components:
 - Spotted wolffish, and;
 - Common loon
 - are being considered and appropriately assessed and effectively addressed, consistent with the precautionary approach.
 - Regarding NC 2, are there updates, new information or developments addressing the issue?
- According to section 2 of Act no. 57/1996, concerning the treatment of commercial marine stocks, discard of catches is prohibited. However, minor exceptions include: a) Non-value catches and b) Heads and other refuse from working or processing. What species or species groups are considered non value catches?
- 2021 Fiskistofa Annual report (https://www.fiskistofa.is/media/arsskyrslur/arsskyrsla-2021.pdf). We have questions about a few entries when compared form 2020 and 2021. Can you comment on some of the entries where we couldn't find and compare data in the

Form 9h Issue 2 June 2021 Page 14 of 127



		 2021 report, especiailly the Afladagbók, Vanskil afladagbókar and the Mál vegna umframafla entries? Collaboration between the Coast Guard and Fiskistofa relating to fisheries monitoring and enforcement activities. Updates for the past 12-18 months? Any specific updates relating to work on discards, bycatch monitoring, new app reporting (small vessels)? Updates on the use of use bycatch mitigation measures on longline fisheries (e.g. tori lines, night settings, acoustic devices) for gillnetters (e.g. pingers trials, actual deployment, other) and for trawlers (escape panels, excluder devices, bobbins, rock hoppers) or equivalent practices? To what extent are such bycatch reduction devices / practices used in these fisheries? What can Fiskistofa observers say about the use of these devices in the Icelandic fisheries? Any other mentionable changes or updates for the 7 fisheries in question that may relate to day to day operations and monitoring activities worth discussing?
Date: Thursday 13 th October 2022 Location: Remote, Video Call	Yann Rouxel, Bycatch Programme Manager The Royal Society for the Protection of Birds (RSPB) GT Assessment Team: Vito Romito Dankert Skagen	 Seabird bycatch data Adoption of bycatch reduction devices in the fleet Non Conformances relating to seabird bycatch and timeline for closure
Date: Thursday 13 th October 2022 Location: Iceland Ocean Cluster (Hus Sjavarklasans ehf. (Grandagardi 16, Reykjavík) — new IRFF office	Client meeting (including closing meeting) Kristján Þórarinsson, Population Ecologist, Fisheries Iceland; Hrefna Karlsdóttir, Senior Advisor at Fisheries Iceland. Iceland Responsible Fisheries foundation (IRFF) Sigrid Merino, CEO, IRFF. GT Assessment Team: Vito Romito Dankert Skagen	 Brief review or key highlights of the 2021/2022 fishing season for cod, haddock, saithe, golden redfish, ling, tusk and ISS herring. Any key issues or updates from an industry perspective? Any significant changes in the management system, key laws or regulations in the past 12 months? Other regulatory updates of mention? Any updates relating to the day to day operations of the large and small fleet sectors? U.S. MMPA seafood importing requirements. What work has occurred in Iceland in the past 12 months to address these restrictions? Updates on the use of use bycatch mitigation measures on longline fisheries (e.g. tori lines, night settings, acoustic devices) for gillnetters (e.g. pingers trials, actual deployment, other) and for trawlers (escape panels, excluder devices, bobbins, rock hoppers) or equivalent practices? To what extent are such bycatch reduction devices / or practices used in these fisheries? Any updates? Non-Conforming Areas and Corrective Actions Corrective Action relating to Non-Conformance 1: Although required by legislation, there is evidence of extensive non-reporting/under-reporting of seabirds and marine mammals bycatch in fishing logbooks Regarding NC 1, what are the updates, new information or developments addressing the issue? Any recent updates relating to the smartphone app deployed to facilitate recording of marine mammal and seabirds' bycatch in smaller vessels? Feedback from the small vessel sector about implementation? Is it helping collect bycatch information?

Form 9h Issue 2 June 2021 Page 15 of 127



Corrective Action relating to Non-Conformance 2: There is insufficient evidence that adverse impacts of the cod, haddock and saithe fisheries on the following ecosystem components:

Spotted wolffish, and;

Common loon

are being considered and appropriately assessed and effectively addressed, consistent with the precautionary approach.

Regarding NC 2, what are the key developments regarding spotted wolffish (e.g. relating to research activities and/or live releases in the fishery)? Has spotted wolffish been released in the past season? Catches in 2020/2021 were 1,300 t against a TAC of 314 t, while catches in 2021/2022 were 927 t (Fiskistofa website) against a 377 t TAC. Is the excess catch (over the TAC) released alive? Can we confirm if the excess catch (over the TAC) has been released alive and if that catch is reported as a separate entry in the logbooks?

- Any other changes or updates of mention for the 7 fisheries in question that may relate to day to day operations and industry activities, management, research, assessment and advice, or mitigation of ecosystem effects of fisheries we should discuss?
- General summary of findings from the week's meetings.
- Corrective actions for active non-conformances, updates, clarifications and discussions.
- Reporting timelines and next steps in the audit process.
- Questions and answers.

Form 9h Issue 2 June 2021 Page 16 of 127



7 Summary Findings / Background

7.1 Relevant changes to Legislation/Regulations and the Management Regime

Fisheries legislation

Iceland has an established Marine Policy and a structured management system³ covering all commercial species, including saithe⁴. There is a principal Act (last amendment No 116/2006)⁵ and a number of supporting Acts and Regulations for the management of the fishery. Article 1 in the principal act states the overall objective for Icelandic fisheries management: The exploitable marine stocks of the Icelandic fishing banks are the common property of the Icelandic nation. The objective of this Act is to promote their conservation and efficient utilisation, thereby ensuring stable employment and settlement throughout Iceland.

Institutions

There are a number of inter-related government agencies within the system under the direction of the Ministry of Food, Agriculture and Fisheries which has ultimate responsibility. The Ministry of Food, Agriculture and Fisheries ⁶ in Iceland is the principal management organization responsible for Icelandic fisheries and has the ultimate responsibility for fisheries management. They act according to law issued by the parliament (Alþingi), and according to advice from the Marine and Freshwater Research Institute (MFRI). The executive body is the Directorate of Fisheries (Fiskistofa)⁷, which is responsible for the implementation of Fishery Regulations on behalf of the Ministry. Key functions of the Directorate of Fisheries include implementation of regulations, collection and collation of fishery catch data, managing and policing the Icelandic ITQ system and supporting research, survey work and Coastguard surveillance activities. The Icelandic Coast Guard⁸ is responsible for control at sea, both of the catches and the quality of the vessels. It performs sea and air patrols and monitoring of fishing within the Icelandic zone. It also operates the Icelandic Maritime Traffic Service within its operations centre which has a key role in ensuring safety at sea but can also take action if the behaviour of a fishing vessels is unusual. The Marine and Freshwater Research Institute (MFRI)⁹ conducts a wide range of marine research and provides the Ministry with scientific advice. MFRI has wide international cooperation in all major fields of marine science, as indicated by its publication record¹⁰.

A recent change in the legislation has facilitated surveillance of activities at sea¹¹, in order to facilitate enforcement of rules and regulations in fishing operations and handling of catches.

TAC and ITQ system

Limiting the total annual catch of saithe is achieved primarily by an annual TAC. The TAC is set by the Ministry taking advice from MFRI, which is responsible for collecting and analysing scientific data on the stock.

Form 9h Issue 2 June 2021 Page 17 of 127

^{3 &}lt;a href="http://www.fiskistofa.is/english/fisheries-management/">http://www.fiskistofa.is/english/fisheries-management/

⁴_https://www.government.is/topics/business-and-industry/fisheries-in-iceland/fisheries-management/

⁵ https://www.althingi.is/lagas/nuna/2006116.html

⁶ https://www.government.is/ministries/ministry-of-food-agriculture-and-fisheries/

⁷ http://www.fiskistofa.is/english

⁸ http://www.lhg.is/english

⁹ https://www.hafogvatn.is

¹⁰ https://www.hafogvatn.is/is/midlun/utgafa/ritaskra

¹¹ https://www.althingi.is/altext/stjt/2022.085.html



Management also includes for a for consultation with stakeholders.

The MFRI advice is based on calculations done within the framework of ICES (The International Council for Exploration of the Sea)¹² by the ICES North-Western Working Group (NWWG)¹³, according to standards approved by ICES in regular benchmark assessments. For saithe, the last benchmark was in 2019¹⁴. ICES provide advice, which normally, but not necessarily is followed by MFRI and subsequently by the Ministry. The ministry also seeks advice from ICES on management plans.

In 2020, because of the ongoing Covid 19 epidemic, the advice was made by MFRI according to the management plan, based on an assessment performed by MFRI following ICES standards, without involving ICES.

There is a management plan in place for most commercial stocks in Iceland, including saithe, The statement by the Ministry on the management process was revised in 2022 and now states: *The decision on the annual TAC for each stock is by law anchored in the formal advice presented by the Marine and Freshwater Research Institute in June each year. ICES provides advice as well so both ICES and the MFRI advise on research and harvesting policy in general. The recommendation given by the MFRI for the main commercial species is peer reviewed by the Advisory Committee (ACOM) of ICES every year. While the scientific advice has been closely followed by the Minister of Fisheries and Agriculture in recent years, the purely scientific advice is nonetheless subject to a wide formal and informal consultative process involving industry stakeholders et al.¹⁵*

When harvest rules have been established in a management plan, as for saithe, the Ministry recognizes an obligation to set the TAC accordingly. The current management plan for saithe was last examined and approved by ICES in 2019.^{16,} The plan is publicly available ¹⁷.

The total annual TAC is distributed on vessels as individual transferable quotas (ITQ), managed by the Directorate. The ITQ system has evolved gradually in Icelandic fisheries management and was fully implemented in 1990. The legal basis for the ITQ system is the principal fisheries management act (116/2006)¹⁸. The main elements are:

- 1 Each vessel is assigned a quota share (%) in each stock, initially based primarily on catch history over a reference period.
- 2 The annual allowable catch for each vessel from each stock is obtained by multiplying the TAC of the year and the vessel's quota share (as a proportion).

Quotas can be transferred between vessels; this applies both to quota shares and annual catch allotments. For most stocks, including saithe, quotas can also be transferred between years and between species, but only within limits. Quota transfer is intended to promote rationalisation and thus increase profitability in the industry, as well as reducing the incentive for discarding, but there has been concern that it can be used to legalize over-

Form 9h Issue 2 June 2021 Page 18 of 127

^{12 &}lt;a href="https://www.ices.dk/Pages/default.aspx">https://www.ices.dk/Pages/default.aspx

¹³ https://ices-library.figshare.com/articles/report/Northwestern Working Group NWWG /19771381?file=36007535

^{14 &}lt;u>https://ices-</u>

library.figshare.com/articles/report/Workshop on the Benchmark Assessment and Management Plan Evaluation for Icelandic Had dock and Saithe WKICEMSE /19258094/

¹⁵ https://www.government.is/topics/business-and-industry/fisheries-in-iceland/fisheries-management/

^{16 &}lt;a href="https://ices-">https://ices-

library.figshare.com/articles/report/Iceland request to evaluate the current management plan for saithe in Icelandic waters input data and stock assessment/18634064

^{17 &}lt;a href="https://www.hafogvatn.is/static/extras/images/03-saithe1325967.pdf">https://www.hafogvatn.is/static/extras/images/03-saithe1325967.pdf

^{18 &}lt;a href="https://www.althingi.is/lagas/nuna/2006116.html">https://www.althingi.is/lagas/nuna/2006116.html



exploitation of vulnerable but valuable species. An overview of the system is provided in Agnarson et al, 2016¹⁹. A recent study of the transfer system in Iceland (Oostdijk & al, 2020)²⁰ describes the performance of this system in detail and concludes that 'The trend toward individual quota and discard bans presents a challenge for mixed fisheries: how to avoid widespread under-utilization of quota due to choking effects of individual species for which quota is exhausted. Iceland's demersal fishery has met this challenge using the most elaborate set of balancing mechanisms in the world......The absence of persistent overfishing of individual stocks is attributed to limits that have been tightened over time and are very strict for the primary target species. These results highlight the potential for balancing mechanisms to facilitate sustainable exploitation of distinct interconnected resources and the importance of adapting implementation to local circumstances.'

Control of landings

All fish that is caught (with very few exceptions) has to be landed and the landings have to take place in authorized ports and weighed by authorized weighers²¹. These landings are reported to the Directorate and are the primary source of catch data. All landings have to be accounted against a quota. If the vessel does not have a quota for a landing, it has to buy one, and there is an efficient market for buying and selling quotas. To reduce the incentive for high-grading, undersized fish that is caught has to be sold but only part of the catch is subtracted from the quota and the fisher gets a strongly reduced price. The surplus goes to a fund to promote scientific work of the MFRI.

General fishing permits are of two types, a general fishing permit with a catch quota and a general fishing permit with a hook-and-line catch quota. In addition, parts of the total TAC is set aside for special purposes (for example Strandveidar²², Bygdakvoti²³), mostly to support local communities and small scale fisheries.

Logbooks are compulsory, and recently, only electronic logbooks (or mobile phone apps) are accepted²⁴. The fishing year in Iceland runs from 1st September - 31st August.

Protective measures

These include area closures (temporary and permanent) and gear restrictions. and discard ban.

There is an extensive system of area closures that are to a large extent, but not exclusively, designed to avoid exploitation of cod at the spawning grounds in the spawning season and to avoid catching juvenile fish. Closures can be permanent or temporary. Permanent closures are according to regulations by the Ministry and can be valid for parts of the year or the whole year. They are intended to protect spawning grounds, nursery areas, vulnerable habitats etc. and most of them have been in place for many years (Figure 1). The latest revision was in 2019²⁵. The Directorate has recently launched a map solution (Hafsjá) to inform about all closures (permanent and short term) as well as other information (Figure 1)²⁶.

Form 9h Issue 2 June 2021 Page 19 of 127

¹⁹ https://www.sciencedirect.com/science/article/pii/S0308597X16302238

^{20 &}lt;u>www.pnas.org/cgi/doi/10.1073/pnas.2008001117</u>

^{21 &}lt;a href="https://island.is/reglugerdir/nr/0745-2016">https://island.is/reglugerdir/nr/0745-2016

²² https://island.is/reglugerdir/nr/0460-2022

²³ https://island.is/byggdakvoti

^{24 &}lt;a href="https://island.is/afladagbok">https://island.is/afladagbok

^{25 &}lt;a href="https://www.reglugerd.is/reglugerdir/eftir-raduneytum/atvinnuvega--og-nyskopunarraduneyti/nr/21660">https://www.reglugerd.is/reglugerdir/eftir-raduneytum/atvinnuvega--og-nyskopunarraduneyti/nr/21660 and

https://www.reglugerd.is/reglugerdir/eftir-raduneytum/atvinnuvega--og-nyskopunarraduneyti/nr/21661

^{26 &}lt;a href="http://atlas.lmi.is/mapview/?application=haf">http://atlas.lmi.is/mapview/?application=haf



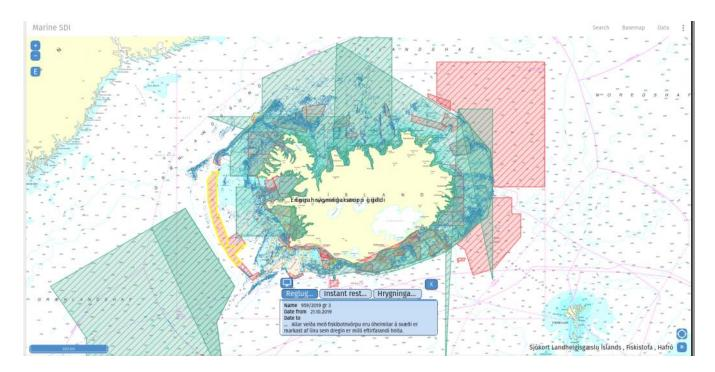


Figure 1. Screenshot of an example of the map in Hafsjá. The colored fields are various closures. One (with yellow outline in the West) has been marked, and the label at the bottom gives details of that regulation. The small dots are location of catches (all gears in this example).

Temporary closures are as a rule triggered by reports from the Coast Guard, Directorate or others of too much undersized fish. Recently in 2020, the Directorate has taken over the administration of these closures from the MFRI. Such closures are introduced on short notice (hours) and are valid for 3 weeks. They are published on the website of the Directorate, and shown in the Hafsjá map. Due to Covid 19 restrictions and altered criteria for undersized fish, there were no short term closures last year.

There are mesh size regulations in place to protect juveniles; the standard mesh size in trawl is 135 mm²⁷. If undersized fish are caught, they have to be landed. Special rules apply for payment to encourage landing, but discourage catching of undersized fish.

Discards are prohibited in Iceland.²⁸ Discards are not included in the assessment and are considered to be small. although new ways of inspections at sea (drones) suggest that there may be more discards that previously assumed. To some extent discards are monitored, mostly for cod and haddock. Discards of saithe have not been monitored, but as the catches of saithe are well below the TAC, there is no strong incentive for discarding it.

International relations

Form 9h Issue 2 June 2021 Page 20 of 127

^{27 &}lt;u>https://www.reglugerd.is/reglugerdir/eftir-raduneytum/atvinnuvega--og-nyskopunarraduneyti/nr/4032</u> Mesh size regulations:

https://www.althingi.is/lagas/nuna/1996057.html



Policies incorporate a number of International Agreements and declarations ²⁹, including UN Convention of the Law of the Sea, Agenda 21 of the Rio Declaration, FAO Code of Conduct for Responsible Fisheries and the International Plan of Action to prevent, deter and eliminate Illegal, Unregulated and Unreported Fishing. Iceland has broad international scientific cooperation through organisations such as the Northeast Atlantic Fisheries Commission (NEAFC)³⁰, the Northwest Atlantic Fisheries Organization (NAFO)³¹, and the North Atlantic Marine Mammal Commission (NAMMCO)³². Icelandic scientists have been involved in many international projects arranged by these organizations and in co-operative projects with research institutes and universities.

7.2 Stock status update

Stock identity

Saithe in Icelandic waters is regarded as a local stock and managed exclusively by Iceland. Saithe is partly demersal and partly pelagic, and is known to be more migratory than typical demersal stocks. Tagging studies has indicated some exchange between saithe stocks, in particular immigration of occasional year classes of North-East Arctic saithe. The biggest immigration episode (age 7 in 1991) is included in the stock assessment.

Assessment data. The observations that go into the assessment is catches in numbers at age and an age-disaggregated index from the bottom trawl survey in the spring.

Catch data. In Iceland, the fishery for saithe is nowadays almost exclusively conducted with bottom trawl (>90% of total catches). Saithe is mostly caught in the South and West. The fishing areas for saithe (Figure below) have changed towards a larger contribution from the North-West, which are dominating areas for cod fishery. This may to some extent reflect the change from gillnet to longline, and is not necessarily caused by altered distribution of the fish.

Form 9h Issue 2 June 2021 Page 21 of 127

^{29 &}lt;a href="https://www.government.is/topics/business-and-industry/fisheries-in-iceland/international-policy/">https://www.government.is/topics/business-and-industry/fisheries-in-iceland/international-policy/

^{30 &}lt;a href="http://www.neafc.org/">http://www.neafc.org/

^{31 &}lt;a href="http://www.nafo.int/">http://www.nafo.int/

^{32 &}lt;a href="http://www.nammco.no/">http://www.nammco.no/



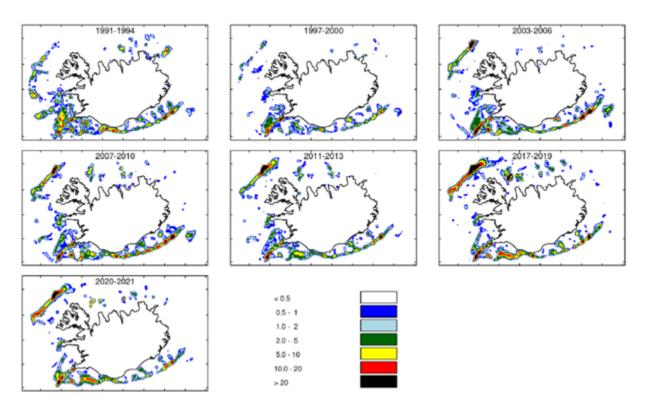


Figure 2. Spatial distribution of saithe catch as tonnes per square nautical mile per year

Saithe is nowadays caught almost only with trawl, and since the late 1990ies, almost exclusively by Icelandic vessels. Previously, the gillnet fleet was more important, but as these vessels changed to long-lines they did not catch saithe anymore. The reduction in the gillnet fleet was driven by cod and haddock fisheries, where it became economically better to operate long-liners that supply fish evenly throughout the year. The effect is that the demersal fleet as a whole has become less directed towards saithe.

Previously, gill nets were important as well but now only catches a very small amount (around 2-3%). Many gillnetters have been converted to long-liners, and they do not get saithe. Other gears such as handline, Danish seine and nephrops trawl, collectively contribute to around 6% total catches on average.

Some trawlers land the fish fresh, while others freeze it on board. For saithe, the recent trend is that more vessels land it fresh, but over the years, this has varied.

The sampling of catches³³ is fully computerised and directly linked to the daily landings statistics available from the Directorate of Fisheries. The sampling design is based on getting a certain number of samples per tonnes landed stratified by area landed, gear and time. For each fleet/gear and each landing stratum there is a specific target of amount landed; once the cumulative daily landings value pass the target value an automatic request is made to the sampling team for a sample to be taken. For the trawl fisheries, this seems to work well.

Form 9h Issue 2 June 2021 Page 22 of 127

^{33 &}lt;a href="https://ices-library.figshare.com/articles/report/Stock">https://ices-library.figshare.com/articles/report/Stock Annex Saithe Pollachius virens in Division 5 a Iceland grounds /18623102



The samples used to derive catch in numbers are both taken by observers at sea and from shore samples. The trawlers that freeze the catch account for majority of sea samples while all shore samples are from fresh fish trawlers. The number of age samples was well over 100 per year until 2016 but has decreased towards 50 per year after that. Since 2013 the number of aged fishes per sample has been 25 and the number of fish aged annually has reduced to 1500–2000. Sampling effort was low in 2020, mostly due to Covid (41 samples, 1012 fish aged), but is now back to the recent normal. Figure 3 gives an overview of the sampling of saithe

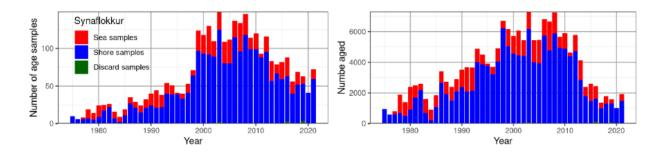


Figure 3. Number of saithe samples and number of saithe aged at sea and at landing.

All Icelandic catches of saithe (as well as all other commercial fish) has to be landed in authorized ports and weighed by authorized weighers.³⁴ Almost all saithe is landed gutted and the weights are rescaled to un-gutted by dividing by 0.84. The exact value of the scaling factor may be lower, but as this is only a scaling, it is not critical. These landings are reported to the Directorate and are the primary source of catch data.

Discards are prohibited in Iceland. and are generally assumed to be minor, although direct measurements of discards is problematic and incomplete. Discards are not included in the assessment.

Survey data. There is a spring groundfish survey and an autumn groundfish survey, both covering the whole Icelandic EEZ. (Figure 4) These surveys are more extensive than most surveys that are used around the world for routine assessments (530 stations in the spring survey, 380 stations in the autumn survey). There are only minor changes from year to year in the coverage. An extensive survey protocol is available³⁵.

Form 9h Issue 2 June 2021 Page 23 of 127

³⁴ https://island.is/reglugerdir/nr/0745-2016

³⁵ https://www.hafogvatn.is/static/research/files/fjolrit-156.pdf



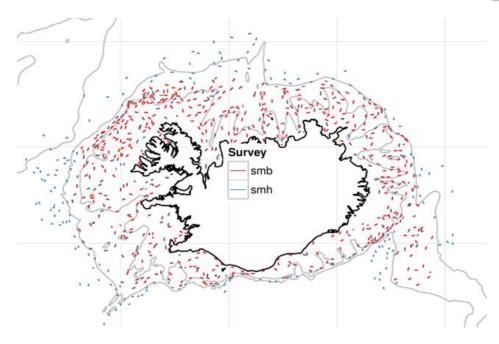


Figure 4. Stations in the Spring groundfish survey (and Autumn groundfish survey (blue).

The surveys are used for assessments of most demersal stocks in Iceland. For saithe, only the spring survey is used, as that covers the distribution of saithe better and has a larger number of stations.

Saithe is among the most difficult demersal fishes to get reliable information from by bottom trawl surveys. In the spring survey, which has 500–600 stations, a large proportion of the saithe is caught in relatively few hauls and there seems to be considerable inter-annual variability in the number of these hauls.

Assessment method

The saithe is assessed with a forward-running separable statistical catch at age model, allowing changes in selectivity to occur in specified years. It has been used since a benchmark in 2010. It is fitted to commercial catch at age data and a survey index from the Icelandic bottom trawl survey in the spring. The code has been extended over the years and is now labelled 'Muppet'³⁶(Multi Use Pre Programmed Ecosystem Toolbox), but the method is largely unchanged. A description of the method, as used for saithe, as well as a full description of the preparation of the data used for tuning and as input is provided in the stock annex for saithe³⁷. The model is set up so that both stock assessment and predictions are done at the same time. Every year, a number of other models have been run for comparison and even though the adopted assessment is based on the survey in March, the signal seen in the other surveys is also investigated.

The assessment was benchmarked again in 2019 38, but no changes were made to the method. There has been a

Form 9h Issue 2 June 2021 Page 24 of 127

^{36 &}lt;a href="https://github.com/Hafro/Muppet HCR/">https://github.com/Hafro/Muppet HCR/

^{37 &}lt;a href="https://ices-

library.figshare.com/articles/report/Stock Annex Saithe Pollachius virens in Division 5 a Iceland grounds /18623102

^{38 &}lt;u>https://ices-</u>

library.figshare.com/articles/report/Workshop on the Benchmark Assessment and Management Plan Evaluation for Icelandic Had dock and Saithe WKICEMSE /19258094/



management plan in effect for saithe since 2013. It was revisited and revised in 2019, together with the benchmark of the assessment. The revision in 2019 led only to a minor change (trigger biomass was reduced from 65 to 61 kt).

Assessment performance

The data outlined above are in principle considered relevant and sufficient for assessing the stock using the *Muppet' software for saithe, although, as saithe typically is difficult to measure in surveys, there is relatively high variances and poor internal consistency (Figure 5). There is some clusters in the catch residuals (Figure) and more so in the survey residuals (Figures 6 and 7). The changes in fishing practices over the last decade may also contribute to the uncertainty, as it leads to changes in the selection at age in the fishery. There is also some retrospective deviations (Figure 8), although the main features (recent stock increase to far above the reference points), low harvest rate, recruitment peak in 2015 and low recruitment in 2018) are consistent.

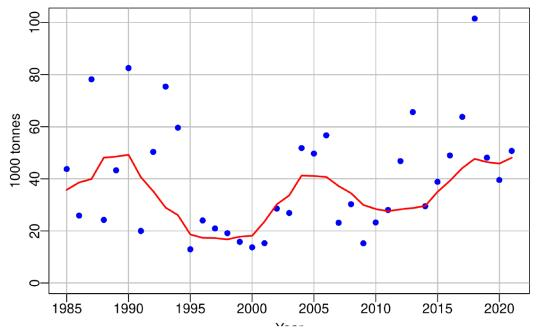


Figure 5. Observed aggregated age-based survey indices (points) and modelled indices (line) - spring survey.

Form 9h Issue 2 June 2021 Page 25 of 127



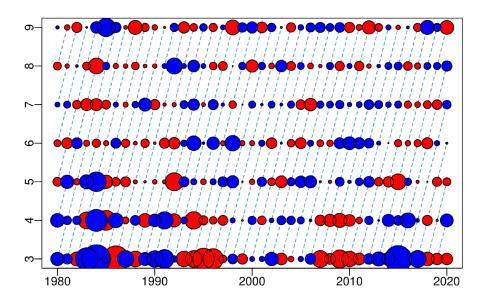


Figure 6. Catch residuals from the model of the catch at age. Blue: measured values above the model fit, Red: measured values below the model fit.

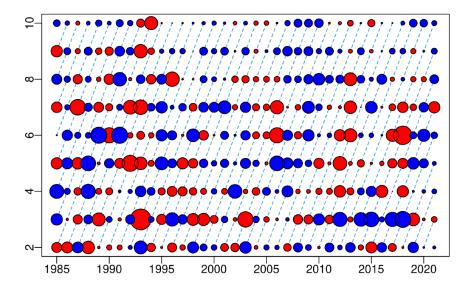


Figure 7. Survey residuals from the model fit to the abundance indices in the spring survey by year and age (blue – measured values above the model fit, red – measured values below the model fit.

Form 9h Issue 2 June 2021 Page 26 of 127



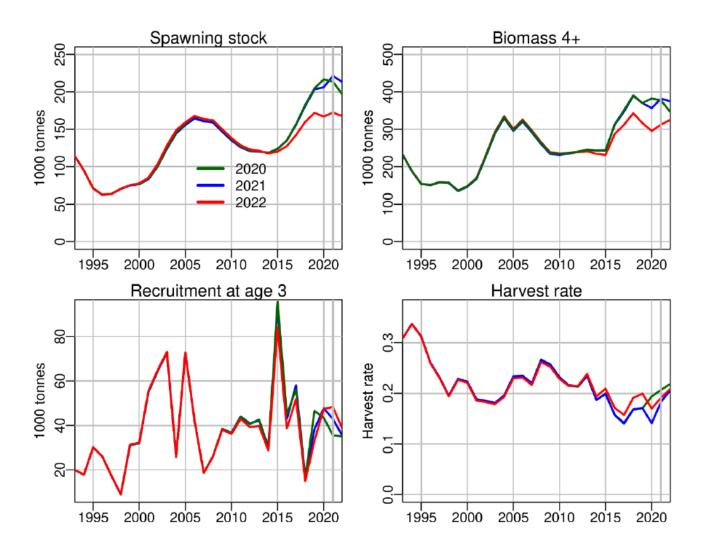


Figure 8. Current assessment (red line) compared with previous estimates (2020-2021).

Examinations of a wider range of data with a variety of models led the MFRI to conclude in 2022³⁹ that the reduction in CPUE, TAC not caught and gillnet survey showing decrease led to the perceptions that TAC s are too high and that overestimates of biomass is likely. As saithe is less attractive than some other species, that may lead to some paradoxical effects like increased catch of some other species through the transfer system, covering the excess catches with quotas of saithe.

The outcome of this year's assessment is shown in Figure 9. There were some years with very strong recruitment in the middle of the decade which is now followed by a strong increase in the spawning biomass to far above the reference points. The harvest rate has been lower than intended because the catch is well below the quota. On the other hand, the retrospective error has led to underestimate of the harvest rate. At present, these two errors

Form 9h Issue 2 June 2021 Page 27 of 127

^{39 &}lt;a href="https://www.hafogvatn.is/static/extras/images/03-saithe-tr1325969.pdf">https://www.hafogvatn.is/static/extras/images/03-saithe-tr1325969.pdf



apparently outweigh each other. There is no reason to trust that that will be the case in the future.

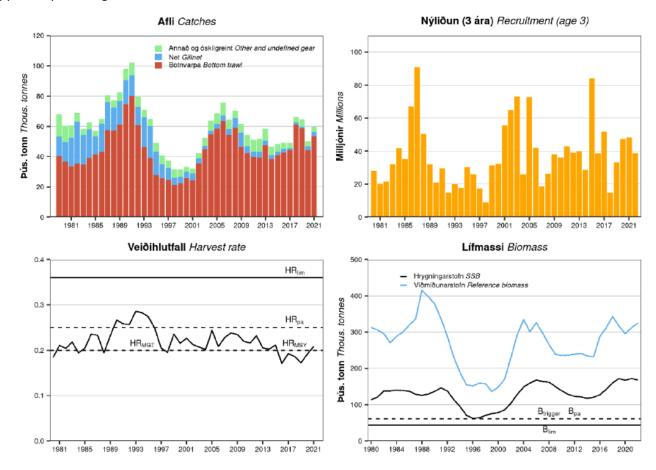


Figure 9. Main results of the 2022 assessment⁴⁰.

Reference points and harvest rule

Revised reference points were defined at the benchmark/management plan evaluation in 2019⁴¹. They were approved by ICES and adopted by Icelandic authorities. Compatible reference points are incorporated in the management plan. The current values are tabulated in Table 5, taken from the MFRI advice⁴².

Form 9h Issue 2 June 2021 Page 28 of 127

⁴⁰ https://www.hafogvatn.is/static/extras/images/03-saithe1325968.pdf

^{41 &}lt;u>https://ices-</u>

library.figshare.com/articles/report/Workshop on the Benchmark Assessment and Management Plan Evaluation for Icelandic Had dock and Saithe WKICEMSE /19258094 /

^{42 &}lt;a href="https://www.hafogvatn.is/static/extras/images/03-saithe1259383.pdf">https://www.hafogvatn.is/static/extras/images/03-saithe1259383.pdf



Table 5. Reference points for Icelandic saithe.

Nálgun	Viðmiðunarmörk	Gildi	Grundvöllur
Framework	Reference point	Value	Basis
Aflaregla	MGT B _{trigger}	61 000 t	Aflaregla
Management plan			Management plan
	HR _{MGT}	0.2	Aflaregla
			Management plan
Hámarksafrakstur	HR _{MSY}	0.2	Slembireikningar
MSY approach			Stochastic simulations
	MSY B _{trigger}	61 000 t	Hrygningarstofn sem er náð í 95 % tilfella í slembireikningum
			með veiðihlutfall = HR _{MSY} , B _{trigger} = 0 og enga sveiflujöfnun.
			Spawning stock reached in 95% of cases in stochastic simulations
			with harvest rate = HR_{msy} , $B_{trigger}$ = 0 and no catch stabilizer.
Varúðarnálgun	B _{lim}	44 000 t	B _{pa} /1.4
Precautionary	B _{pa}	61 000 t	B _{loss} er notað sem B _{pa} þar sem veiðidánartala hefur aldrei verið
approach			há, né hefur hrygningarstofn minnkað mikið og ekkert samband
			er á milli nýliðunar og hrygningarstofns
			B_{loss} is used as B_{pa} as fishing pressure has never been high for this stock, the spawning stock not depleted significantly, and no
			relationship is seen between spawning stock and recruitment
	HRim	0.36	Veiðihlutfall sem leiðir til þess að hrygningarstofn er yfir B _{lim} með
	TITALIM	0.30	50 % líkum
			Equilibrium HR which will maintain the stock above B _{lim} with a
			50% probability
	HR _{pa}	0.25	Slembireikningar, það veiðihlutfall sem leiðir til þess að
			hrygningarstofn sé stærri en B _{lim} með 95 % líkum með B _{trigger} =
			MSY B _{trigger} og enga sveiflujöfnun.
			Stochastic HCR evaluation, SSB 95% of the time over B _{lim} with
			B _{trigger} = MSY B _{trigger} and no catch stabilizer.

The lowest estimate of SSB in the time series (Bloss) was 61000 tonnes (in 1996 as estimated in the benchmark assessment in 2019) was used as a starting point for defining reference points. It's value was close to the value obtained in 2013 and not changed. However, the usage now was changed from Blim to Bpa. This was done following ICES guidelines for stocks that are lightly exploited with no indication of recruitment failure. Blim was then set by dividing Bpa with the standard factor for the ratio between Blim and Bpa: Blim = 61000/1.4 = 44000 tonnes.

Mortality reference points were defined in terms of harvest rate (HR) since the management plan uses harvest rate rather than fishing mortality. The harvest rate for saithe is defined as Biomass of fish 4 years and older, calculated using the catch weights. MSY reference points were calculated by stochastic simulations and resulted in HRMSY = 0.20, which represents the HR leading to maximum yield on average. The precautionary harvest rate reference points were derived from the biomass reference points: HRIim = 0.36 as the exploitation that leads to Blim with 50% probability. Since 2021, the precautionary HRpa = 0.25 is set at the value that makes the 5-percentile of the long term distribution of SSB equal to Blim, when applying it as a fixed HR, but reduced at SSB below Btrigger. These values have changed slightly since the evaluation in 2019, and are now in line with current ICES standards.

Btrigger is equal to Bpa. The justification for that is not well documented. According to MFRI (table above), this is the SSB representing the 5th percentile of SSB when fishing at HRMSY (without trigger). According to ICES, the outcome of that calculation was slightly lower than Bpa. Then, according to ICES standards, Bpa is used for MSY

Form 9h Issue 2 June 2021 Page 29 of 127



Btrigger. These inconsistencies in definitions and pa-values have no effect on practical management, which is directed by the harvest rule.

Harvest rule

The management plan prescribes an exploitation with a target harvest rate of 0.20 (TAC/Reference biomass), where the reference biomass is the biomass of fish 4 years and older at the assessment step, a filter rule setting the final TAC midway between the B*Target HR and the previous TAC, and a safety mechanism which reduces the target HR when SSB < Btrigger =61000 t.

The rule, as applied by ICES, is as follows:⁴³

Table 6. Harvest rule for Saithe, as reported by ICES.

Advice basis	Management plan (MII, 2019).
Management plan	The Icelandic Ministry of Food Agriculture and Fisheries has a management plan for Icelandic saithe (MII, 2019). The plan aims at providing long-term maximum sustainable yield and has been evaluated by ICES (ICES, 2019a) to be precautionary. According to the management plan, the TAC for the fishing year Y/Y+1 (1 September of year Y to 31 August of year Y+1) is calculated as follows: $ If SSB_Y \geq MGT B_{trigger} \colon \\ TAC_{Y/Y+1} = 0.5 \times 0.2 B_{4+,Y} + 0.5 \times TAC_{Y-1/Y} $ If $SSB_Y < MGT B_{trigger} \colon \\ TAC_{Y/Y+1} = \frac{SSB_Y}{MGT B_{trigger}} \bigg\{ \bigg(1 - 0.5 \frac{SSB_Y}{MGT B_{trigger}} \bigg) 0.2 B_{4+,Y} + 0.5 TAC_{Y-1/Y} \bigg\} $ where $B_{4+,Y}$ is the biomass of saithe aged 4 and older in year Y, 0.2 equates to the HR _{mgt} , and MGT $B_{trigger} = 61 000 tonnes$.
	Realized harvest rates can range from 0.14 to 0.29.

This rule has a catch stabilizer as the TAC is set midway between the harvest rate times the biomass and the TAC in the previous year. The stabilizer is still used when SSB is below the trigger value, but with gradually less impact of the previous TAC towards lower SSB.

The harvest rule, which was introduced in 2013 was re-evaluated in 2019⁴⁴. The only change was that the MGT Btrigger was lowered from 65 000 tonnes to 61 000. It was tested by simulations to ensure a low (<5%) probability that it would lead SSB below B_{lim} . The testing tool was the same software as used for the assessment, used as a forward projecting bootstrap procedure, without assessment feedback but taking into account uncertainty in process, in particular recruitment and assessment uncertainties, both including autocorrelations. No implementation error was assumed.

library.figshare.com/articles/report/Saithe Pollachius virens in Division 5 a Iceland grounds /19453652?backTo=/collections/ICES A dvice 2022/5796935

library.figshare.com/articles/report/Workshop on the Benchmark Assessment and Management Plan Evaluation for Icelandic Had dock and Saithe WKICEMSE /19258094/

Form 9h Issue 2 June 2021 Page 30 of 127

⁴³https://ices-

⁴⁴https://ices-



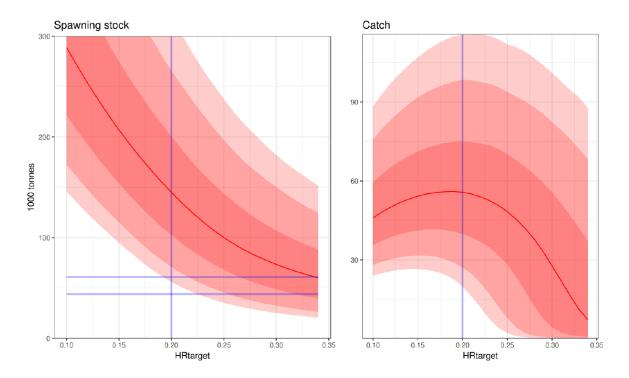


Figure 10. Equilibrium catch curve (right panel) and corresponding SSB (left panel) as a function of harvest rate (HR). In both panels, the solid red curves indicate the median of the distribution and the ribbons 5, 10, 25, 75, 90 and 95 percentiles. The vertical line is HRMGT (0.2) and the horizontal lines Bpa and Blim.

According to these simulations, the harvest rate leading to maximum long-term yield (H_{MSY}) is 0.19. With the harvest rate of 0.20, which has been the rule since 2013, the Bpa is near the 5 – percentile in the distribution of SSB, while the Blim is even less likely (Figure 10). As an additional safety precaution, the rule is to reduce the harvest rate if SSB goes below the trigger value which is equal to the Bpa.

This risk evaluation assumes that the TAC is set according to the target harvest rate. If the subsequent estimate of realized harvest rate exceeds that, the obvious recipe would be to apply the rule next year.

A long-term target for the stock biomass is not defined explicitly, as the harvest strategy is defined in terms of mortality. The expected long-term yield by following the rule was tested by the simulations and found to be near the maximum obtainable. The existing rules, together with strong mechanisms for implementation and enforcement, are regarded as sufficient to protect against overfishing. In addition there are supportive measures (area closures, gear restrictions, discard ban, strict landings control and control at sea) that contribute to keeping exploitation under control.

At present, the saithe biomass is well above the limit and trigger values and the harvest rate below the target.

Research results are made public in a timely and readily understood fashion

The assessment is normally done by the ICES North-Western Working Group (NWWG). Then ICES provide advice based on the results from NWWG. Once released, the advice and the NWWG report are available at the ICES website. MFRI provides its own assessment and advice, which for practical purposes normally does not deviate from that of ICES. MFRI provides an overview of the state and the advice for all major Icelandic stocks on its

Form 9h Issue 2 June 2021 Page 31 of 127



website⁴⁵. The final advice to Icelandic authorities is provided by MFRI. The MFRI advice follows the advice from ICES.

7.3 Landings update

The information in this section is taken from the Icelandic assessment report⁴⁶. The yearly catches have fluctuated over the decades, but have been relatively stable near 50 000 tonnes in the last 8-10 years (Figure 11).

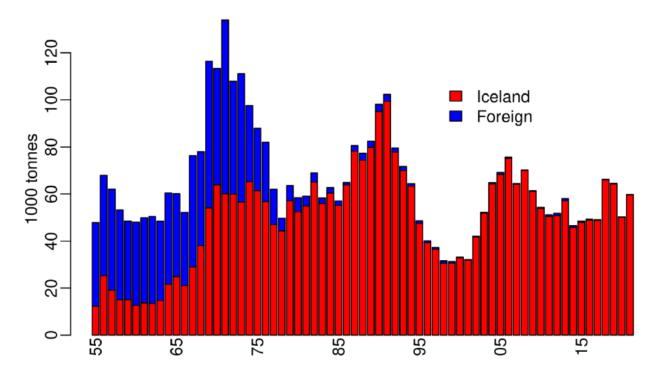


Figure 11. History of catches of saithe.

The quota has increased in the last 5 years as the stock biomass has increased. This Increase in quota has not led to increased catches. In the last 3 fishing years, the catches have been well below the quota (Figure 12). Accordingly, an increasing fraction of the quota is not utilized. Some is used to cover landings of other species (Figure 13), some is just unused.

Form 9h Issue 2 June 2021 Page 32 of 127

^{45 &}lt;a href="https://www.hafogvatn.is/is/veidiradgjof">https://www.hafogvatn.is/is/veidiradgjof

https://www.hafogvatn.is/static/extras/images/03-saithe_tr_isl1325970.pdf



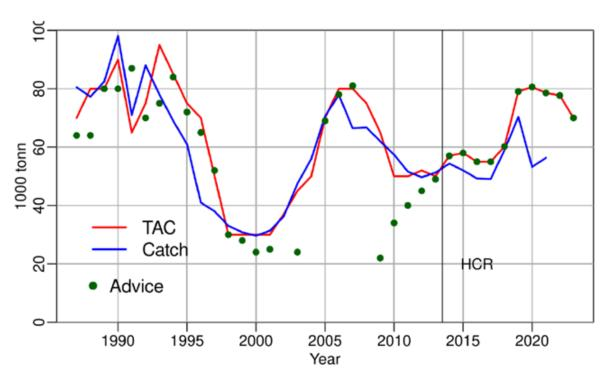


Figure 12. Historical advice, TAC and landings.

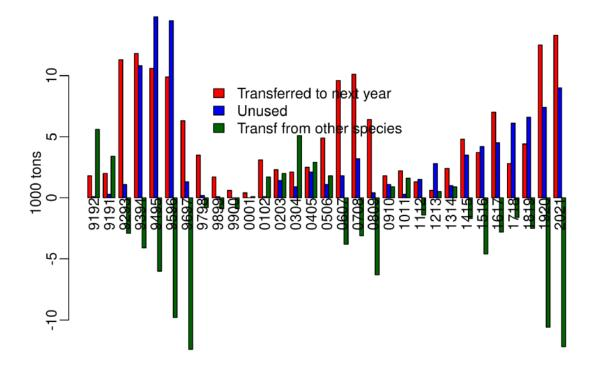


Figure 13. Quota balance for saithe. Transfer from other species means that parts of the saith quota is used to cover catches of other species.

Form 9h Issue 2 June 2021 Page 33 of 127



7.4 Enforcement and Compliance update

The Icelandic Directorate of Fisheries is an independent administrative body responsible to the Fisheries Minister, responsible for the day to day implementation of the Act on Fisheries Management and related legislation, for day-to-day management of fisheries and for supervising the enforcement of fisheries management rules. More specifically, the Directorate of Fisheries works in accordance with the following Acts, the Directorate of Fisheries Act (no. 36/1992)⁴⁷, the Fisheries Management Act (no. 116/2006)⁴⁸, the Act on Fishing in Iceland's Exclusive Economic Zone (no. 79/1997), the Act concerning the Treatment of Commercial Marine Fish Stocks (no. 57/1996) and the Act on a Special Fee for Illegal Marine Catch (no. 37/1992). Accordingly, it issues fishing permits to vessels and allocates catch quotas, imposes penalties for illegal catches, supervises the transfer of quotas and quota shares between fishing vessels, monitors vessels using the VMS system e-logbooks, controls the reporting of data on the landings of individual vessels and monitors the weighing of catches⁴⁹. It also provides supervision on board fishing vessels and in ports of landing (i.e. shore based monitoring), which involves inspecting the composition of catches, fishing equipment and handling methods. It works closely with the Icelandic Coast Guard, which carries out fisheries inspection at sea, monitors the EEZ and receives required notifications from vessels, Port Authorities and the MFRI. A full list of regulations which was harmonised and streamlined starting in 2019 is available on https://www.stjornarradid.is/efst-a-baugi/frettir/stok-frett/2021/09/23/Stjorn-fiskveida-2021-2022-Log-ogreglugerdir/.

The Fisheries Management Act sets out penalties for the violation of its provisions, or rules adopted by virtue of it, which are provided in detail in the Act Concerning the Treatment of Commercial Marine Fish Stocks (Act No. 57 1996⁵⁰). Provisions of the Act on a Special Fee for Illegal Marine Catch⁵¹ are also applied as appropriate. Penalties range from the issue of reprimands by the Directorate of Fisheries and the suspension of commercial fishing permits to fines and, in cases of serious or repeated deliberate violation, imprisonment for up to six years (Article 24 and 25 of Act No. 116/2006).

Control of discarding of fish is provided for by the Treatment of Commercial Marine Stocks Act No. 57 1996, which prohibits discarding and fishing without sufficient quota. The Act requires the Directorate of Fisheries to monitor and publish information on catches of the fleet (Articles 2-3). Furthermore, the Act stipulates that all fish caught within the Icelandic EEZ, or during trips where a proportion of fishing activities take place in the EEZ, must be landed in an officially recognised port. Fiskistofa also performs check at sea to check for differences in catches of certain vessels when the Fiskistofa inspector in on beard and when not, to detect discards. Some findings have been published in 2019⁵² and 2020⁵³.

Within two hours of landing catches are officially separated, weighed and recorded by accredited weighing stations and reported against the appropriate quota allocation following provisions outlined in the Act No 57,

Form 9h Issue 2 June 2021 Page 34 of 127

⁴⁷ https://www.althingi.is/lagas/149a/1992036.html

⁴⁸ https://www.ecolex.org/details/legislation/fisheries-management-act-1990-lex-faoc003455/

⁴⁹ http://www.fiskistofa.is/english/about-the-directorate/

⁵⁰ https://www.althingi.is/lagas/149a/1996057.html

⁵¹ https://www.althingi.is/lagas/149a/1992037.html

⁵² http://www.fiskistofa.is/umfiskistofu/frettir/aflasamsetning-a-botnvorpu-og-dragnotarveidum

⁵³ http://www.fiskistofa.is/umfiskistofu/frettir/aflasamsetning-i-thorskanetum-og-botnvorpu



1996 concerning the Treatment of Commercial Stocks, and Regulation No. 745/2016 on Weighing and Recording of Marine Resources⁵⁴.

The weight registration document for each vessel is transmitted to the Fisheries Directorate who record it on their Catch Registration System (the Fisheries Directorate and Landing Ports database GAFL). The Directorate also receives the e-logbook information. Starting from September 2020 smaller Icelandic vessels are required to log their catches in an App (essentially an e-logbook) which contains information on catch and bycatch, including that of marine mammals and seabirds. This follows regulation 298/2020⁵⁵. The App also called Afladagbókina or catch diary^{56 57} automatically records the location of the boat during fishing and the captains then records the catch, its condition and by-catch, in a very simple way. The app replaces paper logbooks in the small boat sector, with an electronic catch recording system. More information on this topic has been provided as part of minor Non Conformance #1 progress update (Section 8 of this report).

Weighing is undertaken on official port scales certified by the Fisheries Directorate and operated by individuals authorised by the Directorate. In circumstances where there are significant difficulties in using a port scale, private weighing scales can be used provided the company involved has been approved by the port authority, the scales and operators using them are certified and Fisheries Directorate inspectors have unimpeded access to the facilities. This is known as a 'Home-weighing license'. Fish markets can also be authorised to weigh catches by the Directorate.

Processed at sea catch are registered as processed weights using an officially approved yield. This is monitored and verified by the Directorate staff. Weights at landing are checked at the processing base by Directorate staff. Processed weights are converted to live weight equivalents for deduction from each vessel's quota and management purposes by staff at the Directorate. Adjustments can be made by the Directorate to correct for errors – the system is transparent in so far that anyone can enter a vessel registration number on the Directorates website and obtain the catch, species, quota, remaining quota, quota rents for any vessel. The Directorate notes on the website that the information may be corrected by staff at later time post original posting of the information.

A December 2018 report from the Icelandic National Audit Office (NAO)⁵⁸ on certain aspects of the Icelandic enforcement system highlighted that more quantitative data are needed to substantiate the conclusions that discards are low and that there are few irregularities in connection with re-weighing of catches after de-icing. Although available evidence (e.g. data from scientific cruises held up against information reported by the vessels) still indicates that discards are low and re-weighing irregularities not significant, the Directorate of Fisheries has recently placed new staff to control re-weighing at processing plants at risk and has started to publish information on its website showing catch composition reported by fishing vessels on trips with and without an inspector on board, with a view to roll this out more widely to several fishing fleets in Iceland. During the 2022 audit, Fiskistofa confirmed that they worked on this issue by increasing surveillance. Two incidents were registered in 2022. The results of this surveillance are published online to show the violations and deter other potential violators⁵⁹.

Form 9h Issue 2 June 2021 Page 35 of 127

⁵⁴ https://www.stjornartidindi.is/Advert.aspx?RecordID=884be309-64a5-4367-9e4d-f5e7216b6f40

⁵⁵ https://www.reglugerd.is/reglugerdir/eftir-raduneytum/atvinnuvega--og-nyskopunarraduneyti/nr/21887

⁵⁶ http://www.fiskistofa.is/umfiskistofu/frettir/afladagbokin-smaforrit-fyrir-rafraena-skraningu-afla

⁵⁷ https://www.mbl.is/200milur/frettir/2020/08/31/oll aflaskraning rafraen fra og med morgundeginum/

⁵⁸ https://rikisendurskodun.is/wp-content/uploads/2019/01/Eftirlit-Fiskistofu-Stjornsysluuttekt.pdf

⁵⁹ https://island.is/s/fiskistofa/frett/birting-ishlutfalls-vid-endurvigtun-undir-eftirliti



As a result of this process new Regulation has been put in place which essentially places additional Fiskistofa surveillance at the operators cost, for those that do not comply. This is Regulation 990/2020⁶⁰ on (7th) amendment to Regulation no. 745/2016, on weighing and registration of marine catch. Paragraph 3 Article 8 of the Regulation now reads as follows:

The weigher may deduct 12% when cooling with ice cream or 7% when cooling with an ice concentrate of unprocessed catch which is weighed on a weighbridge finished for export, directly into a transport vessel. The master shall ensure that refrigerant information is received at the port of landing before the catch is weighed and recorded. If the Directorate of Fisheries' inspection reveals a significant deviation from the ice ratio in the vessel's catch, the vessel's catch shall be weighed in accordance with Article 11 for the next 8 weeks. If there are repeated significant deviations from the reported ice ratio in the vessel's catch, the vessel's catch shall be weighed in accordance with Article 11 the next 16 weeks.

Also, in 2019, the Directorate of Fisheries began implementing ISO-31000 the standard intended for effective guidance on risk management for institutions and companies. This is being implemented in an effort to strengthening confidence in the Agency's oversight, and increase efficiency and transparency in the operations of the Directorate of Fisheries ⁶¹.

Acts/Laws and Regulations may be accessed by searching by Act/Law/Regulation No./Year (e.g. 116/2006) at http://www.althingi.is/lagasafn/ (for Acts/Laws) or https://www.reglugerd.is/ (for Regulations). In addition to their being easily accessible and searchable online laws and regulations are also effectively disseminated through an online law gazette which provides the most up to date versions of the legislation (i.e. incorporates latest amendments)⁶².

The Fisheries Directorate website also prominently displays announcements relating to the management of the fishery including, for example, in relation to allocation of quota, opening and closure of fisheries, license revocations, reminders about legal requirements etc.⁶³

All scientific advice is available online⁶⁴. Harvest control rules are scrutinised on request by an independent scientific body (ICES) with reports being published online.

Up-to-date maps of fisheries closures are available on-line on the Fisheries Directorate website⁶⁵.

Temporary/sudden closures (generally 2 weeks triggered by high juvenile abundance on fishing grounds) are announced by the Coastguard on VHF radio on a specified wavelength and on the radio before the news and weather. They are also published on the MFRI website. The short-term closure monitoring (and issuing of) was transferred to Fiskistofa in the fall of 2020. Some regulation regarding the short-term closures was also changed in 2020, whereby the trigger size limit was increased for cod, which led to significant decrease in the number of closures. An updated table as provided by the management authorities (MFRI and Fiskistofa) is shown below.

Form 9h Issue 2 June 2021 Page 36 of 127

⁶⁰ https://www.reglugerd.is/reglugerdir/eftir-raduneytum/atvinnuvega--og-nyskopunarraduneyti/nr/22140

⁶¹ http://www.fiskistofa.is/media/arsskyrslur/Arsskyrsla Fiskistofu 2020.pdf

⁶² https://www.stjornarradid.is/efst-a-baugi/frettir/stok-frett/2021/09/23/Stjorn-fiskveida-2021-2022-Log-og-reglugerdir/

⁶³ http://www.fiskistofa.is/

⁶⁴ https://www.ices.dk/advice/Pages/Latest-Advice.aspx

⁶⁵ http://atlas.lmi.is/mapview/?application=haf



Table 7. Short term closures in Iceland for the years 2018-2022.

Year	Species	Number of closures	
2018	Cod	90	
2018	Saithe	4	
2018	Shrimp	2	
2018	Haddock	1	
2019	Cod	50	
2019	Haddock	1	
2020	Cod	9	
2020	Haddock	1	
2020	Greenland halibut	1	
2021	Sea cucumber	2	
2021	Cod	3	
2021	Haddock	1	
2022	Cod	2	
2022	Haddock	2	
2022	Sea cucumber (quota	1	
	finished)		

Directorate Inspections at Sea

Days spent by Fisheries Directorate inspectors at sea inspecting vessels is shown in the table below.

Table 8. Directorate inspector days on fishing vessels (Source: Fiskistofa, October 2022 on-site audit).

Season	Fishery type: Bottom Trawl	Fishery type: Longline	Fishery type: Gillnet	Other Gears (e.g. pelagic gears used to catch herring)?
2015/16 season days	553	Not Available	81 (60 days cod, 21 days lumpsucker)	Not Available
2016/17 season days	780	230	117 (60 days cod, 57 lumpsucker)	195
2017/2018 season days	570	202	154 (41-113)	156
2018/2019 season days	674	190	155 (59- 36- (Greenland halibut 60)	102
2019/2020 season days	468	92	85 (44-37-4)	127
2021 calendar year season days*	315 (1.3% of trips)	2 (0.0% of trips)	0 specifically for cod	59 trips on pelagic trawls (3.4% of trips)

^{*} This season was been heavily affected by Covid-19 restrictions and the Fiskistofa observers were limited by social distancing regulations in their capacity to board and inspect vessels.

Form 9h Issue 2 June 2021 Page 37 of 127



7.4.1 Enforcement by Fiskistofa

The Directorate of Fisheries monitors compliance with laws and regulations which apply to fishing, handling of commercial stocks and treatment catch. In many cases, the Directorate of Fisheries is intended to respond to violations of laws and regulations through the application of administrative sanctions. Sanctions are intended to have a protective effect to reduce or prevent further violations. The main resources available to the Directorate of Fisheries for violations are reprimands and revocation of a fishing license. Alleged violations can also be prosecuted by the police and in some cases it is the only available remedy to respond to violations. Then the Directorate of Fisheries can in individual cases, deprive individuals of a fishing license to enforce law enforcement and rules. The most recent violations detected by Fiskistofa are shown below.

Table 9. Fiskistofa suspected violations in 2020 and 2021. Source: Fiskistofa 2020⁶⁶ and 2021 Annual Report⁶⁷. Note, the information between 2020 and 2021 is not directly comparable, and offenses of a similar nature may have been combined into one case.

Suspected violation	2020 No.	2021 No.	
Veiðar án leyfis / Fishing without a permit	14	1	
Brottkast / offences	11	70	
Vigtun afla / weighing of catch	24	2	
þar af vigtun vigtarleyfishafa / of which the weighing by the weighing licensee	9	3	
Framhjálöndun / landing	6	1	
Afladagbók / logbook	40	01	
Vanskil afladagbókar / submitting logbook late	470	470	
Veiðar án aflaheimilda / Fishing with insufficient catch quotas	6	1	
Mál vegna umframafla / Cases due to excess catch * mostly daily allowance in coastal vessels	1321	1456	
Lax og silungsveiði / salmon and trout fishing	24	13	
Undirmálsfiskur / bottom fish fishing	4	11	
Röng tilgreining tegunda / Incorrect identification of species	3	3	
Grásleppuveiðar / Lumpsucker fishing	13	2	
Strandveiðar / coastal fishing	42	2	
Annað s.s. tilkynningarskylda, löggilding vigtarmanns, vigtun án löggilts vigtarmanns, ónákvæmni við áætlun afla og hindrun eftirlits. / Other s.s. notification obligation, certification of the weigher, weighing without a certified weigher, inaccuracy in the catch plan and obstruction of control.	14	16	

7.4.2 Enforcement by the Icelandic Coast Guard

At sea surveillance is primarily the remit of the Icelandic Coast Guard (ICG). The Icelandic Coast Guard monitors commercial fishing vessels in Iceland's EEZ on a continuous basis. There are requirements surrounding the reporting of vessel position (manually or using VMS systems) and the reporting of catch on entering or leaving Icelandic waters, among others.

Form 9h Issue 2 June 2021 Page 38 of 127

⁶⁶ https://www.fiskistofa.is/media/arsskyrslur/Arsskyrsla Fiskistofu 2020.pdf

⁶⁷ https://www.fiskistofa.is/media/arsskyrslur/arsskyrsla-2021.pdf



During the remote audit in October 2022 the ICG reported that surveillance in 2020 and 2021 and 2022 was challenging due to the COVID 19 pandemic. By beginning of March 2020, severe restrictions on direct interactions between people were imposed. This restricted surveillance possibilities on board vessels for Maritime Surveillance and Control agency such as the Icelandic Coast Guard. All restrictions were lifted by February 25th 2022.

To meet the situation the ICG patrol vessels increased their visibility, using their boats to monitor the fisheries close to the fishing vessels. There was also increased support and cooperation with Directorate of Fisheries by operating drones for surveillance from ICG patrol vessels.

In spite of the Coast Guard efforts the pandemic has had its impact. Fewer inspections and boardings of vessels resulted in less measuring of fish, which was reflected in fewer Short Time Closures in 2020 and 2021 and 2022 (see Table 7) and none based on Fisheries inspections by ICG. The overall number of inspections since 2012 is shown below.

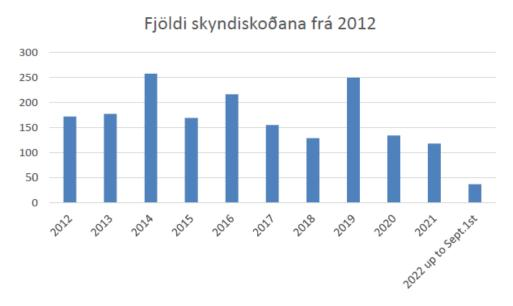


Figure 14. Overall number of ICG inspection from 2012 to 2022. Source: ICG, November 2022.

Instead of regular boardings the ICS used more surveillance drones, in partnership with Fiskistofa. Trials with a bigger drone from EMSA (type Schiebel S 100 Camcopter, Figure below) proved to be a lesson for future use of larger drones operating from a vessel. The trials with the EMSA drone tied up, in part, the activities of the vessels which can in part explain fewer boardings. However, the drones are an extension of the vessel and information is used to inspect vessels more selectively than doing random checks. In the summer of 2022 the ICG recorded several incidents of inspections after anomalies were spotted by the drone crews. These include registry of crew but also discard of fish. Air Surveillance hours by RPAS (drone) between May 31st until August 31st 2022 are shown below.

Form 9h Issue 2 June 2021 Page 39 of 127



Drone flights in 2022, until September 1st 100 90 80 70 60 50 40 30 20 10 0 Number of Planned Number of Aborterd Number of flights Number of VSL's ID'd flights flights with Reduced air



Figure 15. Air Surveillance hours by RPAS (drone) between May 31st until August 31st 2022.

In terms of overall infringements, 11 reports of apparent infringements were reported in 2022, noting however that not all reports are due to fishing infringements and one report can include more than one type of Apparent Infringement. The types of apparent infringement in 2022, included: Lögskráningar /Crew registry, Réttindi /License, Veiðar /Fisheries, Veiðileyfi /Fishing permit, Ferilvöktun /Vessel monitoring, Farþegafjöldi /Passengers, Haffæri /Sea worthiness and a new addition För yfir landamæri /Border Control. These are shown below (until the 1st September 2022) compared to historical data up to 2017.

Form 9h Issue 2 June 2021 Page 40 of 127



Kæruskýrslur, brotaflokkar 2017-2022 (til enda Sept)

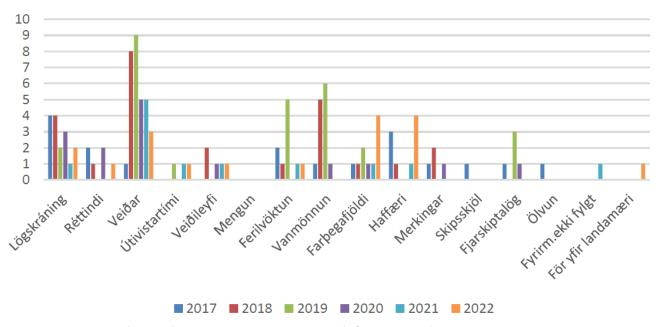


Figure 16. Overview of ICG infringement reports in 2017- (1st September) 2022. Source: provided by the ICG on the 8th of November 2022.

For 2022, infringements on Passenger and Sea Worthiness are most common 4 each, Fishing is next with 3 Apparent Infringements. No apparent infringement were reported in 2022 in the following categories; Mengun /Pollution, Vanmönnun /Manning, Merkingar /Markings, Skipsskjöl /Ships documents, Fjarskiptalög /Communications, Fyrirm.ekki fylgt /Instructions not obeyed or Ölvun /intoxication.

Foreign vessels inspection 2022

Eight foreign flag vessels inspected in 2022, one Faroese longliner, six Norwegian Capelin vessel, and another Capelin vessel from Greenland, all in the Icelandic EEZ. No infractions were reported.

Form 9h Issue 2 June 2021 Page 41 of 127

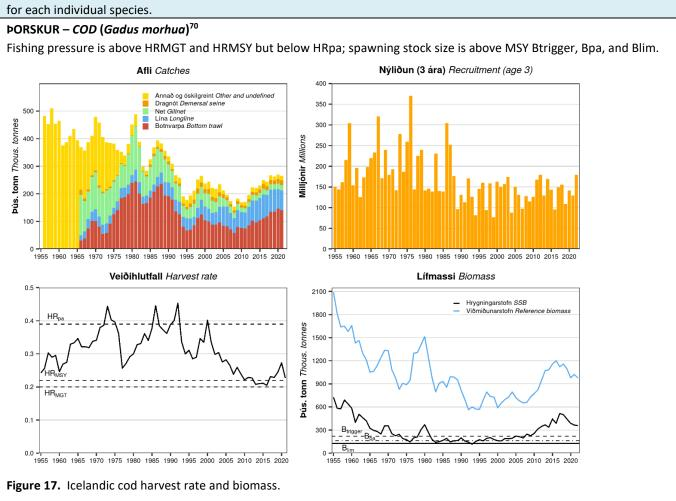


7.5 Bycatch, habitat and ecosystem update Associated species catch and bycatch to the fishery

The Icelandic groundfish fishery is multispecies in nature with vessels simultaneously targeting numerous species. With regards to catches, most commercially fished species in Iceland are now part of the ITQ system. Discarding is prohibited and comparison between observer measured catch compositions and self-reporting by fishers ensures that a high level of compliance with the ban on discarding is maintained. The species listed below are those that were identified during the re-assessment⁶⁸. A status update on each of these species is provided below. However, in summary we can determine that the saithe fishery continues not to have negative effects on any of the listed species, with the exception of spotted wolffish, itself the subject of an active non-conformance and corrective action.

Table 10. Status of bycatch and associated species in the saithe target and non-target fisheries.

Status of bycatch and associated species in the saithe target and non-target fisheries as identified during the re-assessment from historic average catches for each relevant gear type. All data and information is derived from the MFRI Advice page ⁶⁹ for each individual species.



⁶⁸ https://www.responsiblefisheries.is/media/1/icelandic-saithe-re-assessment-report-final-03-feb-2020.pdf

Form 9h Issue 2 June 2021 Page 42 of 127

⁶⁹ https://www.hafogvatn.is/en/harvesting-advice

⁷⁰ https://www.hafogvatn.is/static/extras/images/01-cod1325962.pdf



ÝSA - HADDOCK (Melanogrammus aeglefinus)⁷¹

The spawning-stock biomass (SSB) has decreased since 2008, but stabilized above MSY Btrigger in recent years. MFRI and ICES assesses that fishing pressure is above both HRMSY and HRpa and below HRIim; spawning stock size is above MSY Btrigger, Bpa and Blim.

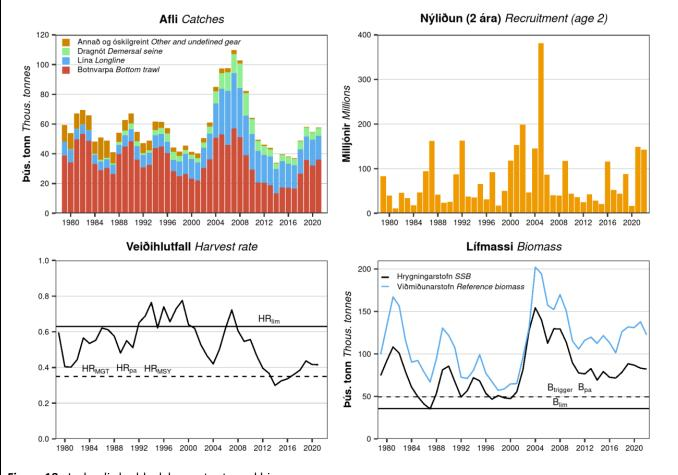


Figure 18. Icelandic haddock harvest rate and biomass.

GULLKARFI - GOLDEN REDFISH (Sebastes norvegicus)⁷²

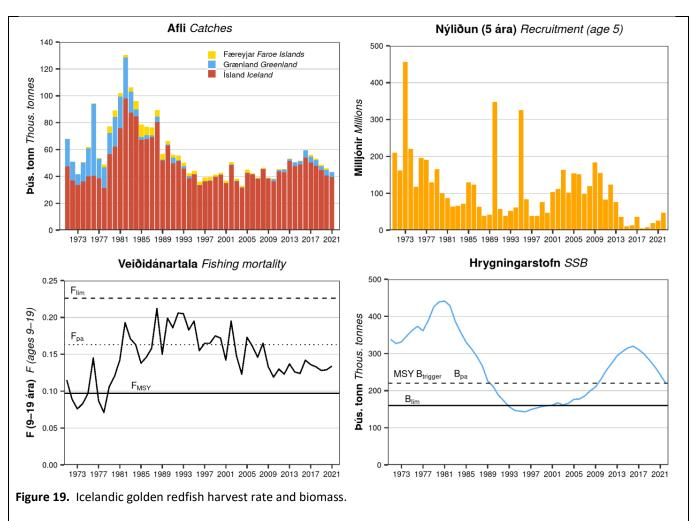
Fishing pressure is above FMSY and below Fpa and Flim; spawning-stock size is above MSY Btrigger, Bpa, and Blim.

Form 9h Issue 2 June 2021 Page 43 of 127

⁷¹ https://www.hafogvatn.is/static/extras/images/02-haddock1325964.pdf

⁷² https://www.hafogvatn.is/static/extras/images/05-goldenredfish1328558.pdf





DJÚPKARFI - DEMERSAL BEAKED REDFISH (Sebastes mentella)73

MFRI and ICES cannot assess the stock and exploitation status relative to maximum sustainable yield (MSY) and precautionary approach (PA) reference points because the reference points are undefined. MFRI and ICES advise that when the precautionary approach is applied, catches in the fishing year 2022/2023 should be no more than 6336 tonnes.

Form 9h Issue 2 June 2021 Page 44 of 127

⁷³ https://www.hafogvatn.is/static/extras/images/05-demersalsmentella1325976.pdf



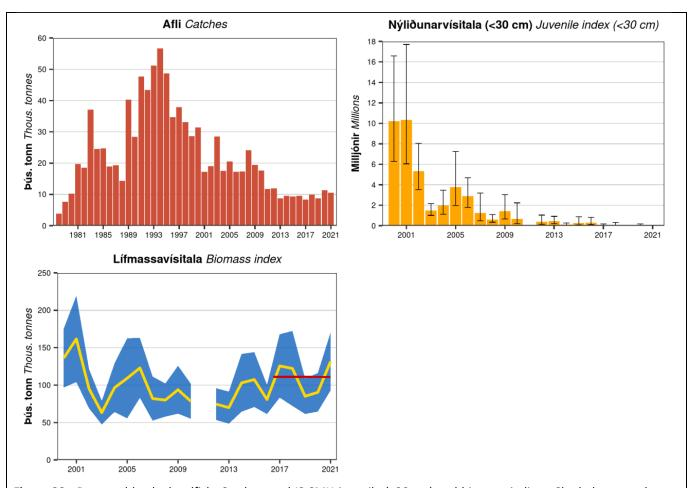


Figure 20. Demersal beaked redfish. Catches, and IS-SMH juvenile (≤30 cm) and biomass indices. Shaded area and error bars represent 95% CI. Red horizontal lines indicate average biomass indices for 2017–2019 and for 2020–2021 used in the advice calculations.

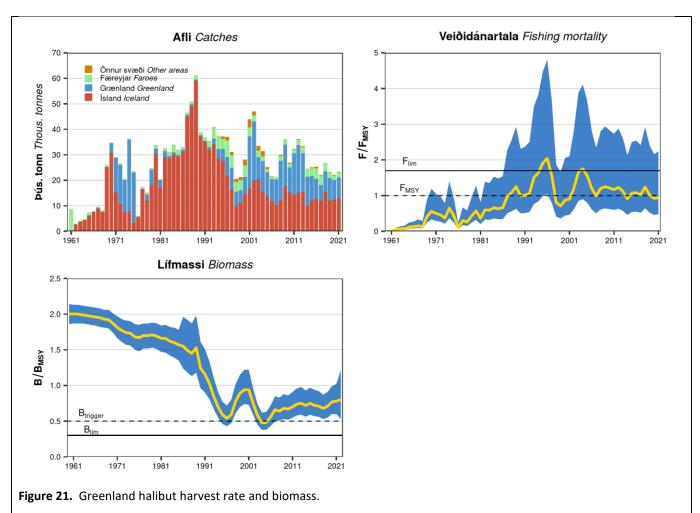
GRÁLÚÐA – GREENLAND HALIBUT (Reinhardtius hippoglossoides)⁷⁴

MFRI and ICES advise that when the MSY approach is applied, catches in the 2022/2023 fishing year in the East Greenland/ Iceland/Faroe Islands area should be no more than 26 710 tonnes. Fishing pressure on the stock is below FMSY and Flim; spawning stock size is above MSY Btrigger and Blim.

Form 9h Issue 2 June 2021 Page 45 of 127

⁷⁴ https://www.hafogvatn.is/static/extras/images/08-greenlandhalibut1325988.pdf





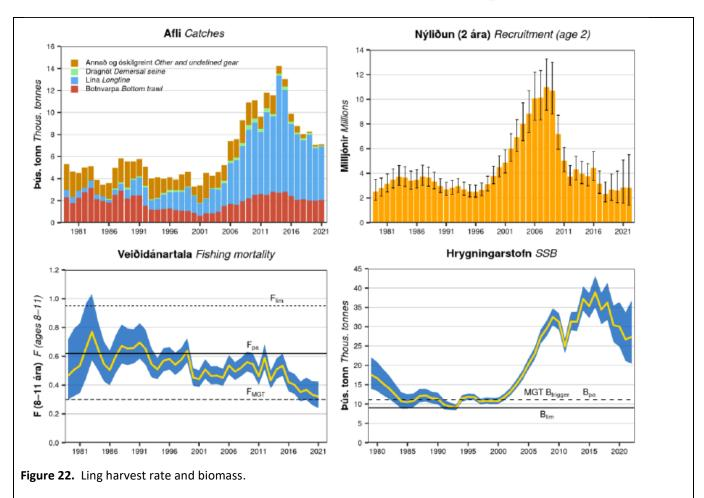
LANGA - LING (Molva molva)75

MFRI and ICES advises that when the Icelandic management plan is applied, catches in the fishing year 2022/2023 should be no more than 6 098 tonnes. Fishing pressure on the stock is above FMGT but below Fpa and Flim; spawning-stock size is above MGT Btrigger, Bpa and Blim.

Form 9h Issue 2 June 2021 Page 46 of 127

⁷⁵ https://www.hafogvatn.is/static/extras/images/17-ling1326026.pdf





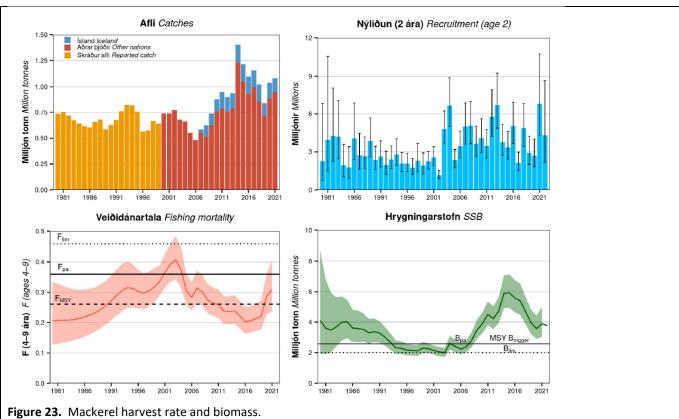
MAKRÍLL - MACKEREL (Scomber scombrus)⁷⁶

The spawning-stock biomass (SSB) is estimated to have increased since 2007, reaching a maximum in 2014, and has been declining since then. It has, however, remained above MSY Btrigger since 2008. Fishing pressure on the stock is above FMSY and spawning-stock size is above MSY Btrigger, Bpa, and Blim.

Form 9h Issue 2 June 2021 Page 47 of 127

⁷⁶ https://www.hafogvatn.is/static/extras/images/makrill-radgjafarskjal-20221344831.pdf





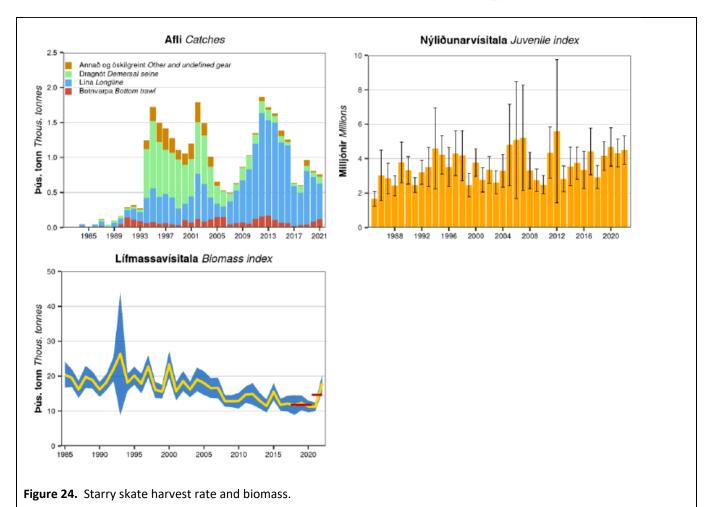
TINDASKATA – STARRY RAY (Amblyraja radiata)⁷⁷

The MFRI advises that when the precautionary approach is applied, catches in the fishing year 2022/2023 should be no more than 1105 tonnes. The MFRI cannot assess the stock and exploitation status relative to maximum sustainable yield (MSY) and precautionary approach (PA) reference points, because the reference points are undefined. The stock has declined in recent years, but recruitment is stable. Prospects regarding the size of the stock are, therefore, uncertain.

Form 9h Issue 2 June 2021 Page 48 of 127

⁷⁷ https://www.hafogvatn.is/static/extras/images/24-starryray1326054.pdf





STEINBÍTUR-ATLANTIC WOLFFISH (Anarhichas lupus)⁷⁸

Fishing pressure on the stock is above FMGT, and Fpa but below Flim; spawning-stock size is above MGT Btrigger, Bpa and Blim.

Form 9h Issue 2 June 2021 Page 49 of 127

⁷⁸ https://www.hafogvatn.is/static/extras/images/15-atlanticwolffish1326018.pdf



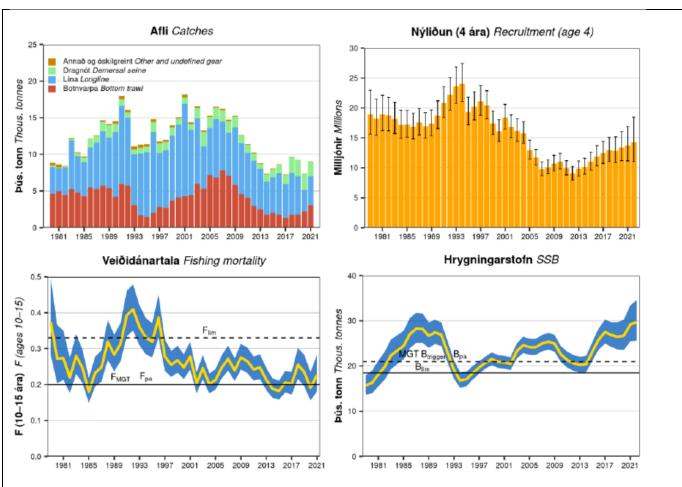


Figure 25. Atlantic wolffish harvest rate and biomass.

HLÝRI - SPOTTED WOLFFISH (Anarhichas minor)79

Because the stock is depleted and Icelandic catches were consistently above recommended TAC and above TAC in the two most recent fishing seasons (see next table), a minor non-conformance was raised in 2019.

Fiskveiðiár Fishing year	Tillaga Recommended TAC	Aflamark National TAC	Afli Catches
2012/2013	900	-	2 042
2013/2014	900	-	2 2 5 0
2014/2015	900	-	1655
2015/2016	900	-	1913
2016/2017	1128	-	1587
2017/2018	1080	-	1528
2018/2019	1001	1001	1383
2019/2020	375	375	1310
2020/2021	314	314	1295
2021/2022	377	377	
2022/2023	334		

Form 9h Issue 2 June 2021 Page 50 of 127

⁷⁹ https://www.hafogvatn.is/static/extras/images/16-spottedwolffish1326022.pdf



NC#2 Clause 3.1.1: There is insufficient evidence that adverse impacts of the saithe fishery on the following ecosystem components:

- 1) Spotted wolffish, and;
- 2) Common loon

are being considered and appropriately assessed and effectively addressed, consistent with the precautionary approach.

Updates and corrective actions are shown below.

The stock is at a critical stage as the biomass and juvenile indices have decreased year on year and are now at historical low levels. The stock is considered to be below any candidate biomass reference points. Therefore, the advised catch levels are expected to decline in the proceeding years, or potentially a landing ban of spotted wolffish could be advised if the level of fishing mortality is not reduced to values sufficient to reverse the downward trend. As spotted wolffish are mainly caught as bycatch, catches have been above recommendations, and biomass indices are now at historically low levels, fishermen are now allowed (since 2021) to release spotted wolffish caught beyond set TAC, due to its high post capture survival.

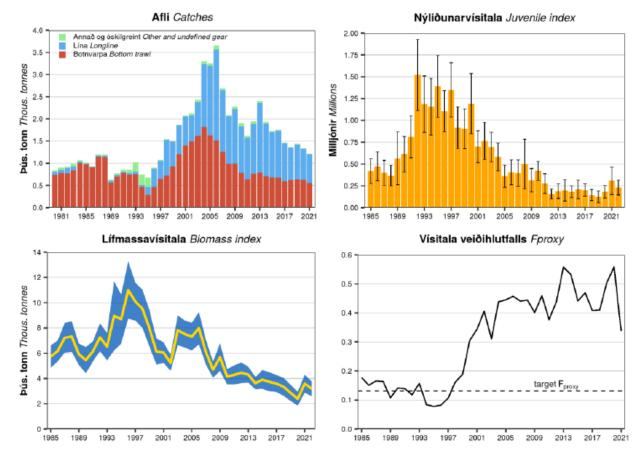


Figure 26. Spotted wolffish catches, juveniles index, harvest rate and biomass.

Additional management measures have been implemented for this stock in 2020. The MFRI believes that there is a strong need to protect the stock. Studies in Canada show that wolffish is generally fairly robust and can survive capture by trawls.

Form 9h Issue 2 June 2021 Page 51 of 127



For example, Grant and Hiscock (2014)⁸⁰ showed a 92-100% post capture survival for spotted wolffish following net entrainment in commercial bottom otter trawl tows up to 2.5 h, haul back through a thermocline (range, 5.8 °C), and exposure to 5–13 °C air temperatures for up to 2 h. In last autumn survey the MFRI investigated this, and preliminary results suggest that spotted wolffish can survive up to two hours in fishing ramp and conveyor belts after catch. In autumn survey in 2020 the MFRI investigated this, and preliminary results suggest that spotted wolffish can survive up to two hours in fishing ramp and conveyor belts after catch. Last year MFRI also did research on survival of released spotted wolffish after catch in longline. Preliminary results suggested that the survival rate was high.

As a result of this, the MFRI gave a landings advice for the 2020/21 season and suggested that fishers would be allowed to discard spotted wolffish as per Regulation 1256/2020⁸¹ which now allows fishers (starting December 2020) to discard viable (living) spotted wolffish, as opposed to landing it dead, taking advantage of the high post capture survival of this fish. The regulation continues in the 2021/2022 fishing season⁸². As per article 1 of this regulation, if spotted wolffish is released, the type and estimated quantity in kilograms released shall be recorded in an electronic catch logbook or the smart device program. Hence the amount caught and landed and the amount caught and released is now supposed to be recorded. However, the current logbook system is not properly set up with space to recorded both landed and released spotted wolffish and for now, captains are recording (some portion) of the released part in the comment section of the logbook, which may not make it into formal records.

There is also work in progress by Trackwell to modify the electronic logbooks to allow for separate recording of landed and released catches. In addition, the MFRI is in the process of measuring the survival of spotted wolffish in Icelandic waters and, in addition to age reading, they hope to potentially develop a recovery plan for the stock. It is expected that the allowance to release live individuals (as opposed to having to land them) will contribute to bringing the catches within TAC as a first step towards stock rebuilding. However, for now, the figures reported on the Fiskistofa website represent landed values excluding releases, as it has proven difficult to record the released numbers. Halfway through the 20121/2022 fishing year, the catch of spotted wolffish was already at more than 500 t against a TAC of 377 tonnes⁸³. The total landed catch for the 2021/22 season logged on the Fiskistofa website as of December 2022 was 931 t., close to three times the allowed TAC⁸⁴. The 2021/22 season was the first full fishing season where the full effect of this regulation was recorded. According to the above, it is not clear if this new regulation is being observed in the fleet.

Status: Open, Corrective Actions in place to be reviewed annually in subsequent audits. Progress is deemed to be behind schedule and a revised corrective action has been requested from the Client.

A corrective action plan against this non-conformance has been provided under the <u>Non Conformances and Corrective</u> <u>Action Section</u> of this report. Please refer to it for further detail on the non-conformance, the corrective action plan and the corrective evidence supplied during this audit.

Form 9h Issue 2 June 2021 Page 52 of 127

⁸⁰ Grant, S.M., and Hiscock, W. 2014. Post-capture survival of Atlantic Wolfish (Anarhichas lupus) captured by bottom otter trawl: Can live release programs contribute to the recovery of species at risk? Fish. Res. 151: 169-176. https://www.sciencedirect.com/science/article/abs/pii/S0165783613002816

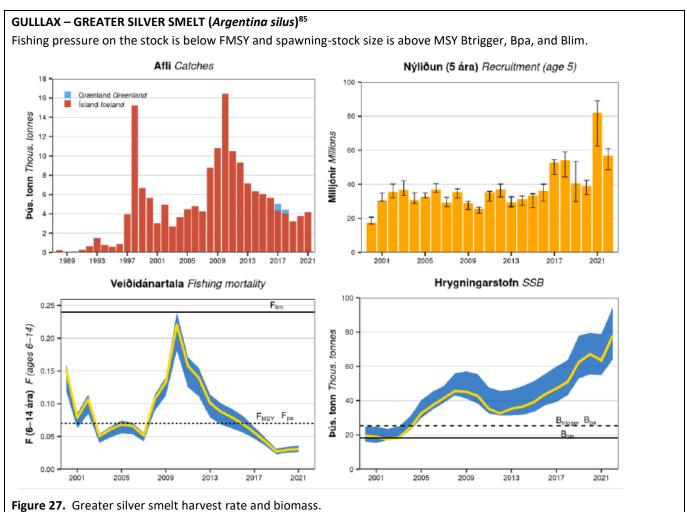
⁸¹ Reglugerð um (2.) breytingu á reglugerð nr. 468/2013, um nýtingu afla og aukaafurða.

⁸² https://www.hafogvatn.is/static/extras/images/16-spottedwolffish1259438.pdf

⁸³ Fiskistofa. 2022. Important to release live spotted wolffish. March 16th 2022. <a href="https://island.is/frett/mikilvaegt-ad-sleppa-lifvaenlegum-https://island.is/frett/mikilvaegt-ad

⁸⁴ https://gamli.fiskistofa.is/veidar/aflaupplysingar/afliallartegundir/





SKARKOLI – PLAICE (*Pleuronectes platessa*)⁸⁶

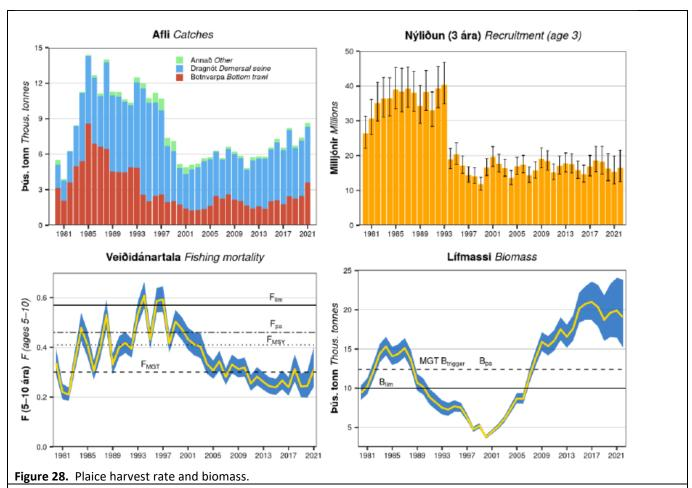
Fishing pressure on the stock is above FMGT but below Fpa and Flim; spawning-stock is above MGT Btrigger and Blim.

Form 9h Issue 2 June 2021 Page 53 of 127

⁸⁵ https://www.hafogvatn.is/static/extras/images/23-greatersilversmelt1326050.pdf

⁸⁶ https://www.hafogvatn.is/static/extras/images/09-plaice1325992.pdf





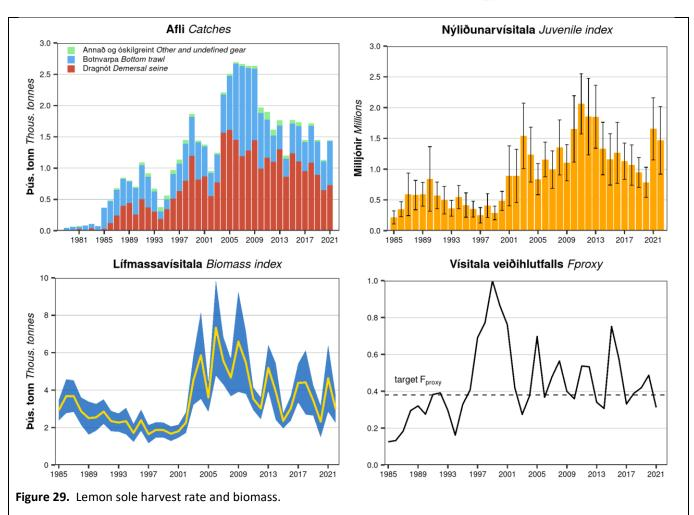
ÞYKKVALÚRA – LEMON SOLE (Microstomus kitt)87

Biomass reference points are undefined at the moment, however the IS-SMB recruitment index is, as last year, is above average and is now measured near highest observed value in recent years. F is fluctuating around the Fproxy point.

Form 9h Issue 2 June 2021 Page 54 of 127

⁸⁷ https://www.hafogvatn.is/static/extras/images/10-lemonsole1325996.pdf





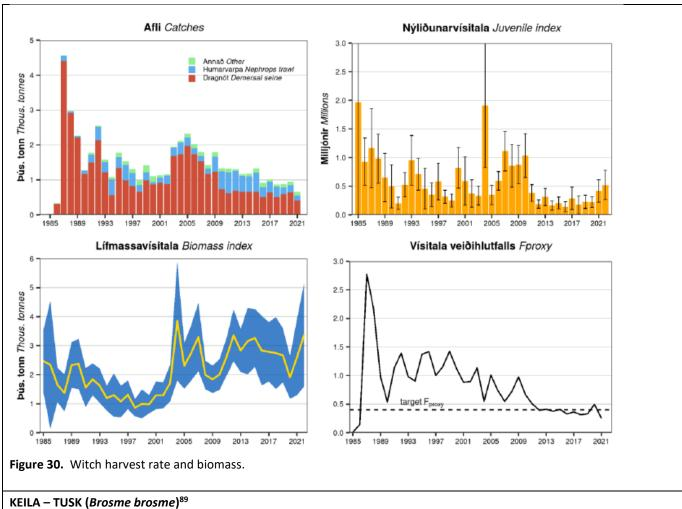
LANGLÚRA – WITCH (Glyptocephalus cynoglossus)88

MFRI cannot assess the stock and exploitation status relative to maximum sustainable yield (MSY) and precautionary approach (PA) reference points because the reference points are undefined. The IS-SMB covers main fishing grounds of witch. Year-to-year fluctuations in the survey biomass index can be high, but indices have been stable in recent years.

Form 9h Issue 2 June 2021 Page 55 of 127

⁸⁸ https://www.hafogvatn.is/static/extras/images/11-witch1326076.pdf



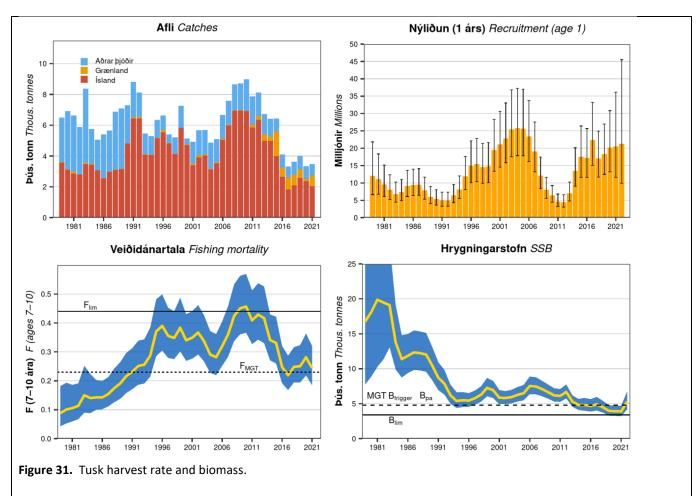


Fishing pressure on the stock is above FMGT, but below Flim,; spawning-stock size is above MGT Btrigger, Bpa and Blim.

Form 9h Issue 2 June 2021 Page 56 of 127

⁸⁹ https://www.hafogvatn.is/static/extras/images/19-tusk1326034.pdf





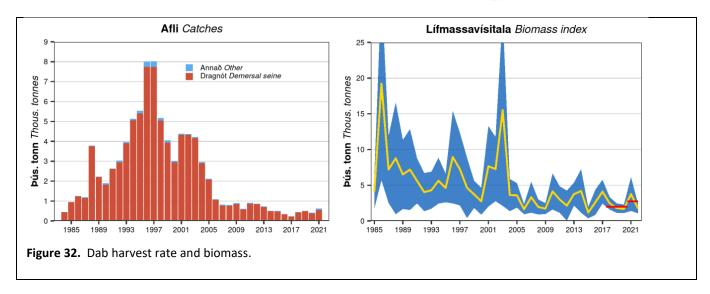
SANDKOLI - DAB (Limanda limanda)90

MFRI recommends a TAC no higher than 301 tonnes for the 2022/2023 fishing year. The MFRI also recommends that the defined quota area from Snæfellsnes to Stokksnes should be abolished and all dab fishing grounds be under TAC limits. IS-SMB biomass index of dab ≥25 cm is used as an indicator of stock development. The advice is based on the ratio of the mean of the two latest index values (Index A) and the mean of the three preceding values (Index B) multiplied by last year's advice. The index is estimated to have increased by 38%, therefore uncertainty cap of 20% was applied. The precautionary buffer was last applied in 2019 and therefore applied this year.

Form 9h Issue 2 June 2021 Page 57 of 127

⁹⁰ https://www.hafogvatn.is/static/extras/images/13-dab1326010.pdf





Endangered, Threatened and Protected (ETP) and vulnerable species interactions

The MFRI has not provided any further bycatch estimates for marine mammals and seabirds. The latest data from 2016 to 2019 was provided at the previous surveillance. However, observed bycatch by onboard inspectors and in surveys in 2020 was reported in the 2021 ICES Working Group on Bycatch (WGBYC) report⁹¹. From the ICES 2021 WGBYC report the authors reported:" In 2020 highest bycatch levels were reported for common eider (105), black guillemots (82) and common guillemots (39). Harbour porpoise was the largest proportion of cetacean bycatches in 2019 and 2020 (21 and 23 respectively)."

As part of the 2022 ICES WGBYC report⁹² the authors reported:" In the Iceland Sea Ecoregion in 2021, 134 days at sea were monitored in nets and 480 days in bottom trawls. All monitoring was performed by at-sea observers. Ten bird species were recorded in nets, including 3 black guillemots (*Cepphus grille*), 1 long-tailed duck (*Clangula hyemalis*), 4 northern fulmars (*Fulmarus glacialis*), 1 red-throated diver (*Gavia stellata*), 1 northern gannet (*Morus bassanus*), 2 European shags (*Phalacrocorax aristotelis*), 2 cormorants (*Phalacrocorax carbo*), 3 common eiders (*Somateria mollissima*), 277 guillemots (*Uria aalge*) and 1 Brünnich's guillemot (*Uria lomvia*). 36 harbour porpoises, 2 grey seals, 2 harp seals (*Pagophilus groenlandicus*), 2 white-beaked dolphins (*Lagenorhynchus albirostris*) and 7 harbour seals were reported in nets. For bottom trawlers bycatch was reported for one bird species, with 2 *Uria aalge* bycaught. Additional monitoring data with at-sea observers with no bycatch incidence was reported for dredges (9 days), longlines (2 days), surrounding nets (11 days) and traps (6 days). Bycatch of several species of fish were reported in the ecoregion from 4 different taxa, including *Etmopterus spinax* and *Chimaera monstrosa* captured in bottom trawls."

Relevant updates for species for which data is available is provided below. All the species below were identified and analyzed as vulnerable or ETP species in the full assessment that resulted in the current certificate for this fishery (see relevant audit report at https://www.responsiblefisheries.is/certification/certified-fisheries).

Form 9h Issue 2 June 2021 Page 58 of 127

⁹¹ ICES (2021): Working Group on Bycatch of Protected Species (WGBYC). ICES Scientific Reports. Report. https://doi.org/10.17895/ices.pub.9256

<u>library.figshare.com/articles/report/Working Group on Bycatch of protected Species/18621773</u>

92 ICES (2022): Working Group on Bycatch of Protected Species (WGBYC). ICES Scientific Reports. Report.
https://doi.org/10.17895/ices.pub.21602322.v1



Harbour Porpoises (Phocoena phocoena)

Harbour porpoises are classified as Least Concern in the IUCN Red List⁹³ (population trend unknown, last assessed in 2020). They are also classified as Least Concern in the Icelandic National Redlist (based on a 2016 assessment)⁹⁴. Annual estimates of harbour porpoise by-catch have decreased in recent years as gillnet effort has decreased, from a high of 7,300 animals in 2003 to about 1600 animals in 2009–2013⁹⁵ and down to about 750 animals in 2014-2015.

Results based on close kin mark recapture genetics indicates that the population has increased substantially in recent years.⁹⁶

The 2019 Report of the NAMMCO Scientific Committee Working Group on Harbour Porpoise (19-22 March 2019)⁹⁷ reported the following about the Icelandic harbour porpoise population. After reviewing the assessment and noting the recent decline in bycatch, the WG agreed that there was no specific cause for concern for harbour porpoises in Iceland. However, they also concluded that the lack of time and expertise meant they were not in a position to provide management advice on sustainable removals.

In 2022 the same group provided the following update⁹⁸:" Sigurdsson indicated that a population estimate of harbour porpoise in Iceland waters was available from an aerial survey conducted in 2007, but noted that the survey was incomplete and the abundance estimate obtained then was probably an underestimate. Sigurdsson informed the WG about plans to conduct an aerial survey in July 2023 to obtain updated abundance estimates for harbour porpoise in Iceland. The group commanded the planning of such a survey. Given that abundance estimates from the NASS surveys may not be usable for harbour porpoise in Iceland, the group agreed that the 2023 abundance estimate be the one used in the future Icelandic assessment.

Sigurdsson indicated that previous work using close kin Mark-Recapture genetics and presented at the 2018 NAMMCO/IMR International Workshop on harbour porpoise indicated that the Icelandic population was increasing. Sigurdsson informed the WG that around 500 animals were by-caught annually in the Icelandic lumpsucker fishery and 1500-2000 in the cod fishery, noting that by-catch levels were much higher in the past. Sigurdsson informed the WG that Iceland was also conducting isotopic work and investigating the diet of harbour porpoise using samples from by-caught and stranded animals. Life history parameters and age distribution histograms are possible to infer from these samples. The group recommended that an assessment for Iceland be made when the new abundance estimate becomes available.

Sigurdsson informed the WG of the by-catch time series available in Iceland, including some back calculated by-catch estimates, and presented at the international harbour porpoise workshop in 2018. As in the case of Norway,

Form 9h Issue 2 June 2021 Page 59 of 127

⁹³ https://www.iucnredlist.org/species/17027/50369903

⁹⁴ https://www.ni.is/node/27406

⁹⁵ Pálsson ÓK, Gunnlaugsson Th, and Ólafsdóttir D. 2015. By-catch of seabirds and marine mammals in Icelandic Fisheries. Marine Research no 178. https://www.hafogvatn.is/static/research/files/fjolrit-178pdf

⁹⁶ North Atlantic Marine Mammal Commission and the Norwegian Institute of Marine Research. (2019). Report of Joint IMR/NAMMCO International Workshop on the Status of Harbour Porpoises in the North Atlantic. Tromsø, Norway. https://nammco.no/wp-content/uploads/2020/03/final-report hpws 2018 rev2020.pdf

⁹⁷ NAMMCO (2019). Report of the NAMMCO Scientific Committee Working Group on Harbour Porpoise, 19-22 March, Copenhagen, Denmark. https://nammco.no/wp-content/uploads/2019/02/final-report hpwg-2019.pdf

⁹⁸ NAMMCO-North Atlantic Marine Mammal Commission (2022). Report of the Scientific Committee Working Group on Harbour Porpoise. November 2022, Oslo, Norway. https://nammco.no/wp-content/uploads/2023/01/final-report-hpwg-2022 with-exsum.pdf



the group recommended Iceland to generate the best back-calculated bycatch estimates (i.e., generate a time series going back to the beginning of the fishery) for the upcoming Icelandic assessment, planned for 2024."

Harbour seals

The MFRI 2021 advice for harbour seals⁹⁹ indicates that the 2020 harbour seal census resulted in a population estimated of 10,319 animals (95% confidence intervals: 6,733-13,906). The current population estimate is 69% lower than the first abundance estimate from 1980 and the estimate is 14% under the management objective of 12 thous. Animals (Hafrannsóknastofnun 2021). In 2019, new regulation regarding seal hunting in Iceland was enacted (Atvinnuvega- og nýsköpunarráðuneytið 2019). All seal hunting is banned, but it is possible to obtain an exemption for traditional hunt. It is also forbidden to sell Icelandic seal products. Bycatch in gillnets is probably the highest mortality risk for harbour seals in Iceland currently. Limited data are available on seal bycatch, but data collected by on-board observers of the Directorate of Fisheries, and in the MFRI gillnet survey, indicate that on average, 1389 (coefficient of variation, CV=35) harbour seals have been bycaught annually in the lumpfish fishery between 2014 and 2018. Bycatch in cod gillnet fishery and bottom trawls is less common and more uncertainty associated with the bycatch estimates in those fisheries. Between 2014 and 2018, it has been estimated that annually, 15 harbour seals were bycaught in cod gillnet fisheries (CV=102) and 17 harbour seals in bottom trawls (CV=100) (Hafrannsóknastofnun, 2019). Negative effects from the cod gillnet fisheries (and associated fisheries that land fish in those nets) are considered to be very limited.

Other marine mammals

The MFRI confirmed that no interaction with Blue whales and Northern right whales recorded in recent years.

There are no further updates from NAMMCO or the MFRI in relation to other marine mammal species (i.e. seals), aside from what we reported in the previous surveillance report.

Pingers testing

After unsuccessful trials with banana pingers and PALs in 2016-2018, PALs with a modified signal were tested in the Icelandic cod gillnet fishery in 2020. These PALs had a signal developed to emulate the signal of an out of production pinger, the Dukane 1000. The random wide-band sweep characteristic of the original PAL was maintained. Signal peaks are at 10, 50, 70 and 130kHz with a source level of 157dB. This signal is aimed at deterring porpoise rather than communicating with them as in the original PALs. The device was tested over two weeks, where over 3000 50m nets were hauled. Half of the net sets were equipped with the devices, while the other half acted as control. A total of 15 marine mammals were caught in the trial, 14 harbour porpoises and one harbour seal. Significant difference in the number of harbour porpoises was observed between the two treatments (t = 3.78, p = 0.00017), as all 14 of the harbour porpoises were caught in the control sets, while none were caught in the PAL equipped sets. The single harbour seal bycaught was caught in a PAL equipped set. These results suggest that this configuration of the PAL might be effective in reducing harbour porpoise bycatch in Icelandic waters. There have been no further updates since then.

Gulper sharks

Form 9h Issue 2 June 2021 Page 60 of 127

⁹⁹ https://www.hafogvatn.is/static/extras/images/radgjof-landselur20201286028.pdf



Some catch of leaf scale gulper sharks has been recorded, last in 2016. Survey trends are presented below from MFRI data.

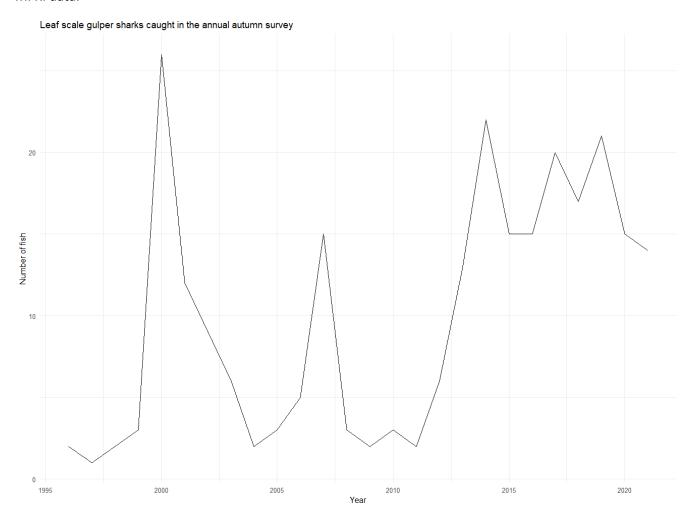


Figure 33. Leaf scale gulper shark caught in the annual autumn survey, from 1996 to 2022.

Grey skate (*Dipturus flossada / batis*) survey abundance is variable but has been on average relatively stable in recent years. The MFRI spring survey caught 56 t in 2019, 43 t in 2020, 32 t in 2021 and 69 t in 2022. Fishery landed catch of Grey skate was 160 t in 2020 and 158 t in 2021.

Landed catch of dogfish (*Squalus acanthias*) was 1 t in 2019 and 3 t in 2020, and 0.9 t in 2021. Survey trends are very sporadic.

Form 9h Issue 2 June 2021 Page 61 of 127



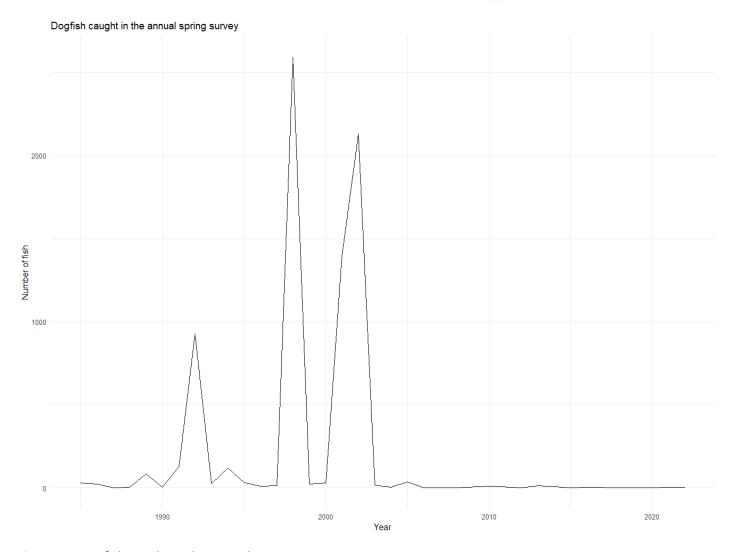


Figure 34. Dogfish caught in the annual spring survey, 1985 to 2022.

No Greenland sharks (*Somniosus microcephalus*) were caught in the 2020-2022 surveys. Around 16 tonnes of them were landed in both 2020 and 2021.

Form 9h Issue 2 June 2021 Page 62 of 127



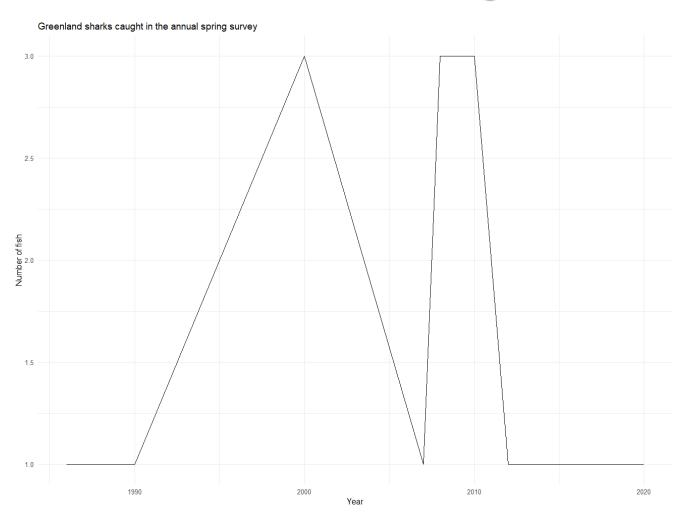


Figure 35. Greenland shark caught in the annual spring survey.

Around 3.6t of porbeagle (*Lamna nasus*) were landed in 2020 and 2.3t in 2021. Porbeagles are rarely caught in surveys, but two were caught in the autumn survey in 2021.

No records of basking sharks are available in catch or surveys. Few have been recorded by onboard inspectors, last one in 2005.

7.5.1.1 Habitat

Trawl effort spatial extent

The ICES 2022 Icelandic ecosystem overview report¹⁰⁰ indicates that the main abrasive pressure in the Icelandic Waters ecoregion is caused by mobile bottom-fishing gears (targeting fish, shrimp, and Norway lobster *Nephrops norvegicus*). Within the ecoregion, abrasion caused by bottom trawls has been shown to impact fragile three-dimensional biogenic habitats in particular (e.g. sponge aggregations, coral gardens, and coral reefs), with impacts happening mainly in deeper waters (> 200 m). Effects of bottom trawling on soft substrates in shallow waters

Form 9h Issue 2 June 2021 Page 63 of 127

¹⁰⁰ ICES. 2022. Icelandic Waters ecoregion – Ecosystem overview. In Report of the ICES Advisory Committee, 2022. ICES Advice 2022, Section 11.1, https://doi.org/10.17895/ices.advice.21731663



have been shown to be minor. Other impacts involve overturning boulders, scouring the seabed, and direct removal of and/or damage to epifaunal organisms.

The total fishing effort by bottom trawls targeting fish and shrimp has decreased by around 40% in 2000–2014; in the same period the Nephrops trawling effort remained at the same level. The decrease in fishing effort varied locally, with decreases mainly being noted on the southern shelf (Subarea 1) and at typical shrimp trawling grounds on the northern shelf (Figure 36, Figure 37). Based on analysis of electronic logbook data an area of about 79000 km² in total was fished with towed bottom-fishing gears in 2013, composing 10% of the ecoregion.

Using vessel monitoring system (VMS) and logbook data ICES estimates that mobile bottom trawls used by commercial fisheries in the 12 m+ vessel category have been deployed over approximately 132 485 km² of the ecoregion in 2018, corresponding to ca. 17.5 % of the ecoregion's spatial extent (Figure 37). The latter figure (132.485 km²) refers to numbers based on ais/vms data delivered to ICES (different from the previous approach used). It is in conformity with what is reported in mynd 29A (add fish, nephrops and shrimp).¹⁰¹

The overall bottom trawl fishing effort has been decreasing since the early 2000s and is now at the lowest level.

The Icelandic bottom trawl fleet consists of about 50 vessels (30–80 m length) fishing mainly for cod, haddock, saithe, redfish, and Greenland halibut.

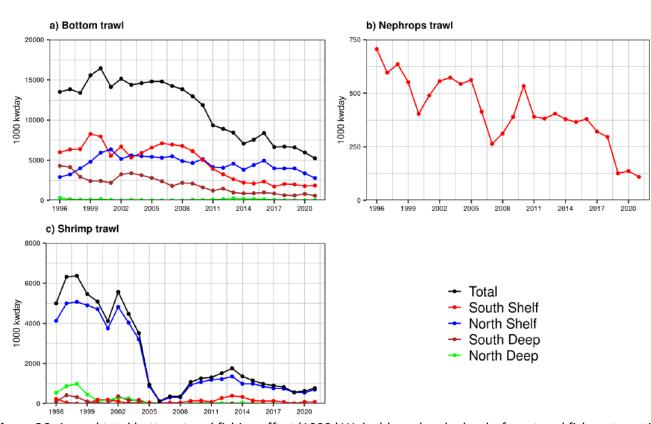


Figure 36. Annual total bottom-trawl fishing effort (1000 kW day) based on logbooks from trawl fishery targeting (a) fish, (b) Norway lobster, and (c) shrimp in the whole Icelandic Waters ecoregion between 1996 and 2021.

Form 9h Issue 2 June 2021 Page 64 of 127

¹⁰¹ https://www.hafogvatn.is/static/research/files/hv2021-50.pdf



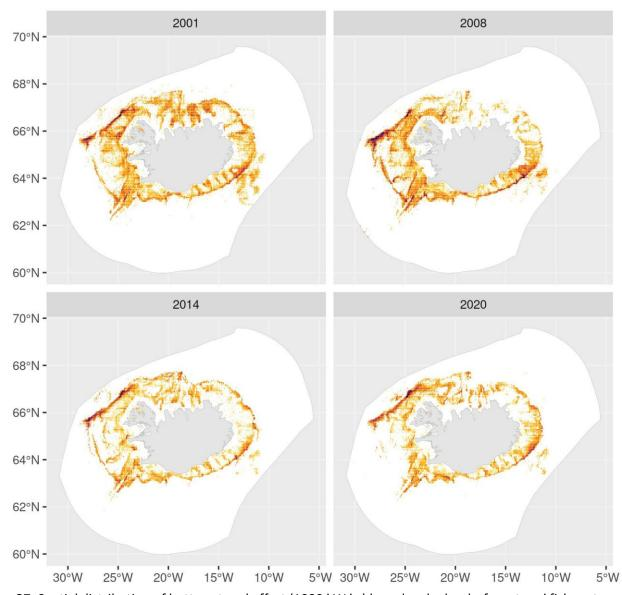


Figure 37. Spatial distribution of bottom-trawl effort (1000 kW hr) based on logbooks from trawl fishery targeting demersal fish, shrimp, and Norway lobster in 2000, 2008, 2014, and 2020.

Habitat mapping

Seabed mapping is one of the Marine and Freshwater Research Institute's projects which started with the launching of the research vessel, Arni Fridriksson RE 200, in the year 2000. The vessel is equipped with a multibeam echo sounder which enables a detailed mapping of the seabed. Until spring 2017 the multibeam echo sounder was of the type Kongsberg EM 300 (30 kHz, 135 beams, 2°x2°) but was then updated to Kongsberg EM 302 (30 kHz, 432 beams, 1°x2°, water column data) and a subbottom profiler, Kongsberg TOPAS PS18.

From the year 2017 the seabed mapping project is one of MFRI's major initiatives for the next 12 years. The main emphasis is to gain information within the economic zone which is useful for multifaceted purpose and is a prerequisite for scientific approach for sustainable utilization, protection and research of resources in the ocean,

Form 9h Issue 2 June 2021 Page 65 of 127



on, in and under the seabed. The detailed mapping has been valuable for the research of the marine environment, the physical properties of the ocean and the marine geology. Mapping fishing grounds and vulnerable areas, i.e. benthic communities and habitats, has played a significant role. About 44.3% of the economic zone has been mapped, or approximately 333,700 square kilometers of the country's total 754,000 square kilometer economic zone A figure of the mapping work completed has been shown below.

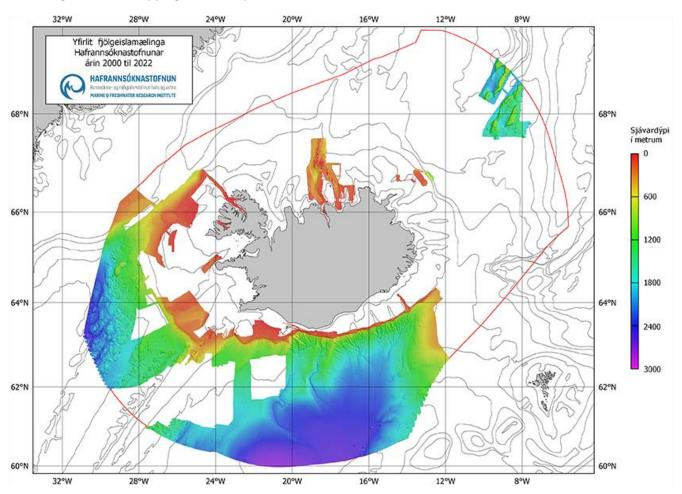


Figure 38. MFRI overview of seabed mapping in Icelandic waters between 2000 and 2022. Source: https://www.hafogvatn.is/en/research/seabed-mapping.

NovasArc project

Records of sensitive benthic species were used in the project NovasArc – a Nordic project on vulnerable marine ecosystems and anthropogenic activities in arctic and sub - arctic waters (https://novasarc.hafogvatn.is). In the NovasArc project, distribution forecast maps were prepared for sensitive species off the Faroe Islands, eastern Greenland, Iceland and Norway. The forecast maps indicate areas that could be suitable for these species based on available information on known distribution and environmental factors related to them (Buhl - Mortensen et al. 2019)¹⁰². These maps were also compared to the footprint of bottom fishing and the collision between them discussed. The project was a collaborative project of the Marine Research Institute with Havstovan in the Faroe Islands and the Institute of Marine Research in Bergen, supported by the Nordic Council of Ministers NORDEN.

Form 9h Issue 2 June 2021 Page 66 of 127

¹⁰² http://norden.diva-portal.org/smash/get/diva2:1304079/FULLTEXT02.pdf



The 2019 NovasArc report highlighted through a risk assessment method that within the Icelandic EEZ, overlap between the fishing effort and the optimal predicted habitat was high for several VMEs, including sublittoral sea pen communities (54.8% of their optimal habitat), hard bottom sponge aggregations (51.2%), stylasterid corals (50.5%), cold-water coral reefs (50.4%), soft bottom sponge aggregations (41.6%), and hard bottom gorgonians (42.3%). However, the authors also note that historical trawl disturbance may have decreased the amount of suitable habitat for these benthic groups.

Also, based on the findings of the Novasarc work a paper on the distribution of indicator VME taxa was published by Burgos et. al (2020)¹⁰³. The group that produced this publication has received an additional funding to develop this work further including managemental aspects in 2021. The MFRI highlighted during the November 2021 site visits that Novasarc II is now ongoing and will concentrate on updating predictive models and discuss the output for managemental purposes.

In October 2022 the MFRI highlighted that the NovasArc II project had a stakeholder meeting last September and the final report will be submitted to TemaNord this autumn. Updated models have been prepared including confidence estimation. Such models are increasingly considered in managemental purposes. This work has been introduced to the Ministry of Fisheries although the best use of this work has not been discussed in detail.

Benthos recorded in the MFRI survey

Recording of benthic animals as a bycatch in the autumn MFRI trawl took place for the fifth time in 2020 (Jakobsdóttir et al. 2020¹⁰⁴) (Figure 39). Benthic animals were collected at 105 stations. Benthic animals are classified into species as far as possible, counted and weighed. Amount of benthic animals in tows ranged from 0.028 kg to 97.5 kg and the number of individuals counted in tow ranged from 1 to 1,213. The largest number of individuals were fungi. Maximum number of identified species or groups in tow there were 71 species at a station west of Kolbeinseyjarhrygg and the fewest species, a total of 3, occurred two stations in the continental shelf south of the country. At one point west of Reykjanes was the total weight of benthic animals in a tow was 97.5 kg and a total of 50 species, most of which contained 80 kg of coral. Sponges weighed the most at other stations. Six benthic species were identified at the Faroe Islands ridge that have not occurred in previous surveys. A total of over 700 species have been identified from the five autumn surveys since benthos bycatch has been recorded.

Form 9h Issue 2 June 2021 Page 67 of 127

¹⁰³ https://www.frontiersin.org/articles/10.3389/fmars.2020.00131/full

¹⁰⁴ Klara Björg Jakobsdóttir, Höskuldur Björnsson, Jón Sólmundsson, Kristján Kristinsson, Steinunn Hilma Ólafsdóttir og Valur Bogason. 2020. Protected areas within Iceland's territorial waters and fragile ecosystems. Summary for the Ministry of Industry and Innovation of the available data from areas in the sea around Iceland that have been closed for over 10 years and fishing with demersal gear has been restricted or banned. HV 2021-49 https://www.hafogvatn.is/static/research/files/hv2020-54.pdf



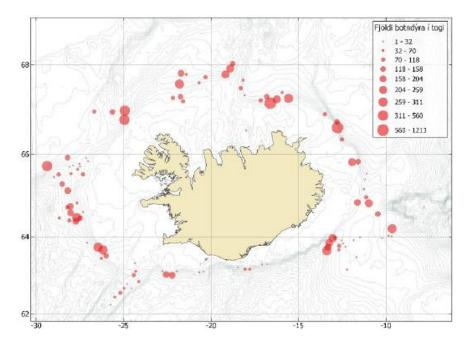


Figure 39. Benthos recorded in the autumn Icelandic autumn groundfish survey in 2020. Number (kg) per tow.

The Ministry of Industry and Innovation has begun work on formulating a protection policy for vulnerable bottom ecosystems (or vulnerable marine ecosystems) within the Icelandic economic zone to shape procedures for the protection of fragile benthic ecosystems based on international standards criteria that Iceland is signatory to. This includes defined demersal fishing areas and protected areas. Therefore, the Ministry requested that the Marine Research Institute compile information in addition to evaluating five aspects of fragile benthic ecosystems, reported on by Ólafsdóttir et al. 2021¹⁰⁵. These five aspects are:

- 1. An assessment of which species in Icelandic waters are considered fragile ecosystems in Iceland. At the same time, an overview of the state of knowledge is compiled the distribution and density of the species. The summary will take into account FAO guidelines as well as the work of ICES, NAFO and NEAFC.
- 2. Define for each species or groups that can be considered as characteristic species ecosystems, when their density is considered so high that an area is considered to be a fragile ecosystem.
- 3. Perform an analysis of any of the areas that have been closed for a long time to evaluate if it meets the criteria for being considered a vulnerable bottom ecosystem.
- 4. Propose a definition of what can be considered a significant negative effect from bottom fishing gear on fragile bottom ecosystems.
- 5. Define demersal fishing areas where fishing has taken place for the past 20 years (or other years if this describes fishing in recent decades better), with bottom fishing gear (bottom trawls, seines, nets, lines, dredges).

Form 9h Issue 2 June 2021 Page 68 of 127

_

¹⁰⁵ Steinunn Hilma Ólafsdóttir, Stefán Á. Ragnarsson, Julian M. Burgos, Einar Hjörleifsson, Klara Jakobsdóttir og Guðmundur Þórðarson. 2021. Protection of fragile benthic ecosystems. Summary of information and evaluation of five factors is concern sensitive bottom ecosystems for the Ministry of Industry and Innovation. HV 2021-50 https://www.hafogvatn.is/static/research/files/hv2021-50.pdf



One of the outputs of the report is shown below. The map below shows details of closed areas (in grey), and in yellow or red the distribution of areas where bottom trawling has taken place for 4 years or less and 5 years or more between 2009-2019. Light yellow surfaces show shrimp and lobster trawl fishing grounds.

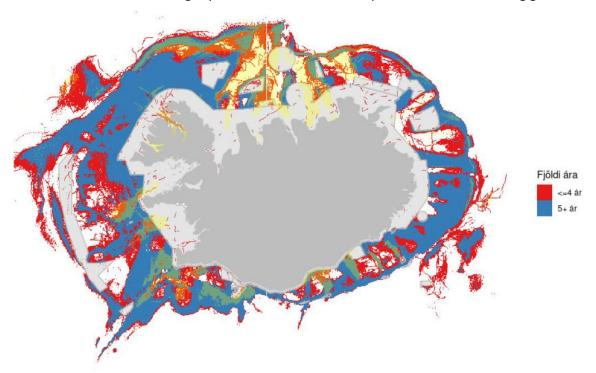


Figure 40. Long term closures and selected fishing distribution around Iceland between 2009-2019.

The closures that MFRI proposed are being processed at present time (October 2022) by the Ministry of Fisheries. The closures include Hydrothermal vents, Sponge Aggregations mixed with Cauliflower coral ground and Sponge Aggregations on underwater mountains.

Long term area closures

Fiskistofa has created a new GIS platform where all spatial data relevant to Icelandic fisheries management has been integrated. The figure below for example contains information on long term spatial closures in Iceland.

Form 9h Issue 2 June 2021 Page 69 of 127



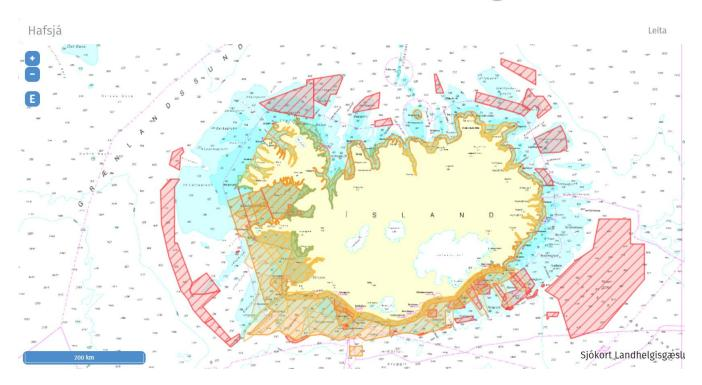


Figure 41. Regulatory long-term closures in Iceland, all gear types. Red closures tend to be bottom trawl and sometime all gear closures. Yellow/orange boxes with internal lines near the coast (East, West and North West) are longline closures. Open yellow/orange boxes south and southeast of Iceland are lobster trawl restricted areas. For details on each closure including dates and gear restrictions please click on each red box in the Atlas/GIS website managed by Fiskistofa at http://atlas.lmi.is/mapview/?application=haf.

7.5.1.2 Foodweb considerations

The MRI has studied Icelandic cod and its place/relationship in the ecosystem.

Capelin is a key forage species in the ecoregion, and promotes an important energy transfer into the ecosystem. Capelin feeds mainly on copepods and euphausiids, and it is one of the most important prey for several predators, e.g. cod, haddock, saithe, Greenland halibut, seabirds, and marine mammals¹⁰⁶. The Capelin stock appears to be quite abundant as per the 2022 stock assessment.

Icelandic capelin's status was assessed by the MFRI again in 2022¹⁰⁷. Based on the 2021 acoustic autumn survey and surveys conducted in January and February 2022 and catches this season, the median of the distribution of SSBs used as input into harvest control rule (HCR) is 1'342'000 tonnes. The HCR aims at leaving at least 150'000 tonnes (Blim) of mature capelin at the time of spawning in March with 95% probability. Model projections show that with maximum catch of 869 600 tonnes during the fishing season 2021/2022, the HCR goal will be achieved.

Form 9h Issue 2 June 2021 Page 70 of 127

¹⁰⁶ https://www.hafogvatn.is/static/files/2022 2/fisheriesoverview icelandicwaters 2021.pdf

¹⁰⁷ https://www.hafogvatn.is/static/extras/images/lodnavetur2022 final1303548.pdf



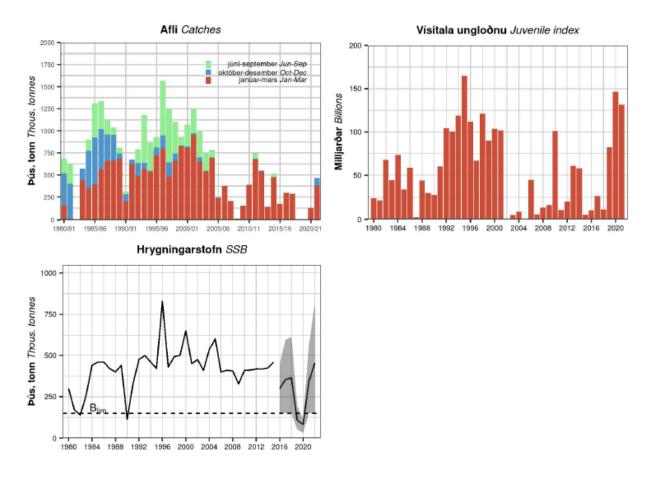


Figure 42. Catches, acoustic index for immatures from autumn surveys, and SSB at spawning time (with 90% confidence limits since 2016). The SSB value for 2016 and onwards is not directly comparable to historical values because it is based on different assumptions about natural mortality. Catches from the fishing year 2021/22 are obtained at publishing date and therefore not final.

Form 9h Issue 2 June 2021 Page 71 of 127



7.6 Update on consistency to the fundamental clauses of the RFM Fishery Standard

This section includes a brief update on changes in the fishery relevant to the fundamental clauses of the IRF Fishery Standard and a statement of continuing consistency (or not) to those fundamental clauses.

Section 1. Fisheries Management

7.6.1 Clause 1.1 Fisheries Management System and Plan for Stock Assessment, Research, Advice and **Harvest Controls**

- 1.1 Fisheries Management System and Plan for Stock Assessment, Research, Advice and Harvest Controls including:
 - The fisheries management system
 - The fisheries management plan

changes:

Summary of relevant The fisheries management consists of a network of organisations and agencies with a legal basis in terms of a suite of laws and regulations. The Ministry of Food, Agriculture and Fisheries has the ultimate responsibility, the Directorate of Fisheries is the executive body, the Coast Guard does control and surveillance and the MFRI is the scientific institution that provides advice to the Ministry. Internationally, ICES organize and approves assessment and management plan evaluation. The legal basis for the management is a suite of laws and regulations. Laws are given by the Parliament (Althingi), regulations are given by the Ministry.

> The main regulations are quota regulations of the catches in an ITQ system, technical regulations (gear standards, mesh sizes etc), area closures (permanent and temporary, including short term closures), landing obligations in authorized ports where the catches have to be weighed by authorized staff and a discard ban. There are rules for minimum landing size - smaller fish has to be landed but the fisher gets only a fraction of the payment). There are a range of special regulations for small coastal boats and regulation of tourist fishery (which also has quotas). Log books are compulsory, and recently, only electronic logbooks (or mobile phone apps) are accepted. The fishing year in Iceland runs from 1st September - 31st August.

> All catches have to be accounted against quotas, and there is an active marked or selling and buying quotas as needed. For most stocks, including saithe, quotas can be transferred between years and between species, within certain bounds.

> The management plan includes the measure noted above. It has a harvest rule for deriving the total quota from a stock assessment, updated ad endorsed by ICES in 2019. The plan includes reference points for biomass and exploitation rate. Such plans are generally developed by Iceland, mostly by the MFRI, and evaluated and endorsed by ICES.

References:

Please refer to the footnotes and references in the text above, the summary/background section and the Reference section at the end of this document.

Statement of continuing consistency to the IRF Fishery Standard

The fishery continues to remain consistent with the standard.

Form 9h Issue 2 June 2021 Page 72 of 127



7.6.2 Clause 1.2 Research and Assessment

1.2 Research and Assessment

changes:

Summary of relevant Saithe is regarded as a local Icelandic stock and assessed as such. The assessment is based on catches in numbers at age. The total amounts landed is provided by the Directorate according to the landings reported by landing sites There is a well-organized system for sampling of catches. In addition, data from the spring bottom trawl survey (amounts caught and biological sample) are used.

> The saithe is assessed with a forward-running separable statistical catch at age model, allowing changes in selectivity to occur in specified years. It has been used since a benchmark in 2010. It is fitted to commercial catch at age data and a survey index from the Icelandic bottom trawl survey in the spring. The code has been extended over the years, and is now labelled 'Muppet', but the method is largely unchanged. The assessment method was again examined and approved without changes by ICES in a benchmark process in 2019, and has remained unchanged since then. Saithe is known to be difficult to assess because of noisy and inconsistent data. Accordingly, there is some retrospective error and clustered residuals. Nevertheless, there is no doubt that the stock is in a good shape. In recent years, the stock has increased partly due to some strong year classes and partly to catches being well below the quotas. Parts of the remaining saithe quota is used for accounting for catches of other species, parts are transferred to next year, and some is just left unused.

The main results of this year's assessment are shown below.

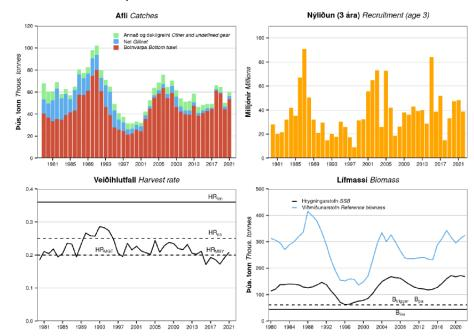


Figure 43. Main results of the 2022 assessment for saithe 108.

References:

Please refer to the footnotes and references in the text above, the summary/background section and the Reference section at the end of this document.

Statement of continuing consistency to the IRF Fishery Standard

The fishery continues to remain consistent with the standard.

Form 9h Issue 2 June 2021 Page 73 of 127

¹⁰⁸ https://www.hafogvatn.is/static/extras/images/03-saithe1325968.pdf



7.6.3 Clause 1.3 Stock under Consideration, Harvesting Policy and the Precautionary Approach

- 1.3 Stock under Consideration, Harvesting Policy and the Precautionary Approach including:
 - 1.3.1 The precautionary approach
 - 1.3.2 Management targets and limits
 - Harvesting rate and fishing mortality 1.3.2.1
 - 1.3.2.2 Stock biomass
 - 1.3.2.3 Stock biology and life-cycle (structure and resilience)

changes:

Summary of relevant The precautionary approach is implemented by applying a harvest rate of 0.20, which represents a HR leading to near MSY, and well below the range defined by precautionary reference points. These reference points, that are tabulated below, were established by ICES at the benchmark process in 2019 and adopted by Icelandic authorities. They have been slightly amended in 2021 to bring them in line with current ICES standards. This has not changed the relation of the reference points to the harvest rule, which remains unchanged.

Table 11. Precautionary and management reference points

Nálgun	Viðmiðunarmörk	Gildi	Grundvöllur
Framework	Reference point	Value	Basis
Aflaregla Management plan	MGT B _{trigger}	61 000 t	Вра
	HR _{MGT}	0.2	Aflaregla Management plan (ICES 2019)
Hámarksafrakstur MSY approach	HR _{MSY}	0.2	Slembireikningar Stochastic simulations (ICES 2019)
	MSY Btrigger	61 000 t	Hrygningarstofn sem er nåð í 95% tilfella í slembireikningum með veiðihlutfall = HR _{MSY} , B _{trigger} = 0 og enga sveiflujöfnun. Spawning stock reached in 95% of cases in stochastic simulations with harvest rate = HR _{msy} , B _{trigger} = 0 and no catch stabilizer.
Varúðarnálgun	B _{lim}	44 000 t	B _{pa} /1.4
Precautionary approach	Вра	61 000 t	B _{loss} er notað sem B _{po} þar sem veiðidánartala hefur aldrei verið há, né hefur hrygningarstofn minnkað mikið og ekkert samband er á milli nýliðunar og hrygningarstofns B _{loss} is used as B _{po} as fishing pressure has never been high for this stock, the spawning stock not depleted significantly, and no relationship is seen between spawning stock and recruitment
	HR _{lim}	0.36	Veiðihlutfall sem leiðir til þess að hrygningarstofn er yfir B _{lim} með 50% líkum Equilibrium HR which will maintain the stock above B _{lim} with a 50% probability
	HR _{pa}	0.25	Slembireikningar, það veiðihlutfall sem leiðir til þess að hrygningarstofn sé stærri en B _{lim} með 95% líkum með B _{trigger} = MSY B _{trigger} og enga sveiflujöfnun. Stochastic HCR evaluation, SSB 95% of the time over B _{lim} with B _{trigger} = MSY B _{trigger} and no catch stabilizer.

Management targets. The management plan has a target harvest rate (HR: TAC as fraction of biomass of fish 4 years and older) of 0.20 This HR leads to almost the maximum long-term yield. In line with ICES technical guidelines the MSY B_{trigger} is set as B_{pa}, the harvest rule prescribes a reduction in harvest rate if SSB goes below a Management Btrigger, that is equal to Bpa and MSY Btrigger of 61 000 tonnes.

Harvest rule

The present harvest rule was approved by ICES and adopted by Iceland in 2019. A similar rule has been in effect since 2013, and the revision in 2019 led only to a minor change (trigger biomass was reduced from 65 to 61 kt).

Form 9h Issue 2 June 2021 Page 74 of 127



1.3 Stock under Consideration, Harvesting Policy and the Precautionary Approach including:

- 1.3.1 The precautionary approach
- 1.3.2 Management targets and limits
 - Harvesting rate and fishing mortality 1.3.2.1
 - 1.3.2.2 Stock biomass
 - 1.3.2.3 Stock biology and life-cycle (structure and resilience)

The harvest rule as cited in the assessment report by ICES¹⁰⁹ is cited below:

Management plan for saithe

Advice basis	Management plan (MII, 2019).
Advice basis Management plan	The Icelandic Ministry of Food Agriculture and Fisheries has a management plan for Icelandic saithe (MII, 2019). The plan aims at providing long-term maximum sustainable yield and has been evaluated by ICES (ICES, 2019a) to be precautionary. According to the management plan, the TAC for the fishing year Y/Y+1 (1 September of year Y to 31 August of year Y+1) is calculated as follows: $ \begin{aligned} \text{If SSB}_Y &\geq \text{MGT B}_{\text{trigger}}: \\ &\qquad \text{TAC}_{Y/Y+1} = 0.5 \times 0.2 \text{ B}_{4+,Y} + 0.5 \times \text{TAC}_{Y-1/Y} \\ \text{If SSB}_Y &< \text{MGT B}_{\text{trigger}}: \\ &\qquad \text{TAC}_{Y/Y+1} = \frac{\text{SSB}_Y}{\text{MGT B}_{\text{trigger}}} \left\{ \left(1 - 0.5 \frac{\text{SSB}_Y}{\text{MGT B}_{\text{trigger}}} \right) 0.2 \text{B}_{4+,Y} + 0.5 \text{TAC}_{Y-1/Y} \right\} \end{aligned} $
	where $B_{4+,Y}$ is the biomass of saithe aged 4 and older in year Y, 0.2 equates to the HR_{mgt} , and MGT $B_{trigger}$ = 61 000 tonnes.
	Realized harvest rates can range from 0.14 to 0.29.

Further protective measures include area closures and rules for landing of undersized fish. Closed areas can be permanent, which are defined in regulations and remain unchanged from year to year, as well as temporary closures (normally for 2 weeks) of areas where undersized fish are caught. They are mostly directed at cod, but may have some protective effect on saithe as well. The management of temporary closures was moved from MFRI to the Directorate last year.

Changes since last year. The reference points were slightly amended in 2021, to bring them in line with the present ICES standards. The management plan was revised in 2019 and has not changed since then.

References:

Please refer to the footnotes and references in the text above, the summary/background section and the Reference section at the end of this document.

Statement of continuing consistency to the IRF Fishery Standard

The fishery continues to remain consistent with the standard.

Clause 1.4 External Scientific Review 7.6.4

1.4 External Scientific Review

changes:

Summary of relevant ICES is regarded as the relevant institution that provides external scientific review. Both the assessment method and the harvest rule (including reference points) were approved by ICES in a benchmark process in 2019. They have remained unchanged, except some minor adjustments to the reference points to bring them in line with recent developments in the ICES standards.

library.figshare.com/articles/report/Saithe Pollachius virens in Division 5 a Iceland grounds /19453652?backTo=/collections/ICES A dvice 2022/5796935

Form 9h Issue 2 June 2021 Page 75 of 127

¹⁰⁹ https://ices-



1.4 External Scientific Review

Normally, the assessment is conducted by the ICES North-Western Working Group (NWWG), where stakeholder nations participate. In 2020, because of the ongoing Covid 19 epidemic, MFRI made its own assessment and the advice was made by MFRI. In 2021, the normal procedure was resumed.

Iceland has broad international scientific cooperation through organisations such as the Northeast Atlantic Fisheries Commission (NEAFC)¹¹⁰, the Northwest Atlantic Fisheries Organization (NAFO)¹¹¹, and the North Atlantic Marine Mammal Commission (NAMMCO)¹¹². Icelandic scientists have been involved in many international projects arranged by these organizations and in co-operative projects with research institutes and universities.

Saithe is regarded as a domestic Icelandic stock.

References:

Please refer to the footnotes and references in the text above, the summary/background section and the Reference section at the end of this document.

Statement of continuing consistency to the IRF Fishery Standard

The fishery continues to remain consistent with the standard.

7.6.5 Clause 1.5 Advice and Decisions on TAC

1.5 Advice and Decisions on TAC

changes:

Summary of relevant Stock assessment and advice, including advice on harvest rules, TACs and reference points is provided by ICES. The process involves all relevant nations and the advice is for all areas. The advice is published on the MFRI website once it is ready 113. Normally, the MFRI advice follows the ICES advice. The Minister of Fisheries and Agriculture decides on the TAC of the saithe stock for each fishing year (Sept -Aug) in accordance to law (Fisheries Management Act 116), based on HCR and the advice mentioned above. Formally, the minister has the authority to deviate from the advice, does not happen in practise.

> The Icelandic saithe stock is a local stock confined to Icelandic waters, and is managed by Iceland alone.

References:

Please refer to the footnotes and references in the text above, the summary/background section and the <u>Reference section</u> at the end of this document.

Statement of continuing consistency to the IRF Fishery Standard

The fishery continues to remain consistent with the standard.

Form 9h Issue 2 June 2021 Page 76 of 127

¹¹⁰ http://www.neafc.org/

http://www.nafo.int/ 111

¹¹² http://www.nammco.no/

¹¹³ https://www.hafogvatn.is/static/extras/images/03-saithe1259383.pdf



Section 2. Compliance and Monitoring

7.6.6 Clause 2.1 Implementation, Compliance, Monitoring, Surveillance and Control

2.1 Implementation, Compliance, Monitoring, Surveillance and Control

Summary of relevant changes:

of The Icelandic Directorate of Fisheries, or Fiskistofa¹¹⁴, is an independent administrative body responsible to the Fisheries Minister, in charge of the day to day implementation of the Act on Fisheries Management and related legislation, for day-to-day management of fisheries and for supervising the enforcement of fisheries management rules.

The Icelandic Coast Guard¹¹⁵ is responsible for control at sea, both of the catches and the quality of the vessels. It performs sea and air patrols of Iceland's 200-mile exclusive economic zone and 12-mile territorial waters, and monitoring of fishing within the zone in consultation with the Marine and Freshwater Research Institute and Ministry of Industries and Innovation. The Coast Guard operates the Icelandic Maritime Traffic Service within its operations centre which has a key role in ensuring safety at sea, but can also take action if the behaviour of a fishing vessels is unusual.

The Fisheries Management Act sets out penalties for the violation of its provisions, or rules adopted by virtue of it, which are provided in detail in the Act Concerning the Treatment of Commercial Marine Fish Stocks (Act No. 57 1996¹¹⁶). Provisions of the Act on a Special Fee for Illegal Marine Catch¹¹⁷ are also applied as appropriate. Penalties range from the issue of reprimands by the Directorate of Fisheries and the suspension of commercial fishing permits to fines and, in cases of serious or repeated deliberate violation, imprisonment for up to six years (Article 24 and 25 of Act No. 116/2006).

Summary of relevant updates in 2022

Temporary/sudden closures (generally 2 weeks triggered by high juvenile abundance on fishing grounds) are announced by the Coastguard on VHF radio on a specified wavelength and on the radio before the news and weather. They are also published on the MFRI website. The short-term closure monitoring (and issuing of) was transferred to Fiskistofa in the fall of 2020. Some regulation regarding the short-term closures was also changed in 2020, whereby the trigger size limit was increased for cod, which led to significant decrease in the number of closures. An updated table as provided by the management authorities (MFRI and Fiskistofa) is shown below.

Table 12. Short term closures in Iceland for the years 2018-2022.

Year	Species	Number of closures
2018	Cod	90
2018	Saithe	4
2018	Shrimp	2
2018	Haddock	1
2019	Cod	50
2019	Haddock	1
2020	Cod	9
2020	Haddock	1

Form 9h Issue 2 June 2021 Page 77 of 127

¹¹⁴ https://www.fiskistofa.is/umfiskistofu/

¹¹⁵_http://www.lhg.is/english

¹¹⁶ https://www.althingi.is/lagas/149a/1996057.html

¹¹⁷ https://www.althingi.is/lagas/149a/1992037.html



2.1 Implementation, Compliance, Monitoring, Surveillance and Control

2020	Greenland halibut	1
2021	Sea cucumber	2
2021	Cod	3
2021	Haddock	1
2022	Cod	2
2022	Haddock	2
2022	Sea cucumber (quota	1
	finished)	

Directorate Inspections at Sea

Days spent by Fisheries Directorate inspectors at sea inspecting vessels is shown in Table 8. The number has remained consistent with previous years.

Enforcement by Fiskistofa

The Directorate of Fisheries monitors compliance with laws and regulations which apply to fishing, handling of commercial stocks and treatment catch. In many cases, the Directorate of Fisheries is intended to respond to violations of laws and regulations through the application of administrative sanctions. Sanctions are intended to have a protective effect to reduce or prevent further violations. The main resources available to the Directorate of Fisheries for violations are reprimands and revocation of a fishing license. Alleged violations can also be prosecuted by the police and in some cases it is the only available remedy to respond to violations. Then the Directorate of Fisheries can in individual cases, deprive individuals of a fishing license to enforce law enforcement and rules. The most recent violations detected by Fiskistofa are shown below.

Table 13. Fiskistofa suspected violations in 2020 and 2021. Source: Fiskistofa 2020¹¹⁸ and 2021 Annual Report¹¹⁹. Note, the information between 2020 and 2021 is not directly comparable, and offenses of a similar nature may have been combined into one case.

similar nature may have been combined into one case.		
Suspected violation	2020	2021
Suspected violation	No.	No.
Veiðar án leyfis / Fishing without a permit	14	1
Brottkast / offences	11	70
Vigtun afla / weighing of catch	24	2
par af vigtun vigtarleyfishafa / of which the weighing by the weighing licensee	9	3
Framhjálöndun / landing	6	1
Afladagbók / logbook	40	91
Vanskil afladagbókar / submitting logbook late	470	91
Veiðar án aflaheimilda / Fishing with insufficient catch quotas	6	1
Mál vegna umframafla / Cases due to excess catch * mostly daily allowance in coastal vessels	1321	1456
Lax og silungsveiði / salmon and trout fishing	24	13
Undirmálsfiskur / bottom fish fishing	4	11
Röng tilgreining tegunda / Incorrect identification of species	3	3

¹¹⁸ https://www.fiskistofa.is/media/arsskyrslur/Arsskyrsla Fiskistofu 2020.pdf

Form 9h Issue 2 June 2021 Page 78 of 127

¹¹⁹ https://www.fiskistofa.is/media/arsskyrslur/arsskyrsla-2021.pdf



2.1 Implementation, Compliance, Monitoring, Surveillance and Control

Grásleppuveiðar / Lumpsucker fishing		2
Strandveiðar / coastal fishing	42	2
Annað s.s. tilkynningarskylda, löggilding vigtarmanns, vigtun án löggilts vigtarmanns, ónákvæmni við áætlun afla og hindrun eftirlits. / Other s.s. notification obligation, certification of the weigher, weighing without a certified weigher, inaccuracy in the catch plan and obstruction of control.	14	16

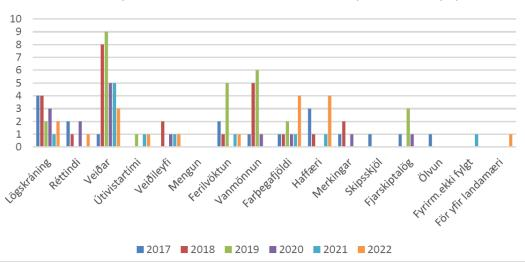
Enforcement by the Icelandic Coast Guard

During the remote audit in October 2022 the ICG reported that surveillance in 2020 and 2021 and 2022 was challenging due to the COVID 19 pandemic. By beginning of March 2020, severe restrictions on direct interactions between people were imposed. This restricted surveillance possibilities on board vessels for Maritime Surveillance and Control agency such as the Icelandic Coast Guard. All restrictions were lifted by February 25th 2022.

In spite of the Coast Guard efforts the pandemic has had its impact. Fewer inspections and boardings of vessels resulted in less measuring of fish, which was reflected in fewer Short Time Closures in 2020 and 2021 and 2022 (see Table 7) and none based on Fisheries inspections by ICG. Instead of regular boardings the ICS used more surveillance drones, in partnership with Fiskistofa. Trials with a bigger drone from EMSA (type Schiebel S 100 Camcopter, Figure below) proved to be a lesson for future use of larger drones operating from a vessel. The trials with the EMSA drone tied up, in part, the activities of the vessels which can in part explain fewer boardings. However, the drones are an extension of the vessel and information is used to inspect vessels more selectively than doing random checks. In the summer of 2022 the ICG recorded several incidents of inspections after anomalies were spotted by the drone crews.

In terms of overall infringements, 11 reports of apparent infringements were reported in 2022, noting however that not all reports are due to fishing infringements and one report can include more than one type of Apparent Infringement. The types of apparent infringement in 2022, included: Lögskráningar /Crew registry, Réttindi /License, Veiðar /Fisheries, Veiðileyfi /Fishing permit, Ferilvöktun /Vessel monitoring, Farþegafjöldi /Passengers, Haffæri /Sea worthiness and a new addition För yfir landamæri /Border Control. These are shown below (until the 1st September 2022) compared to historical data up to 2017.





Form 9h Issue 2 June 2021 Page 79 of 127



2.1 Implementation, Compliance, Monitoring, Surveillance and Control Figure 44. Overview of ICG infringement reports in 2017- (1st September) 2022. Source: provided by the ICG on the 8th of November 2022. For 2022, infringements on Passenger and Sea Worthiness are most common 4 each, Fishing is next with 3 Apparent Infringements. No apparent infringement were reported in 2022 in the following categories; Mengun /Pollution, Vanmönnun /Manning, Merkingar /Markings, Skipsskjöl /Ships documents, Fjarskiptalög /Communications, Fyrirm.ekki fylgt /Instructions not obeyed or Ölvun /intoxication. References: Please refer to the footnotes and references in the text above, the summary/background section and the Reference section at the end of this document. Statement of continuing consistency to the IRF Fishery The fishery continues to remain consistent with the standard.

7.6.7 Clause 2.2 Concordance between actual Catch and allowable Catch

2.2 Concordance between actual Catch and allowable Catch

Summary of relevant | Context changes:

Standard

Catches and landings in Iceland are monitored and recorded in a number of complementary ways. Logbooks, either electronic (e-logs) or standard paper based, depending on the vessel, record landings at sea and these are verified and standardised through physical weighing at accredited weigh stations in landings ports throughout Iceland. Logbooks are compulsory as required by Regulation No.746/2016¹²⁰. These must be electronic (e-logs). Small vessels used to use paper logbooks until late 2020 when regulation 298/2020¹²¹ implemented the use of an electronic app. The App also called Afladagbókina or catch diary¹²² ¹²³ automatically records the location of the boat during fishing and the captains then records the catch, its condition and bycatch. Catch data must be entered on the e-log using a Fisheries Directorate-approved programme and all changes to entries must be visible and traceable. It is prohibited to start a fishing trip without a logbook on board. Vessel masters are required to record the following information in their logbooks:

- Ship name, ship registration number and call sign.
- Fishing gear, type and size.
- Location determination (latitude and longitude) and time when fishing gear is placed in the sea.
- Catch by quantity and species.
- Harvesting.
- Landing.
- Seabirds bycatch by species and species.
- Marine mammals' bycatch by number and species.

Landings must be weighed within 2 hours of landing by an official weigher using calibrated scales. Following allowances for ice the official weight is forwarded to the Directorate where it is compared

Form 9h Issue 2 June 2021 Page 80 of 127

¹²⁰ https://www.stjornartidindi.is/Advert.aspx?RecordID=42a16a67-60a7-4ae7-ad7c-0f53fc254654

¹²¹ https://www.reglugerd.is/reglugerdir/eftir-raduneytum/atvinnuvega--og-nyskopunarraduneyti/nr/21887

 $[\]frac{122}{\text{http:}//\text{www.fiskistofa}}. is/\text{umfiskistofu/frettir/afladagbokin-smaforrit-fyrir-rafraena-skraningu-afla}$

¹²³ https://www.mbl.is/200milur/frettir/2020/08/31/oll aflaskraning rafraen fra og med morgundeginum/



2.2 | Concordance between actual Catch and allowable Catch

with the relevant e-logbook entry before an appropriate deduction is made to that vessels remaining quota. The officially weighed catches are the official catch of record with e-log information being used as a secondary source to ensure accuracy. If a vessel does not have sufficient quota to cover it has a number of options available to it such as renting in additional quota or transferring quota between species; however, the landings must be fully covered within 3 working days as required by law (Act No. 57/1996). In Iceland, the time restrictions attached to landing, recording and rationalising catch and quota mean that while the system is not real time it is very close (circa. 24 hours)54.

2022 updates

The Minister of Fisheries and Agriculture decides on the TAC of the saithe stock for each fishing year (Sept -Aug) in accordance to law (Fisheries Management Act 116), based on HCR and the advice mentioned below. Before catch is allocated, proportions of the TAC of some species is removed for various reasons such as for the coastal fisheries which any small boat in possession of a licence may access, for research purposes or for chartered angling vessels.

The saithe quota has increased in the last 5 years as the stock biomass has increased. This Increase in quota has not led to increased catches. In the last 3 fishing years, the catches have been well below the quota (Figure 12). Accordingly, an increasing fraction of the quota is not utilized. Some is used to cover landings of other species (Figure 13), some is just unused.

References:

Please refer to the footnotes and references in the text above, the summary/background section and the <u>Reference section</u> at the end of this document.

Statement of continuing consistency to the IRF Fishery Standard

The fishery continues to remain consistent with the standard.

Clause 2.3 Monitoring and Control 7.6.8

2.3 Monitoring and Control including:

- Vessel registration and catch quotas 2.3.1
- 2.3.2 Fishing vessel monitoring and control systems
- 2.3.3 Catches are subtracted from relevant quotas
- 2.3.4 Rules are enforced
- 2.3.5 Analysis is carried out

Summary of relevant | Context changes:

Commercial vessels participating in the fishery require a permit issued by the Fisheries Directorate. This is a requirement of the Fisheries Management Act No.116/2006. These permits represent the initial legal requirement without which a vessel may not obtain the quota necessary to fish for Icelandic quota stocks. Quotas conform to the overall decision on TAC, through the individual vessel quota share and other allocations. The headline TAC for a species is determined first and all subsequent allocations are in effect subdivisions of that figure. As a result, the allocated catch quotas for a species (when quotas are initially allocated) are assigned in such a way that the combined guotas for that species conform to the currently effective decision on TAC.

Form 9h Issue 2 June 2021 Page 81 of 127



2.3 Monitoring and Control including:

- 2.3.1 Vessel registration and catch quotas
- 2.3.2 Fishing vessel monitoring and control systems
- 2.3.3 Catches are subtracted from relevant quotas
- 2.3.4 Rules are enforced
- 2.3.5 Analysis is carried out

Catches by vessel are monitored and recorded in near real-time in a central database maintained by the Fisheries Directorate¹²⁴. The official weight of the catch is subtracted from that vessels individual quota share for a particular species. The catch quota of each vessel or vessel group for each fish species and fishing year is available on the Fisheries Directorate website. For each vessel the information available for each species is:

- 1. Allocated quota (initial allocation of quota from the overall TAC based on no. of shares)
- **2.** Compensations (quota gained/lost through compensations)
- 3. Quota transferred from the previous year (this may be a negative balance)
- **4.** Quota transferred between vessels (a negative balance indicates an outward transfer of quota (i.e. quota transferred to other vessels) while a positive balance indicates an inward transfer of quota (i.e. quota gained from other vessels)
- **5.** Allowed catch (the sum of 1 to 4 above)
- **6.** Catch (vessels landings in the season to date of that species)
- 7. Balance (Allowed catch Catch)
- 8. Overfished

Specific data on each Icelandic quota species, its allocation to ITQ holders, transfer information, balances and catches to date is available at http://www.fiskistofa.is/english/quotas-and-catches/quota-status-and-catches-of-species-by-vessel/aflastodulisti.jsp?lang=en. Registered catches are based on information from ports of landing and information on catches exported unprocessed. The catch statistics are published, subject to change, once they have been compared to submitted logbooks and reports from buyers, and are available on the Fisheries Directorate website. Accordingly, information on the size and composition of the fleet of fishing vessels is available and documented, and the catch quota of each vessel or vessel group, along with the fishing year is recorded in the official central database (GAFL) in a transparent manner and is publicly accessible.

The Icelandic Coast Guard, working closely with the Fisheries Directorate, administers an integrated monitoring, control and surveillance system which covers the activities of Icelandic and foreign fishing vessels, using VMS for all Icelandic vessels and for all foreign vessels. Fishing gear is subject to inspection, as well as the composition of the catch and its handling onboard the fishing vessels. At-sea inspections are undertaken during boardings by the Coast Guard and on fishing trips accompanied by the inspectors of the Fisheries Directorate. The Coast Guard undertakes unannounced inspections at sea and check logbooks during these boardings. Fisheries Directorate inspectors also make unannounced checks of logbooks during port inspections. The Coast Guard uses several different but complementary electronic vessel monitoring systems including satellite-based

Form 9h Issue 2 June 2021 Page 82 of 127

¹²⁴ http://www.fiskistofa.is/veidar/aflaheimildir/aflahlutdeildalisti/



2.3 Monitoring and Control including:

- 2.3.1 Vessel registration and catch quotas
- 2.3.2 Fishing vessel monitoring and control systems
- 2.3.3 Catches are subtracted from relevant quotas
- 2.3.4 Rules are enforced
- 2.3.5 Analysis is carried out

systems comprising VMS and use of satellite imagery, the monitoring of coastal activity through a dedicated land-based very high frequency (VHF) system and the use of the Automatic Identification System (AIS), and more recently drones.

Deviations and flexibility measures

Data related to landings are processed in the Directorate's database and catches are subtracted from vessels' quotas. The system is designed such that reports are received in near real-time so that the Directorate can act quickly if vessels are approaching the end of their quotas. In addition, vessels are aware or can easily check online their current quota status for a particular species. Deviations where they occur can sometimes be rectified using the flexibility within the system (e.g. by using interannual, inter-vessel or inter-species transfers to cover catches of a species for which the vessel did not already have quota, or by purchase of additional quota if possible). Excess catches which are not corrected using these flexibility measures can result in a revocation of fishing licenses and fines¹²⁵.

In addition to the landing, weighing and registration system for catches, export documentation provides an independent comparative check on catch quantities. Analysis of catches includes the comparison of reported catches with the amount of sold or exported products to verify independently that reported landings aligned accurately with those reported. If comparison reveals discrepancies in reported and actual landings received from quayside weighing by registered weighers corrective action is taken as appropriate and Fiskistofa can send inspectors to verify for issues.

Updates for 2022

In late 2021 Fiskistofa reported that a new data department has been created to allow for further data analysis relating to catch recording and day to day implementation of management measures, ultimately to improve the ability to detect discrepancies and enforce regulations.

Aside from the above, the monitoring and control systems remain largely unchanged since the previous surveillance. The only other update for 2022 relates to the progress to address the minor non-conformance raised against Clause 2.3.2.4.

Non-conformance #1 (Clause 2.3.2.4: Minor Non-conformance). Although required by legislation, there is some evidence of non-reporting/under-reporting of seabirds and marine mammals bycatch such that the Assessment Team cannot be fully confident that catch amounts by species and fishing area (of marine mammals and seabirds) are estimated and continually recorded in fishing logbooks.

Form 9h Issue 2 June 2021 Page 83 of 127

¹²⁵ http://www.fiskistofa.is/fiskveidistjorn/stjornfiskveida/#Vidurlog



2.3 Monitoring and Control including:

- 2.3.1 Vessel registration and catch quotas
- 2.3.2 Fishing vessel monitoring and control systems
- 2.3.3 Catches are subtracted from relevant quotas
- 2.3.4 Rules are enforced
- 2.3.5 Analysis is carried out

One important development in terms of corrective action is the development and use of an app to facilitate catch and bycatch recording in smaller vessels. Fiskistofa, the MFRI and the Client group representative confirmed that starting in September 2020, smaller Icelandic vessels are required to log their catches in a phone/tablet app (essentially an e-logbook) which contains information on catch and bycatch, including that of marine mammals and seabirds. This follows regulation 298/2020¹²⁶. The App also called Afladagbókina or catch diary¹²⁷ ¹²⁸ automatically records the location of the boat during fishing and the captains then records the catch, its condition and by-catch, in a very simple way. The app replaces paper logbooks in the small boat sector, with an electronic catch recording system. Updates from 2021 (previous surveillance audit) and 2022 (current surveillance audit are provided below for full context:

2021 Updates. In November 2021, the system continued to be used in the small vessel sector and catch with bycatch data being collected by Fiskistofa and sent to MFRI for management purposes. MFRI staff reported that data from the App is in the process of being made available to the MFRI through MFRI/Firskistofa IT staff collaboration. Fiskistofa also reported as part of the 2nd surveillance audit that since the beginning of the App's implementation it has been mandatory to register all catch and bycatch according to regulation 298/2020 and the data is being received by the authorities. Their inspectors have been busy training fishermen and captains at the quaysides during landing, and their helpline was quite busy in the beginning of the coastal fleet season. Also, one physical meeting was held in Akranes with coastal fishermen. A tutorial video on the use of the App was also published on the Fiskistofa website https://www.fiskistofa.is/ymsaruppl/tilkynningar/afladagbokarapp-myndband and on the Fiskistofa Facebook site https://www.fiskistofa.is/ymsaruppl/tilkynningar/afladagbokarapp-myndband in catch records and to allow better traceability across the supply chain. This traceability component is currently subject to further development.

2022 Updates. The App is no longer operated/managed by Fiskistofa. The companies Aflarinn, Trackwell and Fontos are now operating the small vessels App. Fiskistofa noted during the October 2022 on site meeting that this data is being sent to the MFRI. However, the MFRI stated that although work is ongoing to getting access to that data stream, staff in charge of bycatch analysis (i.e. Dr Guðjón Már Sigurðsson) does not yet have access to the data from the App. All in all, since implementation of the App it is not clear if bycatch information a) is being collected by the fleet and b) received by the relevant science authorities in charge of data analysis.

Status: Open, Corrective Actions in place to be reviewed annually in subsequent audits. **Progress is** deemed to be behind schedule and a revised corrective action has been requested from the Client.

Form 9h Issue 2 June 2021 Page 84 of 127

¹²⁶ https://www.reglugerd.is/reglugerdir/eftir-raduneytum/atvinnuvega--og-nyskopunarraduneyti/nr/21887

¹²⁷ http://www.fiskistofa.is/umfiskistofu/frettir/afladagbokin-smaforrit-fyrir-rafraena-skraningu-afla

¹²⁸ https://www.mbl.is/200milur/frettir/2020/08/31/oll aflaskraning rafraen fra og med morgundeginum/

¹²⁹ https://www.facebook.com/Fiskistofa-1151844504903713/videos/304666984614930/



2.3	2.3.1 2.3.2				
	2.3.3		are subtracted from relevant quotas		
	2.3.4		e enforced		
	2.3.5	Analysis	is carried out		
			A corrective action plan against this non-conformance has been provided under the <u>Non Conformances and Corrective Action Section</u> of this report. Please refer to it for further detail on the non-conformance, the corrective action plan and the corrective evidence supplied during this audit.		
Refe	References: Please refer to the footnotes and references in the text above, the <u>summary/background section</u> the <u>Reference section</u> at the end of this document.				
Statement of continuing consistency T			ng consistency The fishery continues to remain consistent with the standard but please note the		
to th	to the IRF Fishery Standard open non conformance detailed above.				

Form 9h Issue 2 June 2021 Page 85 of 127



Section 3. Ecosystem considerations

Clause 3.1 Guiding Principle 7.6.9

3.1 Guiding Principle

changes:

Summary of relevant | Associated species catch and bycatch to the fishery

The Icelandic groundfish fishery is multispecies in nature with vessels simultaneously targeting numerous species. With regards to catches, most commercially fished species in Iceland are now part of the ITQ system. Discarding is prohibited and comparison between observer measured catch compositions and self-reporting by fishers ensures that a high level of compliance with the ban on discarding is maintained. The species listed in the background section of this report are those that were identified during the re-assessment¹³⁰. In summary we can determine that the saithe fishery continues not to have negative effects on any of the listed species, with the exception of spotted wolffish, itself the subject of an active non-conformance and corrective action. The status of bycatch and associated species has been detailed in Table 10.

Endangered, Threatened and Protected (ETP) and vulnerable species interactions

The MFRI has not provided any further bycatch data for marine mammals and seabirds. The latest data from 2016 to 2019 was provided at the previous surveillance. However, observed bycatch by onboard inspectors and in surveys in 2020 was reported in the 2021 ICES Working Group on Bycatch (WGBYC) report¹³¹. From the ICES 2021 WGBYC report the authors reported:" In 2020 highest bycatch levels were reported for common eider (105), black guillemots (82) and common guillemots (39). Harbour porpoise was the largest proportion of cetacean bycatches in 2019 and 2020 (21 and 23 respectively).".

As part of the 2022 ICES WGBYC report¹³² the authors reported:" In the Iceland Sea Ecoregion in 2021, 134 days at sea were monitored in nets and 480 days in bottom trawls. All monitoring was performed by at-sea observers. Ten bird species were recorded in nets, including 3 black guillemots (Cepphus grille), 1 long-tailed duck (Clangula hyemalis), 4 northern fulmars (Fulmarus glacialis), 1 red-throated diver (Gavia stellata), 1 northern gannet (Morus bassanus), 2 European shags (Phalacrocorax aristotelis), 2 cormorants (Phalacrocorax carbo), 3 common eiders (Somateria mollissima), 277 guillemots (Uria aalge) and 1 Brünnich's guillemot (Uria lomvia). 36 harbour porpoises, 2 grey seals , 2 harp seals (Pagophilus groenlandicus), 2 white-beaked dolphins (Lagenorhynchus albirostris) and 7 harbour seals were reported in nets. For bottom trawlers bycatch was reported for one bird species, with 2 Uria aalge bycaught. Additional monitoring data with atsea observers with no bycatch incidence was reported for dredges (9 days), longlines (2 days), surrounding nets (11 days) and traps (6 days). Bycatch of several species of fish were reported in the ecoregion from 4 different taxa, including Etmopterus spinax and Chimaera monstrosa captured in bottom trawls.

Relevant updates for species for which data is available is provided below. All the species below were identified and analyzed as vulnerable or ETP species in the full assessment that resulted in the current

Form 9h Issue 2 June 2021 Page 86 of 127

¹³⁰ https://www.responsiblefisheries.is/media/1/icelandic-saithe-re-assessment-report-final-03-feb-2020.pdf

ICES (2021): Working Group on Bycatch of Protected Species (WGBYC). ICES Scientific Reports. Report. https://doi.org/10.17895/ices.pub.9256 https://ices-

library.figshare.com/articles/report/Working Group on Bycatch of protected Species/18621773

⁽WGBYC). ICES Scientific ICES (2022): Working Group on Bycatch of Protected Species Reports. Report. https://doi.org/10.17895/ices.pub.21602322.v1



certificate for this fishery (see relevant audit report at https://www.responsiblefisheries.is/certification/certified-fisheries).

Harbour Porpoises (*Phocoena phocoena*)

Harbour porpoises are classified as Least Concern in the IUCN Red List¹³³ (population trend unknown, last assessed in 2020). They are also classified as Least Concern in the Icelandic National Redlist (based on a 2016 assessment)¹³⁴. Annual estimates of harbour porpoise by-catch have decreased in recent years as gillnet effort has decreased, from a high of 7,300 animals in 2003 to about 1600 animals in 2009–2013¹³⁵ and down to about 750 animals in 2014-2015.

Results based on close kin mark recapture genetics indicates that the population has increased substantially in recent years. 136

The 2019 Report of the NAMMCO Scientific Committee Working Group on Harbour Porpoise (19-22 March 2019)¹³⁷ reported the following about the Icelandic harbour porpoise population. After reviewing the assessment and noting the recent decline in bycatch, the WG agreed that there was no specific cause for concern for harbour porpoises in Iceland. However, they also concluded that the lack of time and expertise meant they were not in a position to provide management advice on sustainable removals.

In 2022 the same group provided the following update ¹³⁸:" Sigurdsson indicated that a population estimate of harbour porpoise in Iceland waters was available from an aerial survey conducted in 2007, but noted that the survey was incomplete and the abundance estimate obtained then was probably an underestimate. Sigurdsson informed the WG about plans to conduct an aerial survey in July 2023 to obtain updated abundance estimates for harbour porpoise in Iceland. The group commanded the planning of such a survey. Given that abundance estimates from the NASS surveys may not be usable for harbour porpoise in Iceland, the group agreed that the 2023 abundance estimate be the one used in the future Icelandic assessment.

Sigurdsson indicated that previous work using close kin Mark-Recapture genetics and presented at the 2018 NAMMCO/IMR International Workshop on harbour porpoise indicated that the Icelandic population was increasing. Sigurdsson informed the WG that around 500 animals were by-caught annually in the Icelandic lumpsucker fishery and 1500-2000 in the cod fishery, noting that by-catch levels were much higher in the past. Sigurdsson informed the WG that Iceland was also conducting isotopic work and investigating the diet of harbour porpoise using samples from by-caught and stranded animals. Life history parameters and age distribution histograms are possible to infer from these samples. The group recommended that an assessment for Iceland be made when the new abundance estimate becomes available.

Sigurdsson informed the WG of the by-catch time series available in Iceland, including some back calculated by-catch estimates, and presented at the international harbour porpoise workshop in

Form 9h Issue 2 June 2021 Page 87 of 127

¹³³ https://www.iucnredlist.org/species/17027/50369903

¹³⁴ https://www.ni.is/node/27406

¹³⁵ Pálsson ÓK, Gunnlaugsson Th, and Ólafsdóttir D. 2015. By-catch of seabirds and marine mammals in Icelandic Fisheries. Marine Research no 178. https://www.hafogvatn.is/static/research/files/fjolrit-178pdf

¹³⁶ North Atlantic Marine Mammal Commission and the Norwegian Institute of Marine Research. (2019). Report of Joint IMR/NAMMCO International Workshop on the Status of Harbour Porpoises in the North Atlantic. Tromsø, Norway. https://nammco.no/wp-content/uploads/2020/03/final-report hpws 2018 rev2020.pdf

¹³⁷ NAMMCO (2019). Report of the NAMMCO Scientific Committee Working Group on Harbour Porpoise, 19-22 March, Copenhagen, Denmark. https://nammco.no/wp-content/uploads/2019/02/final-report hpwg-2019.pdf

¹³⁸ NAMMCO-North Atlantic Marine Mammal Commission (2022). Report of the Scientific Committee Working Group on Harbour Porpoise. November 2022, Oslo, Norway. https://nammco.no/wp-content/uploads/2023/01/final-report-hpwg-2022 with-exsum.pdf



2018. As in the case of Norway, the group recommended Iceland to generate the best back-calculated bycatch estimates (i.e., generate a time series going back to the beginning of the fishery) for the upcoming Icelandic assessment, planned for 2024."

Harbour seals

The MFRI 2021 advice for harbour seals¹³⁹ indicates that the 2020 harbour seal census resulted in a population estimated of 10,319 animals (95% confidence intervals: 6,733-13,906). The current population estimate is 69% lower than the first abundance estimate from 1980 and the estimate is 14% under the management objective of 12 thous. Animals (Hafrannsóknastofnun 2021). In 2019, new regulation regarding seal hunting in Iceland was enacted (Atvinnuveganýsköpunarráðuneytið 2019). All seal hunting is banned, but it is possible to obtain an exemption for traditional hunt. It is also forbidden to sell Icelandic seal products. Bycatch in gillnets is probably the highest mortality risk for harbour seals in Iceland currently. Limited data are available on seal bycatch, but data collected by on-board observers of the Directorate of Fisheries, and in the MFRI gillnet survey, indicate that on average, 1389 (coefficient of variation, CV=35) harbour seals have been bycaught annually in the lumpfish fishery between 2014 and 2018. Bycatch in cod gillnet fishery and bottom trawls is less common and more uncertainty associated with the bycatch estimates in those fisheries. Between 2014 and 2018, it has been estimated that annually, 15 harbour seals were bycaught in cod gillnet fisheries (CV=102) and 17 harbour seals in bottom trawls (CV=100) (Hafrannsóknastofnun, 2019). Negative effects from the cod gillnet fisheries (and associated fisheries that land fish in those nets) are considered to be very limited.

Other marine mammals

The MFRI confirmed that no interaction with Blue whales and Northern right whales recorded in recent years.

There are no further updates from NAMMCO or the MFRI in relation to other marine mammal species (i.e. seals), aside from what we reported in the previous surveillance report.

Pingers testing

After unsuccessful trials with banana pingers and PALs in 2016-2018, PALs with a modified signal were tested in the Icelandic cod gillnet fishery in 2020. These PALs had a signal developed to emulate the signal of an out of production pinger, the Dukane 1000. The random wide-band sweep characteristic of the original PAL was maintained. Signal peaks are at 10, 50, 70 and 130kHz with a source level of 157dB. This signal is aimed at deterring porpoise rather than communicating with them as in the original PALs. The device was tested over two weeks, where over 3000 50m nets were hauled. Half of the net sets were equipped with the devices, while the other half acted as control. A total of 15 marine mammals were caught in the trial, 14 harbour porpoises and one harbour seal. Significant difference in the number of harbour porpoises was observed between the two treatments (t = 3.78, p = 0.00017), as all 14 of the harbour porpoises were caught in the control sets, while none were caught in the PAL equipped sets. The single harbour seal bycaught was caught in a PAL equipped set. These results suggest that this configuration of the PAL might be effective in reducing harbour porpoise bycatch in Icelandic waters. There have been no further updates since then.

Sharks

Form 9h Issue 2 June 2021 Page 88 of 127

¹³⁹ https://www.hafogvatn.is/static/extras/images/radgjof-landselur20201286028.pdf



Generally speaking, landed catches of sharks remain quite small. Some catch of leaf scale gulper sharks has been recorded, last in 2016. Survey trends are presented below from MFRI data. Grey skate (*Dipturus flossada / batis*) survey abundance is variable but has been on average relatively stable in recent years. The MFRI spring survey caught 56 t in 2019, 43 t in 2020, 32 t in 2021 and 69 t in 2022. Fishery landed catch of Grey skate was 160 t in 2020 and 158 t in 2021. Landed catch of dogfish (*Squalus acanthias*) was 1 t in 2019 and 3 t in 2020, and 0.9 t in 2021. Survey trends are very sporadic. No Greenland sharks (*Somniosus microcephalus*) were caught in the 2020-2022 surveys. Around 16 tonnes of them were landed in both 2020 and 2021. Around 3.6t of porbeagle (*Lamna nasus*) were landed in 2020 and 2.3t in 2021. Porbeagles are rarely caught in surveys, but two were caught in the autumn survey in 2021. No records of basking sharks are available in catch or surveys. Few have been recorded by onboard inspectors, last one in 2005.

Trawl effort spatial extent

The ICES 2022 Icelandic ecosystem overview report¹⁴⁰ indicates that the main abrasive pressure in the Icelandic Waters ecoregion is caused by mobile bottom-fishing gears (targeting fish, shrimp, and Norway lobster *Nephrops norvegicus*). Within the ecoregion, abrasion caused by bottom trawls has been shown to impact fragile three-dimensional biogenic habitats in particular (e.g. sponge aggregations, coral gardens, and coral reefs), with impacts happening mainly in deeper waters (> 200 m). Effects of bottom trawling on soft substrates in shallow waters have been shown to be minor. Other impacts involve overturning boulders, scouring the seabed, and direct removal of and/or damage to epifaunal organisms.

The total fishing effort by bottom trawls targeting fish and shrimp has decreased by around 40% in 2000–2014; in the same period the Nephrops trawling effort remained at the same level. The decrease in fishing effort varied locally, with decreases mainly being noted on the southern shelf (Subarea 1) and at typical shrimp trawling grounds on the northern shelf (Figure 36, Figure 37). Based on analysis of electronic logbook data an area of about 79000 km² in total was fished with towed bottom-fishing gears in 2013, composing 10% of the ecoregion.

Using vessel monitoring system (VMS) and logbook data ICES estimates that mobile bottom trawls used by commercial fisheries in the 12 m+ vessel category have been deployed over approximately 132 485 km² of the ecoregion in 2018, corresponding to ca. 17.5 % of the ecoregion's spatial extent (Figure 37). The latter figure (132.485 km²) refers to numbers based on ais/vms data delivered to ICES (different from the previous approach used). It is in conformity with what is reported in mynd 29A (add fish, nephrops and shrimp).¹⁴¹

The overall bottom trawl fishing effort has been decreasing since the early 2000s and is now at the lowest level.

Habitat mapping, NovasArc project

Records of sensitive benthic species were used in the project NovasArc – a Nordic project on vulnerable marine ecosystems and anthropogenic activities in arctic and sub - arctic waters (https://novasarc.hafogvatn.is). In the NovasArc project, distribution forecast maps were prepared for sensitive species off the Faroe Islands, eastern Greenland, Iceland and Norway. The forecast maps indicate areas that could be suitable for these species based on available information on known distribution and environmental factors related to them (Buhl - Mortensen et al. 2019)¹⁴². These maps

Form 9h Issue 2 June 2021 Page 89 of 127

¹⁴⁰ ICES. 2022. Icelandic Waters ecoregion – Ecosystem overview. In Report of the ICES Advisory Committee, 2022. ICES Advice 2022, Section 11.1, https://doi.org/10.17895/ices.advice.21731663

¹⁴¹ https://www.hafogvatn.is/static/research/files/hv2021-50.pdf

¹⁴² http://norden.diva-portal.org/smash/get/diva2:1304079/FULLTEXT02.pdf



were also compared to the footprint of bottom fishing and the collision between them discussed. The project was a collaborative project of the Marine Research Institute with Havstovan in the Faroe Islands and the Institute of Marine Research in Bergen, supported by the Nordic Council of Ministers NORDEN.

The 2019 NovasArc report highlighted through a risk assessment method that within the Icelandic EEZ, overlap between the fishing effort and the optimal predicted habitat was high for several VMEs, including sublittoral sea pen communities (54.8% of their optimal habitat), hard bottom sponge aggregations (51.2%), stylasterid corals (50.5%), cold-water coral reefs (50.4%), soft bottom sponge aggregations (41.6%), and hard bottom gorgonians (42.3%). However, the authors also note that historical trawl disturbance may have decreased the amount of suitable habitat for these benthic groups.

Also, a paper was published by Burgos et. al (2020)¹⁴³ based on the findings of the Novasarc work. The group that produced this publication has received an additional funding to develop this work further including managemental aspects in 2021. The MFRI highlighted during the November 2021 site visits that Novasarc II is now ongoing and will concentrate on updating predictive models and discuss the output for managemental purposes.

In October 2022 the MFRI highlighted that the NovasArc II project had a stakeholder meeting last September and the final report will be submitted to TemaNord this autumn. Updated models have been prepared including confidence estimation. Such models are increasingly considered in managemental purposes. This work has been introduced to the Ministry of Fisheries although the best use of this work has not been discussed in detail.

Benthos recorded in the MFRI survey

Recording of benthic animals as a bycatch in the autumn MFRI trawl took place for the fifth time in 2020 (Jakobsdóttir et al. 2020¹⁴⁴) (Figure 39). Benthic animals were collected at 105 stations. Benthic animals are classified into species as far as possible, counted and weighed. The amount of benthic animals in tows ranged from 0.028 kg to 97.5 kg and the number of individuals counted in tow ranged from 1 to 1,213 (Fig. 21). The largest number of individuals were fungi. Maximum number of identified species or groups in tow there were 71 species at a station west of Kolbeinseyjarhrygg and the fewest species, a total of 3, occurred two stations in the continental shelf south of the country. At one point west of Reykjanes was the total weight of benthic animals in a tow was 97.5 kg and a total of 50 species, most of which contained 80 kg of coral. Sponges weighed the most at other stations. Six benthic species were identified at the Faroe Islands ridge that have not occurred in previous surveys. A total of over 700 species have been identified from the five autumn surveys since benthos bycatch has been recorded (Figure 39).

The closures that MFRI proposed are being processed at present time (October 2022) by the Ministry of Fisheries. The closures include Hydrothermal vents, Sponge Aggregations mixed with Cauliflower coral ground and Sponge Aggregations on underwater mountains.

Form 9h Issue 2 June 2021 Page 90 of 127

¹⁴³ https://www.frontiersin.org/articles/10.3389/fmars.2020.00131/full

¹⁴⁴ Klara Björg Jakobsdóttir, Höskuldur Björnsson, Jón Sólmundsson, Kristján Kristinsson, Steinunn Hilma Ólafsdóttir og Valur Bogason. 2020. Protected areas within Iceland's territorial waters and fragile ecosystems. Summary for the Ministry of Industry and Innovation of the available data from areas in the sea around Iceland that have been closed for over 10 years and fishing with demersal gear has been restricted or banned. HV 2021-49 https://www.hafogvatn.is/static/research/files/hv2020-54.pdf



Foodweb considerations

The MRI has studied Icelandic cod and its place/relationship in the ecosystem. Capelin is a key forage species in the ecoregion, and promotes an important energy transfer into the ecosystem. Capelin feeds mainly on copepods and euphausiids, and it is one of the most important prey for several predators, e.g. cod, haddock, saithe, Greenland halibut, seabirds, and marine mammals¹⁴⁵. The Capelin stock appears to be quite abundant as per the 2022 stock assessment. Capelin catches, biomass and juvenile abundance (index) are shown in Figure 42.

References:

Please refer to the footnotes and references in the text above, the <u>summary/background section</u> and the <u>Reference section</u> at the end of this document.

Statement of continuing consistency to the IRF Fishery Standard

The fishery continues to remain consistent with the standard but please note the non-conformance listed above..

7.6.10 Clause 3.2 Specific Criteria

- 3.2 Specific Criteria including:
 - 3.2.1 Information gathering and advice
 - 3.2.2 By-catch and discards
 - 3.2.3 Habitat Considerations
 - 3.2.4 Foodweb Considerations
 - 3.2.5 Precautionary Considerations

146 http://www.fiskistofa.is/veidar/aflastada/aflastodulisti/

Summary of relevant Context and updates changes: Information is available

Information is available on the legal specification of fishing gear in the Icelandic groundfish fishery. The primary aim of fishing gear regulations is size selectivity with a secondary aim being species selectivity. Gears are regulated in several ways to regulate both size and species selectivity. The MFRI provide advice for 40 fish stocks in Iceland as well as advice for harvest of marine mammal species (e.g. fin whale and common minke whale). Their most recent advice(i.e. 2022), which include results of routine monitoring and assessment efforts is available online at https://www.hafogvatn.is/en/harvesting-advice. The Directorate of Fisheries monitors catches of a larger suite of species (many of them non-target species) including starry ray/thorny skate, common skate, dogfish, Greenland shark, Porbeagle shark, Atlantic halibut, orange roughy, shagreen ray, etc... Catch records for over 50 species can be retrieved on their website. 146

There have been no changes in the gear used in Icelandic waters. Fiskistofa and the Client group confirmed that longliners use night settings and lasers of sounds cannons to keep birds off the longlines, while trawlers use semi-pelagic trawl doors and rock hoppers to decrease drag on the seabed to save fuel and decrease gear habitat contact. Gillnetters are mainly restricted through area closures.

The status of bycatch and associated species has been detailed in the previous clause. Spotted wolffish is depleted and subject to corrective actions to reverse the trend. Vulnerable species effects

Form 9h Issue 2 June 2021 Page 91 of 127

¹⁴⁵ ICES. 2022. Icelandic ecoregion fisheries overview for 2022. https://ices-library.figshare.com/articles/report/Icelandic Waters ecoregion Fisheries overview/21487635?file=38378822



3.2 Specific Criteria including:

- 3.2.1 Information gathering and advice
- 3.2.2 By-catch and discards
- 3.2.3 Habitat Considerations
- 3.2.4 Foodweb Considerations
- 3.2.5 Precautionary Considerations

are considered generally limited and not significantly affecting any of the species listed by OSPAR, or the marine mammals and seabirds regularly caught in the gillnet fisheries (mostly in lumpfish).

According to section 2 of Act no. 57/1996, concerning the treatment of commercial marine stocks, discard of catches (although with minor exceptions) is prohibited, hence the very vast majority if not all catches are landed. Actual discards are illegal and considered relatively small in Icelandic waters. Discarding violations are subject to penalty ranging from ISK 400K to 8M. One feature of this ban is that it has some inbuilt flexibility, as any 5% of demersal catches from a fishing trip (called VS catch), irrespective of fish species or size, may be excluded from quota restriction (which means that VS catches are additional to the TAC). On sale of VS catches in public fish markets 20% of the revenue generated is paid to the vessel with the remaining 80% going to a designated research and development fund (the VS fund, under the auspices of the Ministry). A maximum of 20% return on VS catches means that there are limited incentives for fishermen to land such catches.

Key habitat considerations are listed in the yearly ICES ecosystem report for the Icelandic waters, the last of which was published in 2022¹⁴⁷. Key findings summarised in the report highlight that using vessel monitoring system (VMS) and logbook data ICES estimates that mobile bottom trawls used by commercial fisheries in the 12 m+ vessel category have been deployed over approximately 132,485 km² of the Icelandic ecoregion in 2018, corresponding to ca. 17.5 % of the ecoregion's spatial extent. Extensive spatial closures are also shown in the region.

Foodweb considerations for saithe largely depend on its relationship to its mains prey species, capelin, which has been shown to be relatively healthy in 2022 as per MFRI stock assessment and advice (see in Figure 42).

Precautionary considerations are integrated in the management of associated and non-target species.

References:

Please refer to the footnotes and references in the text above, the <u>summary/background section</u> and the <u>Reference section</u> at the end of this document.

Statement of continuing consistency to the IRF Fishery Standard

The fishery continues to remain consistent with the standard.

Form 9h Issue 2 June 2021 Page 92 of 127

¹⁴⁷ ICES. 2022. Icelandic Waters ecoregion – Ecosystem overview. In Report of the ICES Advisory Committee, 2022. ICES Advice 2022, Section 11.1, https://doi.org/10.17895/ices.advice.21731663



8 Update on compliance and progress with non-conformances and agreed action plans

This section details compliance and progress with non-conformances and agreed action plans including:

- a) A review of the performance of the Client specific to agreed corrective action plans to address nonconformances raised in the most recent assessment or re-assessment or at subsequent surveillance audits including a summary of progress toward resolution.
- b) A list of pre-existing non-conformances that remain unresolved, new nonconformances raised during this surveillance, and non-conformances that have been closed during this surveillance.
- c) Details of any new or revised corrective action plans including the Client's signed acceptance of those plans.
- d) An update of proposed future surveillance activities.

During the 2019-2020 re-assessment audit of this fishery¹⁴⁸ all clauses but two were found to be in full conformance. One minor non-conformance was identified (during the 4th surveillance in 2018/19, first certification cycle) against clause 2.3.2.4 of the IRFM Standard (V2), relating to the appropriate recording of marine mammal and seabird bycatch data in fishing logbooks, while a new minor non-conformance was identified during the 2019-2020 Re-Assessment against clause 3.1.1 relative to the bycatch of spotted wolfish and common loon. The second part of NC#2 relating to common loon was closed at the previous surveillance. Progress against these two NCs for this 3rd Surveillance is specified below, but has been found to be behind target. No new non-conformances were identified during this 3rd Surveillance.

8.1.1 Closed non-conformances

Not applicable, the two active minor non-conformances are still open.

8.1.2 Progress against open non-conformances

Non-conformance :	1 (of 1)
Clause:	2.3.2.4. Catch amounts by species and fishing area shall be estimated and continually recorded in fishing logbooks on-board the fishing vessels
Non- conformance level:	Minor Non-conformance
Non- conformance:	Although required by legislation, there is evidence of extensive non-reporting/under-reporting of seabirds and marine mammals bycatch such that the Assessment Team cannot be confident that catch amounts by species and fishing area (of marine mammals and seabirds) are estimated and continually recorded in fishing logbooks.
Rationale:	The recording of marine mammals and seabirds by number and species is required by Icelandic regulation ¹⁴⁹ . Despite the implementation of new mandatory logbook reporting procedures for seabird and marine mammal bycatch, available evidence suggests that far fewer incidences of seabird and marine mammal bycatch are reported via the electronic logbook system than would be expected given the levels reported by onboard observers. This suggests significant levels of under-reporting and/or non-reporting of seabird and marine mammal bycatch. Examples of available evidence to support this conclusion include the findings of Pallson <i>et al.</i> 2015 ¹⁵⁰ and the March 2018 MFRI report titled: "Bycatch of Seabirds and Marine Mammals in lumpsucker gillnets 2014-2017".

¹⁴⁸ https://www.responsiblefisheries.is/media/1/icelandic-saithe-re-assessment-report-final-03-feb-2020.pdf

Form 9h Issue 2 June 2021 Page 93 of 127

 $^{{}^{149}\,\}underline{https://www.reglugerd.is/reglugerdir/eftir-raduneytum/sjavarutvegsraduneyti/nr/18967}$

¹⁵⁰ https://www.hafogvatn.is/static/research/files/fjolrit-178.pdf



Pallson *et al.* 2015 highlighted the fact that their bycatch estimates were based on limited data that needed to be increased and improved with a functioning reporting system for the fishery and better follow up.

The MFRI 2018 report found that although reported bycatch in E-logbooks by the fleet has increased (suggesting better compliance with reporting requirements) the overall bycatch rates are still much lower than observed in the trips by inspectors. Overall, the marine mammal and seabird bycatch rate during inspector trips was around four times higher than reported by the fleet in 2017¹⁵¹.

Furthermore according to a 2017 presentation to NAMMCO's Working group on bycatch of marine mammals; "logbooks have unfortunately proven unreliable" and "bycatch of birds and marine mammals is 18x higher when observer is present vs logbook records".

While much of the evidence related to non-compliance with reporting requirements may relate to the lumpsucker fishery, this fishery is still part of the management system under review and in addition there is insufficient evidence to show that compliance in the fisheries under assessment here is better.

Corrective Action Plan

In accordance with rules of the IRF Programme, the Client is required to submit a Corrective Action Plan (CAP) within 28 days.

The Client submitted the following CAP in February 2019

Form 9h Issue 2 June 2021 Page 94 of 127

¹⁵¹ https://www.hafogvatn.is/static/files/skjol/techreport-bycatch-of-birds-and-marine-mammals-lumpsucker-en-final-draft.pdf





To whom it may concern

Atvinnuvega-og nýsköpunarráðuneytið

Ministry of Industries and Innovation

Skúlagötu 4 101 Reykjavík Iceland tel.:+(354)545 9700 postur@anr.is anr.is

Reykjavík February 15, 2019 Reference: ANR18030330/11.02.09

The Icelandic fisheries management system is based on responsible conservation and sustainable use of living marine resources and an integral part of the system is to manage ecosystem effects of fishing, including bycatches of commercial and non-commercial species. All management decisions are taken based on the best available science.

Effective control and enforcement is a pivotal element of a responsible fisheries management system. The Directorate of Fisheries monitors fisheries to ensure that rules are being followed. Real-time status of landings is delivered to a live database through a synchronized weight control system at all landing ports. The Directorate also carries out surveillance and inspections of the fishing operations, landing of catches and processing plants in close collaboration with the Icelandic Coast Guard, the Food and Veterinary Authority as well as accredited municipal harbor officials responsible for proper recording of the weight of the landed catch.

Icelandic law explicitly prohibits discards of commercial species, i.e. bycatches of unwanted species or undersized fish. There are certain flexibility options and incentives for compliance incorporated into the system, to make it function well in practice.

Incidental catch of non-commercial species such as seabirds and marine mammals is monitored by mandatory recordings in electronic logbooks. These measures are meant to maintain the delicate balance between effective harvesting and good environmental health to support sustainable fisheries.

The Marine and Freshwater Institute in Iceland issues reports on incidental bycatches of non-commercial species. One issue that is currently being addressed as a result of the recommendations of these reports is the need for further measures to encourage the reporting of these catches in logbooks to prevent the transition from paper-logbooks to electronic reporting from resulting in lower levels of reporting. According to the reports from the MFRI, bycatch of marine mammals and seabirds are most frequent in gillnet fisheries.

The Minister of Fisheries recently received a response to his request to the Committee for consultation on responsible management of living marine resources regarding addressing

Form 9h Issue 2 June 2021 Page 95 of 127



non-commercial bycatches. On the basis of the conclusions of this committee, work has commenced to improve data recording, data availability and reliability and explore certain management measures to reduce bycatch of these species.

The committee comprises individuals from main stakeholder organizations in the fishing industry as well as the Marine and Freshwater Research Institute and the Ministry of Fisheries.

The Ministry will be working with the MFRI, the Directorate and the fishing industry in the next months with the aim of acquiring accurate and more detailed information on frequency of non-commercial bycatches, by fishing-gear, area and time. This information is essential for the MFRI as basis for recommendation on management actions to address any significant adverse impacts of fisheries on these species in question and the ecosystem health in general. These actions could include time and area closures and fishing gear amendments.

On behalf of the Minister of Fisheries and Agriculture

Brynhildur Benediktsdóttir

Further to the corrective action letter provided, the client also clarified that the Committee has recommended the following to the Ministry of Industries and Innovation:

- 1) Improvement of information collection and monitoring activities to gather reliable seabird and marine mammal bycatch information from vessel e-logbooks (and directly addressing the non-conformance) through technology development (e.g. mobile app in development by the Directorate), a species identification training program for fishermen and observers, and a general improvement in the quality of bycatch data (i.e. narrower confidence limits) and depth of information recorded (e.g. catch information on area, time, depth etc.) to help design mitigation measures that will result in appropriate industry acceptance and buy in;
- 2) Measures to reduce bycatch (e.g. potential spatial/temporal closures at sensitive times such as around seal pupping or bird breeding season); and
- US Marine Mammal Protection Act importing requirements collectively dealt with through improvements in the previous two points (i.e. information gathering and management measures).

Accordingly, the Ministry is now considering further action with a view to determine what arrangements are realistically achievable and by when, potentially resulting in the following corrective action timelines:

Form 9h Issue 2 June 2021 Page 96 of 127



	Year 1: Ongoing work to further refine the actions identified above in terms of specific deliverables with their accompanying timeline; Year 2: Initiate deliverable x, y, z identified in Year 1; Year 3: Fully implement and report on progress; Year 4: Continued implementation and reporting.
Assessment Team CAP	The Assessment Team has accepted the Corrective Action Plan provided by the Client for the fishery under assessment.
Year 1 progress	The Client Group submitted the following corrective action evidence in October 2019
(Re-assessment 2019-2020)	

Form 9h Issue 2 June 2021 Page 97 of 127





To whom it may concern

Atvinnuvega-og nýsköpunarráðuneytið

Ministry of Industries and Innovation

Skúlagötu 4 101 Reykjavík Iceland tel.:+(354) 545 9700 postur@anr.is anr.is

Reykjavík October 25, 2019 Reference: ANR19020189/15.09.00

Subject: Bycatches of non-commercial species in fisheries

The Ministry of Industries and Innovation, Department of Fisheries and Aquaculture has initated work aimed at reducing bycatch of seabirds and marine mammals in fishing operations. The workplan includes measures aimed at increasing the reliability of recording of catch of non-commercial species in logbooks by location, gear and species.

Currently, the larger Icelandic vessels have electronic logbooks, but most smaller vessels still have paper logbooks. The Directorate of Fisheries has been working on an electronic "logbook-app" to take over from the paper logbooks which will greatly facilitate recording of non-commercial bycatch onboard small vessel. The app was planned to be ready for use in 2019, but is now expected to be delayed until 2020. A trial version of the app has been initiated.

A task-force has been set up in the Department of Fisheries and Aquaculture to work especially with gillnet fisheries aimed at improving data collection and reviewing possible management measures to minimize bycatch of seabirds and marine mammals. The task-force will be working closely with stakeholders, The Directorate of Fisheries and The Marine and Freshwater Research Institute.

A general information campaign aimed towards all the Icelandic fleet to encourage more accurate recording of non-commercial bycatch will be run in 2020.

On behalf of the Minister of Industry and Commerce

Jóhann Guðmundsson

Director General, Department of Fisheries and Aquaculture

Following the letter supplied by the Ministry on October 25th 2019 to update on progress towards closure of Minor Non Conformance #1, the Client Group spoke in a conference call with the audit team lead and clarified the following information:

The Task Force group has just been set up and it is different and independent from the Committee for Consultation on Responsible Management of Living Marine Resources, reformed in its most current form (and remit) in Nov. 2018. The head of the Task Force is a high-level official in Iceland, the former Permanent Secretary for Fisheries.

Form 9h Issue 2 June 2021 Page 98 of 127



The appointed Chair of the Committee for Consultation on Responsible Management of Living Marine Resources brings industry and management stakeholders together to gather information, explore options and seek consensus on what can be done and agreed in a practical sense, thus assisting in the official decision-making process. The Task Force is set to continue to collaborate directly with various stakeholders and to explore multiple options and solutions.

The Chairs of the Committee and the newly formed Task Force have been in contact to report on recent issues, developments and general updates and to discuss future options. The Client Group communicated that there is a proposed regulation on the table aiming to prohibit all deliberate killing of seals in Iceland (with only minor exception subject to strict conditions and requiring permit from the Directorate of Fisheries) which, if adopted, would contribute to a reduction in overall mortality and assist seal populations growth.

Furthermore, an important first step has been recognised as the need to improve social recognition and acceptance of the issues across the gillnet fisheries (for lumpfish and cod), currently considered at high risk.

The Client Group further communicated, on behalf of the head of the Task Force, that the small vessels bycatch recording App should be ready for the end of the year, prior to trial by a select group of fishermen. However, the full recording of seabird and marine mammal bycatch in the App may extend beyond the next (2020) fishing season. Meetings have been scheduled in late 2019 to further discuss the App with the Directorate.

Another action that is under consideration is the use of picture cards for gillnet fishermen to enable better identification of seals and seabirds and to investigate if additional forms to record bycatch are required in the small fleet.

The Task Force is also planning to conduct meetings with small boat owners to reiterate the need to improve data collection. The Directorate is also considering to hold educational meetings around Iceland prior to the start of the next season to increase awareness of the issue and the need for improved catch recording.

Assessment Team Determination on Year-1 Corrective Evidence

The Assessment Team has determined that the information supplied is sufficient to meet the original CAP deliverable for year 1. The non-conformance remains open and on track towards appropriate closure.

The first surveillance activities will review evidence that the corrective actions highlighted above have been carried out.

Year 2 progress (1st Surveillance 2021)

During the 2021 remote audit, Fiskistofa confirmed that starting in September 2020 smaller Icelandic vessels (including gillnetters that are responsible for most of the recognised bycatch of marine mammals and seabirds) are now required to log their catches in an app (essentially a e-logbook) which contains information on catch and bycatch, including that of marine mammals and seabirds. This follows regulation 298/2020¹⁵². The App also called Afladagbókina or catch diary¹⁵³ ¹⁵⁴automatically records the location of the boat during fishing and the captains then records the catch, its condition and by-catch, in a very simple way. The app replaces paper logbooks in the small boat sector, with an electronic catch recording system. It is expected that this app will make the recording of bycatch easier for the fleet.

Form 9h Issue 2 June 2021 Page 99 of 127

¹⁵² https://www.reglugerd.is/reglugerdir/eftir-raduneytum/atvinnuvega--og-nyskopunarraduneyti/nr/21887

http://www.fiskistofa.is/umfiskistofu/frettir/afladagbokin-smaforrit-fyrir-rafraena-skraningu-afla

¹⁵⁴ https://www.mbl.is/200milur/frettir/2020/08/31/oll aflaskraning rafraen fra og med morgundeginum/



Additionally, the MFRI has provided the latest (available) reported bycatch from the fishing fleet by gear. They report that (as somewhat expected) logbook records were generally much lower than the estimated bycatch. As an example, the total bycatch of reported harbour porpoises in the gillnet fishery over the 4 years was 171 porpoises while the total observed by inspectors and in the MFRI cod gillnet survey (3.7% of total effort) was 119 porpoises (yearly).

Bycatch of marine mammals and seabirds by gear type in 2016-2019 as reported by the fishing fleet. Source MFRI, January 2021.

Source MFRI, January 2021.					
Cod and Greenland halibut gilln	ets				
Species	2016	2017	2018	2019	Total
Harbour porpoise	52	45	48	26	171
White beaked dolphin	1	0	0	1	2
Harbour seal	11	12	7	8	38
Grey seal	4	1	1	1	7
Harp seal	2	0	0	0	2
Ringed seal	0	0	0	1	1
Humpback whale	1	0	0	0	1
Northern bottlenose whale	0	0	1	0	1
Risso's dolphin	0	0	7	0	7
Total marine mammals	71	58	64	37	230
Common guillemot	32	40	35	38	145
Northern fulmar	0	2	0	0	2
Brünnich's guillemot	0	0	0	3	3
Black guillemot	0	2	0	26	28
Cormorants	0	1	2	4	7
Total seabirds	32	45	37	71	185
Demersal longline					
Species	2016	2017	2018	2019	Total
Northern fulmar	61	303	539	195	1098
Northern gannet	0	27	3	0	30
Seagull species	25	8	3	0	36

Form 9h Issue 2 June 2021 Page 100 of 127



	Total seabirds		86	338	545	195	1164	
	Demersal otter trawl							
	Species	2016	2017	2018	2019	To	tal	
	Harbour seal	0	0	3	1	4		
	Unidentified dolphin	0	0	1	0	1		
	Total marine mammals	0	0	4	1	5		
	Northern gannet	0	0	0	3	3		
	Total seabirds	0	0	0	3	3		
Assessment Team Determination on Year-2 Corrective Evidence	original CAP deliverable is appropriate closure.	as dete for yea	rmined r 2. The	that the non-c	e inform	mation ance re	supplied mains o	d is sufficient to meet the pen and on track towards actions highlighted above
Year 3 progress (2 nd Surveillance, late 2021)	data is being collected by F data from the App is in the staff collaboration, althou has also reported as par implementation it has be 298/2020 and the data is beginning of the coastal fl fishermen. A tutorial video on the	riskistof e proces gh time t of th en man peing re t the qual leet sea e use	a and the ss of being soft being soft the second the second secon	e MFRI ing mad ing mad in comp surveilla to registry the assignment of the composition of	for man e availa letion a nce auc ster all uthoritic landing physica	agemer ble to the re uncled dit that catch al es. Their g, and the l meetir	at purpose the MFRI ear as of since t and bycar rinspect their help ag was h	ector and catch and bycatch ses. MFRI staff reported that through MFRI/Firskistofa IT November 2021. Fiskistofa he beginning of the App's tch according to regulation ors have been busy training pline was quite busy in the seld in Akranes with coastal on the Fiskistofa website aband and on the Fiskistofa

development.

Form 9h Issue 2 June 2021 Page 101 of 127

traceability across the supply chain. This traceability component is currently subject to further

¹⁵⁵ https://www.facebook.com/Fiskistofa-1151844504903713/videos/304666984614930/



Assessment Team Determination on Year-3 Corrective Evidence	The Assessment Team has determined that the information supplied is sufficient to meet the original CAP deliverable for year 3. The non-conformance remains open and on track towards appropriate closure. The 3 rd surveillance activities will review evidence of continuous implementation of the App in the small vessel sector.
Year 4 progress (3 rd Surveillance, late 2022)	2022 Updates. The App is no longer operated/managed by Fiskistofa. The companies Aflarinn, Trackwell and Fontos are now operating the small vessels App. Fiskistofa noted during the October 2022 on site meeting that this data is being sent to the MFRI. However, the MFRI stated that although work is ongoing to getting access to that data stream, staff in charge of bycatch analysis (i.e. Dr Guðjón Már Sigurðsson) does not yet have access to the data from the App. All in all, since implementation of the App it is not clear if bycatch information a) is being collected in the fleet and b) received by the relevant science authorities in charge of data analysis.
Assessment Team Determination on Year-4 Corrective Evidence	Status in late 2022. Progress is deemed to be behind schedule and a revised corrective action has been requested from the Client.

Non-conformance	e 2 (of 2)				
Clause:	3.1.1. Adverse impacts of the fishery on the ecosystem shall be considered and appropriately assessed and effectively addressed, consistent with the precautionary approach.				
Non-					
conformance	Minor Non-conformance				
level:					
Non-	There is insufficient evidence that adverse impacts of the saithe fishery on the following ecosystem				
conformance:	components:				
	1) Spotted wolffish, and;				
	2) Common loon (this part was closed at the 1st surveillance audit)				
	are being considered and appropriately assessed and effectively addressed, consistent with the				
	precautionary approach.				
Spotted wolffish	Around 98% of spotted wolffish (<i>Anarhichas minor</i>) is currently caught as bycatch in the trawl and longline				
Rationale:	fisheries that target saithe and is mainly found at the northwest and north parts of the continental shelf				
	of Iceland, at sandy or muddy substrate and depths of 100-400 meters, in fishing ground overlapping with				
	those of saithe. From 2002, the catch on longline has been increasing relative to that taken in demersal				
	trawl. In 2018, longline catch was around 53% of the total catch.				
	Since 2012 catches have been consistently above advice/recommended TAC. Spotted wolffish was				
	included in the ITQ system in 2018 and the TAC in 2018/2019 was set as per recommended TAC of 1001				
	$t^{[2]}$. Issues surrounding this stock were flagged as a potential issue during the IRF 4^{th} surveillance				
	assessment in 2018, preceding the current re-assessment.				

 $^{^{[2]} \, \}underline{\text{https://www.hafogvatn.is/static/extras/images/13-SpottedWolffish\%20(1)1141515.pdf}}$

Form 9h Issue 2 June 2021 Page 102 of 127

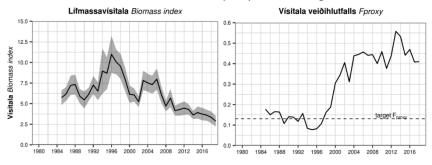


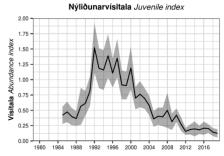
Preliminary catches in 2018/19 have exceeded the TAC based on Fiskistofa records^[3].

Year	Advice/ Recommended TAC	National TAC	Spotted Wolffish Catches	Total catches as a % of advice
12/13	900		2,042	227%
13/14	900		2,250	250%
14/15	900		1,655	184%
15/16	900		1,913	213%
16/17	1128		1,587	141%
17/18	1080		1,528	141%
18/19	1001	1,001	1,234	123%
19/20	375	375		

In a request for clarification, the Ministry confirmed that spotted wolffish is caught with other species in the mixed fishery and is therefore very difficult to manage. They also explained that in the fishing year (2019/2020) the TAC is extremely small so there might be additional difficulties in maintaining the species within TAC.

In their 2019 Advice, MFRI advised that when the precautionary approach is applied, catches in the fishing year 2019/2020 should be no more than 375 tonnes. As shown below, biomass and juvenile indices are at their lowest levels in the time series. Fproxy has been high since 2000.





This year the basis of the Fproxy was changed due to low spawning stock biomass and poor recruitment and thus the Fproxy applied last year is no longer considered precautionary. The target Fproxy is now defined as the mean Fproxy from the reference period of 1985–1998. This period was chosen as fishing pressure did not have any observed detrimental effects on the stock biomass. The catch advice is based on multiplying the most recent index value with the target Fproxy value. As this is the first year this basis is used, the uncertainty cap was not applied.

Form 9h Issue 2 June 2021 Page 103 of 127

^[3] http://www.fiskistofa.is/veidar/aflaupplysingar/afliallartegundir/



Spotted Wolffish in Europe is categorised as near threatened under the IUCN Red list based on a last assessment from 2014^[4].

It is not clear to what degree management has been successful at reducing harvest for this stock since catches in 2018/19 appear to have exceeded the TAC by over 20%. The same or perhaps a bigger issue remains for the reduced 2019/2020 quota and the related effects on the stock. The saithe fishery overlaps in terms of fishing gears, fishing grounds and depths with spotted wolffish catch and is therefore considered to have an effect on this stock, itself a component of the Iceland marine ecosystem.

Common loon Rationale:

The common loon or great northern diver (*Gavia immer*) is listed under Appendix II of the Convention on Migratory Species and under the African Eurasian Waterbird Agreement. It is listed in Article I under the EU Birds Directive. In Europe, it occurs in 20 Important Bird and Biodiversity Areas (IBAs), including in Iceland, Norway (Svalbard and mainland Norway), Ireland, the United Kingdom and in Spain. It is a listed species in 83 Special Protection Areas in the EU Natura 2000 network. Last assessed in 2018, this species is categorised as Least Concern in the IUCN Red List with a stable population trend. Wetlands International (2016) estimated the population at 612,000-640,000 individuals. In Europe the breeding population is estimated at 700-1,300 pairs, which equates to 1,400-2,600 mature individuals (BirdLife International 2015). ¹⁵⁶

The Gavia immer population in Iceland is roughly estimated at 200–300 pairs. Known breeding territories are c. 500, with 56% within IBAs, ten of which are specifically designated for this species. Furthermore, one staging area is a designated IBA, holding 10% and sometimes 30% of the population.

Icelandic Red list 2018 Classification¹⁵⁷: Vulnerable (VU, D1), downlisted from EN in 2000.

The annual removal by the cod fishery is estimated at 16.4% (see table below). Since saithe made up an average of 7.41% of all the Icelandic gillnet catches in the past 3 years, the direct contribution of common loon bycatch in the gillnet fisheries responsible for saithe catches can be calculated as (7,41% of the 16.4% removal) 1.21%. This value is considered to be quite small but potentially significant, given the small *G. immer* population.

Icelandic cod fishery (gillnet, longline, otter trawl) annual seabird estimated bycatch from 2014-2016, including estimates of annual removal. Source: MFRI.

Species	Cod gillnets	Longli ne	Otter trawl	Iceland Institute of Natural History (INH) Red List Classification	Population estimated in INH's 2018 Red List	Annual bycatch 9 removal of estimated population*
Northern	1702	920	0	Endangered	1.2 million	0.11%
fulmar	(1362-	(340-			pairs	
(Fulmarus	2042)	1500)				
glacialis)						
Common	454	0	0	Vulnerable	693,000	0.03%
guillemot (<i>Uria</i>	(340-				pairs	
aalge)	568)					
Northern	128	0	45 (2-	Vulnerable	37,000 pairs	0.23%
gannet (Morus	(69-		90)			
bassanus)	187)					

^[4] https://www.iucnredlist.org/species/18263655/44739959

Form 9h Issue 2 June 2021 Page 104 of 127

¹⁵⁶ https://www.iucnredlist.org/species/22697842/132607418#conservation-actions

¹⁵⁷ https://en.ni.is/node/27141



Atlantic puffin (Fratercula arctica)	13 (1- 26)	0	0	Critically Endangered	2 million pairs	0.00%
Razorbill (Alca torda)	26 (2- 52)	0	0	Near threatened	313,000 pairs	0.00%
Common loon (Gavia immer)	82 (3- 164)	0	0	Vulnerable	200–300 pairs	16.40%
Common eider (Somateria mollissima)	142 (2- 282)	0	0	Vulnerable	850,000 birds	0.02%
Cormorants (Phalacrocorax carbo)	0	47 (16- 78)	0	Least Concern	4,581 pairs	0.51%
Great-black backed gull (Larus marinus)	0	67 (2- 134)	0	Endangered	6,000-8,000 pairs	0.48%

^{*}Note, the potential decline trajectory of these populations resulting from their INH Red List classification has not been taken into account in the annual percentage removal calculation.

The MFRI provided further clarification on common loon bycatch where they highlighted that the estimate has a large variance based on an actual catch of 3 birds over several years. The birds are only vulnerable to bycatch for part of the year before they move to freshwater for nesting, hence the potential for an overestimate. They also noted that these 3 birds were all caught in the same year, and that is only 3 birds caught since 2010 when proper reporting started in the MFRI survey. They continued with saying that the estimate would be much lower if they include data from 2017-2019, but that analysis has not been finalized yet (Guðjón Már Sigurðsson, MFRI, pers. comm, 17th September 2019).

In view of the lack of reliable data to establish more precise bycatch estimates across the fishery (due to logbook underreporting of seabird and marine mammal bycatch and limited Directorate's Inspectors coverage on fishing vessels), the Team treats the estimates provided by the MFRI in September 2019 as best available information, in the absence of better-quality data to counter it. Considering the above, the Assessment Team determines that the saithe fishery is likely having an impact on the Icelandic *Gavia immer* population, partly due to the small population size of this species.

Corrective Action Plan

In accordance with rules of the IRF Programme, the Client is required to submit a Corrective Action Plan (CAP) within 28 days.

Corrective Action Plan (CAP) submitted by the client in November 2019

Action to improve management of the spotted wolffish was taken by setting a TAC and allotting individual quotas to vessels beginning in the fishing year 2018-2019. Normally, such change in management approach is expected to lead to adjustment and changes in vessel behaviour, thus in turn leading to catch avoidance and consequent catch reduction. This process may take some time to stabilise and for that reason it is too early to tell to what extent this change serves to remedy the situation. Nevertheless, the TAC for 2019-2020 is only 37.5% of the previous year's TAC and thus the situations deserves more focused study. It is thus positive to seek other management tools and measures that may further aid in this endeavour. Accordingly, the MFRI has set up a monitoring plan (below). Among other things, this plan sets the goal of further charting the situation in order to identify more closely areas for potential closure during spawning time and beyond.

Form 9h Issue 2 June 2021 Page 105 of 127



It would thus be appropriate to collate the results and initiate further planning in connection with the next surveillance assessment.

To whom it may concern



Reykjavík, 20.11.2019 21.09.01 /HLÝ GÞ/mb

Monitoring plan for spotted wolffish (Anarhichas minor)

The aim of the plan is to monitor spatial and temporal changes in catches of spotted wolffish. Reporting of following variables will be done each month.

- § Total catch.
- § Catch by fishing gear.
- § Identifying the vessels that are taking most of the catch.
- § Temporal and spatial changes in the catch.

A research team of 6 scientist from the Marine and Freshwater Research Institute (MFRI) and one from *Fisheries Iceland has been established*. The first meeting of this group will be on the 28th November where the following issues will be discussed.

- § To put more manpower to age read otoliths of spotted wolffish, in order to improve the stock assessment.
- § Examination of reported catch of spotted wolffish from logbooks at spawning time, to locate possible spawning areas. Possible benefits of ongoing research on migration of spotted wolffish, where 15 fishes out of 44 tagged with Digital Storage Tags (DSTs) have been recaptured to locate spawning areas of spotted wolffish. If such areas are found the group will decide on further research steps in order to identify more closely areas for potential closure during spawning and incubation time of spotted wolffish.
- § Ongoing research on fecundity of spotted wolffish will be discussed. One of the aims of this research is to examine if fecundity of spotted wolffish can be estimated with biological variables which are easy to measure and if so used to estimate total egg production (TEP) which can be used to examine the relationship between TEP and recruitment.
- § Future research which will benefit the conservation of spotted wolffish.

Gudmundur Thordarson

edeanlus

Head of Demersal Division

Hafrannsóknastofnun I Kt. 470616-0830 I Skúlagötu 4 I 101 Reykjavík Sími: 575 2000 I Fax: 575 2001 I hafogvatn@hafogvatn.is

Form 9h Issue 2 June 2021 Page 106 of 127



The Client re-highlighted the MFRI clarification on common loon bycatch whereby they stated that the estimate has a large variance based on an actual catch of 3 birds over several years. The birds are only vulnerable to bycatch for part of the year before they move to freshwater for nesting, hence the potential for an overestimate. They also noted that these 3 birds were all caught in the same year, and that is only 3 birds caught since 2010 when proper reporting started in the MFRI survey. They continued with saying that the estimate would be much lower if they include data from 2017-2019, but that analysis has not been finalized yet (Guðjón Már Sigurðsson, MFRI, pers. comm, 17th September 2019).

Hence, at this point, it is difficult to see what specific management action could be taken at this time. The Client awaits the outcome of the analysis discussed by the MFRI (above) in 2020 and notes that there is ongoing action to improve the recording of bycatch in the fishery. Furthermore, the client plans to monitor whether there are instances of common loon bycatch, in order to assess and evaluate and reconsider accordingly, in cooperation with the relevant expert at the MFRI.

Assessment Team CAP response

The Assessment Team has accepted the CAP submitted by the Client Group in collaboration with the MFRI. The CAP is thus considered adequate to address the spotted wolfish and common loon issue. Monitoring of such CAP and related measures will occur in upcoming surveillance audits. Accordingly, the Assessment Team will be requesting the Client group for updated information about this issue at the 1st Surveillance audit in late 2020/early 2021 and will try to establish a more specific set of milestones for future surveillances at that time, to better define the timelines for closure of this minor non-conformance.

Year 1 progress (1st Surveillance 2021)

HLÝRI – Spotted wolffish (Anarhichas minor)¹⁵⁸

Because the stock is depleted and Icelandic catches were consistently above recommended TAC and above TAC in the two most recent fishing seasons (see next table), a minor non-conformance was raised in 2019.

Spotted wolffish. Recommended TAC, national TAC, and catches (tonnes).

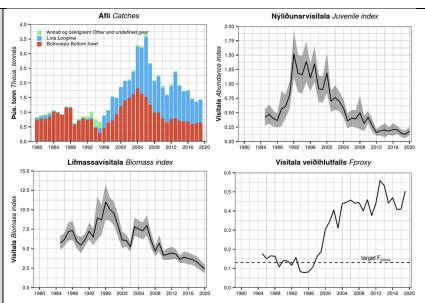
Tillaga Rec. TAC	Aflamark National TAC	Afli Catches
900	-	2042
900	-	2250
900	-	1655
900	-	1913
1128	-	1587
1080	-	1528
1001	1001	1383
375	375	
314		
	900 900 900 900 900 1128 1080 1001 375	Rec. TAC National TAC 900 - 900 - 900 - 900 - 1128 - 1080 - 1001 1001 375 375

Updates and corrective actions follow. As spotted wolffish are mainly caught as bycatch, catches have been above recommendations, and biomass indices are now at historically low levels, MFRI recommends in their 2020 advice that fishermen will be allowed to release spotted wolffish caught beyond set TAC. The biomass index has decreased since 2008 and continuously from 2015. SSB is likely to be below any candidate value of Blim. The juvenile index indicates a recruitment failure since 2012. Fproxy has been above target in recent years.

Form 9h Issue 2 June 2021 Page 107 of 127

¹⁵⁸ https://www.hafogvatn.is/static/extras/images/13-spottedwolffish1206865.pdf





Spotted wolffish harvest rate and biomass. Source 2020 MFRI Advice.

Additional management measures have been implemented for this stock in 2020. During the remote site visit the MFRI communicated that there is a strong need to protect the stock. Studies in Canada show that wolffish is generally fairly robust and can survive capture by trawls. For example, Grant and Hiscock (2014)¹⁵⁹ showed a 92-100% post capture survival for spotted wolffish following net entrainment in commercial bottom otter trawl tows up to 2.5 h, haul back through a thermocline (range, 5.8 °C), and exposure to 5–13 °C air temperatures for up to 2 h. As a result of this, the MFRI gave a landings advice for the 2020/21 season and suggested that fishers would be allowed to discard spotted wolffish as per Regulation 1256/2020¹⁶⁰ which now allows fishers to discard viable (living) spotted wolffish, as opposed to landing it dead, taking advantage of the high post capture survival of this fish. As per article 1 of this regulation, if spotted wolffish is released, the type and estimated quantity in kilograms released shall be recorded in an electronic catch logbook or the smart device program. Hence the amount caught and landed and the amount caught and released will be recorded. In addition, the MFRI is in the process of measuring the survival of spotted wolffish in Icelandic waters and, in addition to age reading, they hope to potentially develop a recovery plan for the stock.

Seabirds bycatch

For seabirds, the highest estimated bycatch numbers between 2016 and 2019 are those of common guillemot (gillnet), Nothern fulmar, longline and gillnet), lesser black backed gull and northern gannet (both caught with gillnets). This data has been provided by the MFRI in January 2021.

Form 9h Issue 2 June 2021 Page 108 of 127

¹⁵⁹ Grant, S.M., and Hiscock, W. 2014. Post-capture survival of Atlantic Wolfish (Anarhichas lupus) captured by bottom otter trawl: Can live release programs contribute to the recovery of species at risk? Fish. Res. 151: 169-176. https://www.sciencedirect.com/science/article/abs/pii/S0165783613002816

¹⁶⁰ Reglugerð um (2.) breytingu á reglugerð nr. 468/2013, um nýtingu afla og aukaafurða. https://www.reglugerd.is/reglugerdir/eftir-raduneytum/atvinnuvega--og-nyskopunarraduneyti/nr/22242



Species	Cod gillnets	Longline	Otter trawl	Iceland Institute of Natural History (INH) Red List Classification	Population estimated in INH's 2018 Red List	Annual bycato % removal estimated population*
Northern fulmar (Fulmarus glacialis)	118	3716	0	Endangered	1.2 million pairs	0.14%
Common guillemot (Uria aalge)	434	0	0	Vulnerable	693,000 pairs	0.03%
Northern gannet (Morus bassanus)	0	467	21	Vulnerable	37,000 pairs	0.66%
Brünnich's guillemot (Uria lomvia)	19	0	0	Endangered	327,000 pairs	0.003%
Herring gull (Larus argentatus)	0	111	0	Near Threatened	5,000-10,000 pairs	0.74%
Lesser black-backed gull (Larus fuscus)	0	779	0	Data Missing	42,000 pairs	0.93%
Common loon (Gavia immer)	25	0	0	Vulnerable	279 pairs ¹⁶¹	4.48%
Common eider (Somateria mollissima)	16	0	0	Vulnerable	850,000 birds	0.001%

For all birds but common loon the removals are considered quite limited and unlikely to significantly hinder recovery of these seabirds.

Common Loon

Last assessed in 2018, this species is categorised as Least Concern in the IUCN Red List with a stable global population trend. Wetlands International (2016) estimated the population at 612,000-640,000 individuals. In Europe the breeding population is estimated at 700-1,300 pairs, which equates to 1,400-2,600 mature individuals (BirdLife International 2015). 162

Common loon was the subject of a minor non-conformance during the Re-Assessment audit because the 2014-2016 removal estimates were larger than the most up to date ones (2016-2019 dataset). More specifically, the MFRI provided further clarification about the 2014-2016 dataset on common loon bycatch where they highlighted that the estimate had a large variance based on an actual catch of 3 birds over several years. The birds are only vulnerable to bycatch for part of the year before they move to freshwater for nesting, hence the potential for an overestimate. They also noted that these 3 birds were

Form 9h Issue 2 June 2021 Page 109 of 127

¹⁶¹ Presumably the population is now somewhat larger, as there are about 500 known nesting sites and the nesting is densest in Mýrar, the heaths up from Dalarna, in Húnavatnssýsla and Borgarfjörður, on Skaga, Norður-Slétta, near Mývatn and in Veiðivötn. Source: https://www.ni.is/node/27141

¹⁶² https://www.iucnredlist.org/species/22697842/132607418#population



all caught in the same year, and that there were only 3 birds caught since 2010 when proper reporting started in the MFRI survey (these 3 birds were presumably caught once in 2016). They continued with saying that the estimate would be much lower if they include data from 2017-2019, which has been confirmed during this first surveillance audit through provision of more up to date bycatch information. We also note that the assessment from the Iceland Institute of Natural History (INH) Red List Classification states that the population of common loon in Iceland (currently estimated at 279 pairs) is presumed to be somewhat larger, as there are about 500 known nesting sites and the nesting is densest in Mýrar, the heaths up from Dalarna, in Húnavatnssýsla and Borgarfjörður, on Skaga, Norður-Slétta, near Mývatn and in Veiðivötn.

Because this population is quite small, even very small removals can have negative effects, especially if those happen year after year. However, given that saithe made up an average of 7% of all the Icelandic gillnet catches in the past between 2016 and 2020, the direct contribution of common loon bycatch in the gillnet fisheries responsible for saithe catches can be calculated as (7% of the 4.48% removal) 0.3%. This value is considered here to be not significant (based on the updated bycatch dataset submitted by the MFRI), even when considering the small *G. immer* population.

The assessment team considers the new data is a step in the right direction in terms of continuous risk monitoring for this species and furthermore, because the overall removal by the saithe fishery is considered negligible, the issue is considered closed (although it remains active in the cod fishery assessment which is the most important stock targeted and caught with gillnet gear (i.e. almost 90% of total catches).

Assessment Team Determination on Year-1 (2021) Corrective Evidence

The Assessment Team has determined that the information supplied is sufficient to show adequate progress. In terms of corrective action against timelines, the Assessment Team agreed to continue monitoring the status of this non-conformance until the 4th surveillance using up to date evidence submitted by the Client Group and management authorities, and to ensure the condition is closed within that timeframe.

The non-conformance remains open (i.e. the part relative to spotted wolffish bycatch) and on track towards appropriate closure. The part relating to common loon is considered closed at this 1st surveillance audit in 2021.

The 2nd surveillance activities will review evidence that the corrective actions highlighted above have been carried out.

Year 2 progress (2nd Surveillance, late 2021)

The MFRI gave a landings advice for the 2020/21 season and suggested that fishers would be allowed to discard spotted wolffish as per Regulation 1256/2020¹⁶³ which now allows fishers (starting December 2020) to discard viable (living) spotted wolffish, as opposed to landing it dead, taking advantage of the high post capture survival of this fish. The regulation continues in the 2021/2022 fishing season¹⁶⁴. As per article 1 of this regulation, if spotted wolffish is released, the type and estimated quantity in kilograms released shall be recorded in an electronic catch logbook or the smart device program. Hence the amount

Form 9h Issue 2 June 2021 Page 110 of 127

¹⁶³ Reglugerð um (2.) breytingu á reglugerð nr. 468/2013, um nýtingu afla og aukaafurða.

¹⁶⁴ https://www.hafogvatn.is/static/extras/images/16-spottedwolffish1259438.pdf



caught and landed and the amount caught and released will be recorded. The Client and Fiskistofa both communicated that the logbook system is not properly set up with space to recorded landed and released spotted wolffish and for now, captains are recording the released portion in the comment section of the logbook. There is also work in progress by Trackwell to modify the electronic logbooks to allow for separate recording of landed and released catches. In addition, the MFRI is in the process of measuring the survival of spotted wolffish in Icelandic waters and, in addition to age reading, they hope to potentially develop a recovery plan for the stock. It is expected that the allowance to release live individuals (as opposed to having to land them) will contribute to bringing the catches within TAC as a first step towards stock rebuilding.

The Icelandic fishing season started on the 1st of September and ends on the 31st of August each year. The current landed catch of spotted wolffish as per 2021-22 season that started is 250 tonnes. It is expected that some percentage of the total spotted wolffish caught will be released alive and recorded as such in this season, to avoid landed harvest above the current 2011/22 TAC of 377 tonnes. The 2021/22 season will be the first full fishing season where the full effect of this regulation will be recorded.

Assessment Team Determination on Year-2 Corrective Evidence

The Assessment Team has determined that the information supplied is sufficient to show progress for year 2. The non-conformance remains open and on track towards appropriate closure.

The 3rd surveillance activities will review evidence of implementation of the new spotted wolffish liverelease regulations.

Year 3 progress (3rd Surveillance, late 2022)

Spotted wolffish

Currently, an entry to submit released spotted wolffish in the logbooks is lacking. There is only an entry which is used for landed wolffish, which makes the process of understanding if this species is released alive after the TAC has been met, nearly impossible. This is an issue which hinders verification of implementation for Regulation 1256/2020¹⁶⁵ (starting December 2020) allowing discard viable (living) spotted wolffish, as opposed to landing it dead, taking advantage of the high post capture survival of this fish. The figure reported on the Fiskistofa website are landed values excluding releases, as it has proven difficult to record the released numbers. The total landed catch for the 2021/22 season logged on the Fiskistofa website as of December 2022 was 931 t., close to three times the allowed TAC¹⁶⁶. The 2021/22 season was the first full fishing season where the full effect of this regulation was recorded. According to the above, it is not clear if this new regulation is being observed in the fleet. The MFRI also noted that it has been working on building an assessment model for spotted wolffish that could be used as the basis of advice in the coming years.

Assessment Team Determination on Year-3 Corrective

Evidence

Status: Open, Corrective Actions in place to be reviewed annually in subsequent audits. **Progress is** deemed to be behind schedule and a revised corrective action has been requested from the Client.

Form 9h Issue 2 June 2021 Page 111 of 127

¹⁶⁵ Reglugerð um (2.) breytingu á reglugerð nr. 468/2013, um nýtingu afla og aukaafurða.

¹⁶⁶ https://gamli.fiskistofa.is/veidar/aflaupplysingar/afliallartegundir/



8.1.3 New non-conformances

Not applicable. No new non-conformances have been identified.

8.1.4 New or revised corrective action plans

As detailed in the section above a revised Corrective Action Plan was requested by the Assessment Team to close the identified issue/s (and resulting non-conformance progress behind target) within a reasonable timeline. The client requested an extension to rectify this based on Covid 19 delays in the past two years, which the IRF Scheme Owner approved. Accordingly, GTC granted until the Client Review stage of the upcoming Re-Assessment period for the Client to close the non-conformance/s at hand. The extension allowed one extra year from the originally planned closure timeline (supposed to be end at the 4th surveillance audit in late 2023, now one year later in late 2024).

Revised corrective action plan (CAP) provided on the 14th February 2023 by the Client Group

Form 9h Issue 2 June 2021 Page 112 of 127





Icelandic Commercial Fishery

IRF Client Action Plan

Reference is made to *IRF. Icelandic Cod Commercial Fishery*. 2nd Surveillance Assessment Report by Global Trust, where it is stated that two minor non-conformances are still open.

NC #1: Clause 2.3.2.4 (applies to all 7 fisheries). Although required by legislation, there is evidence of extensive non-reporting/under-reporting of seabirds and marine mammals bycatch such that the Assessment Team cannot be confident that catch amounts by species and fishing area (of marine mammals and seabirds) are estimated and continually recorded in fishing logbooks.

ACTION

By the 4^{th} surveillance audit (expected October 2023), the client has:

- a) Produced and distributed material to all members of Fisheries Iceland on the regulation and the obligation of reporting of seabirds and marine mammals bycatch. This will reach skippers using all types of gears.
- b) Follow-up with a meeting especially with skippers using nets and lines.

Part of this is a cooperation with the Directorate of Fisheries which will start work on improving registration in logbooks, see letter from the CEO of the Directorate of Fisheries.

By the final auditable stage (expected October 2024), Marine and Freshwater Research Institute in Iceland will publish a report on bycatch of seabirds and marine mammals, see letter from the CEO of the MFRI.

NC #2: Clause 3.1.1. (applies to cod, haddock and saithe fishery). There is insufficient evidence that adverse impacts of the (cod, haddock and saithe) fisheries on the following ecosystem components: 1)

Form 9h Issue 2 June 2021 Page 113 of 127



Spotted wolffish, and; 2) Common loon are being considered and appropriately assessed and effectively addressed, consistent with the precautionary approach.

1) Spotted wolffish:

The client can confirm that Trackwell has updated the electronic logbooks and from now on instead of released spotted wolffish being registered in "comment" in logbooks, which is both unpractical for the skipper to register and makes it difficult for MRI to collect the data on released spotted wolffish from the logbookdatabase, there is now in the new and updated version of the logbook, a form for released species in which the skipper can register species and quantity as he does with catch. This logbook is now being installed in vessels.

ACTION

By the 4th surveillance audit (expected October 2023), the client has:

- a) Follow up the updated logbook by urging vessel owners to install the new and updated version
- b) Contacted and set up a meeting with the industry to inform on the importance of releasing live spotted wolffish.
- 2) Common loon

By the 4^{th} surveillance audit (expected October 2023), the client has:

- a) Produced and distributed material to all members of Fisheries Iceland on the regulation and the obligation of reporting of seabirds and marine mammals bycatch. This will reach skippers using all types of gears.
- b) Follow-up with a meeting especially with skippers using nets and lines.

Part of this is a cooperation with the Directorate of Fisheries which will start work on improving registration in logbooks, see letter from the CEO of the Directorate of Fisheries.

By the final auditable stage (expected October 2024), Marine and Freshwater Research Institute in Iceland will publish a report on bycatch of seabirds and marine mammals, see letter from the CEO of the MFRI.

Reykjavík, February 16th 2023

On behalf of Fisheries Iceland,

Hrefna Karlsdóttir

Form 9h Issue 2 June 2021 Page 114 of 127



Support letters from MFRI and Fiskistofa



Date: 15.02.2023 Ref: V2023-02-0106

The Directorate of Fisheries in Iceland received a grant from the Ministry of Food, Agriculture and Fisheries in February 2023 to strengthen monitoring of discards in Icelandic Waters and improving reporting in log-books.

The Marine and Freshwater Research Institute (MFRI) in Iceland is depending on reliable log-books and MFRI has had full access to these data for decades, for scientific purposes. MFRI is cooperating with the Directorate in the above mentioned project where the task of the institute is to evaluate if the level of reporting is sufficient for bycatch species, including seabirds and marine mammals.

It is expected that the outcome of the project will be published in October 2024.

On behalf of the Marine and Freshwater Research Institute,

Porsteinn Sigurosson

Ramadona Og resplanterarium nals og valna

Director

RAMNE & FRESHWATER RESEARCH INSTITUTE

Marine and Freshwater Research Institute | Fornubúðir 5 | 220 Hafnarfjörður | Iceland Tel: +354 575 2000 | hafogvatn@hafogvatn.is

Form 9h Issue 2 June 2021 Page 115 of 127





tel: 569 7900 · fax: 569 7990 email: fiskistofa@fiskistofa.is **fiskistofa.is**

Akureyri 15 February 2023

To whom it may concern

Keeping an electronic catch logbook has been mandatory for all fishing vessels in Iceland since 2020. The Directorate of Fisheries has discovered inaccurate registration in logbooks in some cases, and we aim to improve accuracy of registration in the logbooks. That will be done with improved automatic electronic validation of information on registered catch in the logbooks.

The Directorate of Fisheries received a grant from the Ministry of Food, Agriculture, and Fisheries in February 2023 to strengthen monitoring of discards in Icelandic waters. The focus of that project will be on electronic monitoring and comparison of data. The method used will be comparing data from vessels fishing in the same fishing grounds with and without on-board inspectors to analyse conspicuous differences in registration of catch and bycatch including seabirds and mammals. This methodology, known as case control, consists of a structured comparison of cases where an inspector is present with comparable control cases where inspection did not take place. One aspect of that project is to improve the accuracy of registrations in the catch logbooks that are important for data analysis.

Drones were introduced in the Directorate's surveillance effort in 2021. They have proved to be very effective in identifying discards. The drones are also effective in monitoring discards of birds and mammals and will be used to improve monitoring of the accuracy of catch registration in the logbooks.

Furthermore, the Directorate of Fisheries is now working on streamlining legal procedures regarding violations of logbook registration to better support correct registration. Another part of improving the registration is to put increased emphasis on information sharing and guidance for skippers on the Directorate of Fisheries webpage.

Ögmundur Knútsson PhD CEO Directorate of Fisheries

Form 9h Issue 2 June 2021 Page 116 of 127



Assessment Team determination on the revised CAP

The assessment team has reviewed the provided corrective action plan and support letters from the MFRI and Fiskistofa and is satisfied that implementation of the actions highlighted in those documents would address the non-conforming areas by late 2024, when the non-conformance/s are due to be closed.

Form 9h Issue 2 June 2021 Page 117 of 127



8.1.5 Update on Recommendations

Assessment Teams may make Recommendations in areas where conformity to the RFM Standard could be improved. While Recommendations do not require Corrective Action Plans, the issues highlighted in these recommendations may be reviewed at surveillance audits.

Recommendation 1	
Clause:	3.1.1 and 3.1.2
Recommendation:	Several fisheries management plans (e.g. those for cod, haddock, saithe and redfish) state that it is the policy of the Icelandic government to protect vulnerable marine ecosystems (VMEs). VMEs of particular importance within Iceland include cold water coral communities and hydrothermal vent areas, but also deep-sea sponge aggregations (a threatened and declining habitat, according to OSPAR ¹⁶⁷) and sea-pen fields ¹⁶⁸ . Currently, there are explicit conservation measures for cold water corals and hydrothermal vents (i.e. area closures) but nothing explicit for either deep sea sponge aggregations or sea pen fields. The assessment team recommends that more formal conservation plans/measures are formulated for these VMEs.
Rationale:	These VMEs are not formally protected.
Progress against Recommendation:	The Ministry of Industry and Innovation has begun work on formulating a protection policy for vulnerable bottom ecosystems (or vulnerable marine ecosystems) within the Icelandic economic zone to shape procedures for the protection of fragile benthic ecosystems based on international standards criteria that Iceland is signatory to. The closures that MFRI proposed are being processed at present time (October 2022) by the Ministry of Fisheries. The closures include Hydrothermal vents, Sponge Aggregations mixed with Cauliflower coral ground and Sponge Aggregations on underwater mountains.

9 Recommendations for continued certification

9.1 Certification Recommendation

Following this surveillance audit, the Assessment Team recommends that the fishery be awarded continuing certified against the IRF Responsible Fisheries Management Standard Revision 2.0.

9.2 Certification Committee Determination

The involvement of a Certification's Certification Committee is only required where one or more new non-conformances are raised during a Surveillance Audit.

As no new non-conformances were raised during this Surveillance Audit, the involvement of a Global Trust's Certification Committee is not required; therefore, the above recommendation of the assessment team constitutes a Determination.

Form 9h Issue 2 June 2021 Page 118 of 127

¹⁶⁷ http://www.ices.dk/sites/pub/Publication%20Reports/Advice/2017/2017/Ecosystem_overview-Icelandic_Waters_ecoregion.pdf

¹⁶⁸ https://novasarc.hafogvatn.is/project/



10 References

Agnarsson,S, T. Matthiasson and F. Girya. 2016. Consolidation and distribution of quota holdings in the Icelandic fisheries. Marine Policy, 72:263-270	https://www.sciencedirect.com/science/article/pii/S 0308597X16302238
Althingi. 1996. Act 1996 nr. 57 on the conduct of marine fish stocks.	http://www.althingi.is/lagas/148a/2015112.html
Althingi. 2006. Fisheries Management Act, Lög No. 116 -2006 um stjórn fiskveiða.	https://www.althingi.is/lagas/nuna/2006116.html
Althingi 2022. Lög um breytingu á ýmsum lögum á sviði fiskveiðistjórnar	https://www.althingi.is/altext/stjt/2022.085.html
Althingi. 2017. Act amending the Act on Access to Marine Marine Stocks and the Act on the Directorate of Fisheries (monitoring of weighing license holders).	https://www.althingi.is/altext/stjt/2017.048.html
Althingi. 2018. Act on fishing in Iceland's exclusive fishing zone 1997 no. May 26. Icelandic law, 20 January 2019. Issue 149a.	https://www.althingi.is/lagas/nuna/1997079.html
Althingi. Act 2015 nr. 112 on Marine Research Institute, research and advisory body for sea and water.	https://www.althingi.is/lagas/nuna/2015112.html
Althingi. Act Concerning the Treatment of Commercial Marine Stocks (Act No. 57 1996). Ministry of Business and Innovation.	https://www.althingi.is/lagas/149a/1996057.html
Althingi. Act on a Special Fee for Illegal Marine Catch (1992 nr. 37). Ministry of Business and Innovation.	https://www.althingi.is/lagas/149a/1992037.html
Althingi. Act on the Directorate of Fisheries (1992 no. 36). Ministry of Business and Innovation.	https://www.althingi.is/lagas/149a/1992036.html

Form 9h Issue 2 June 2021 Page 119 of 127



Buhl-Mortensen L., Burgos J. M., Steingrund P., Buhl-Mortensen P., Ólafsdóttir S. H. and Ragnarsson S. A. 2019. Vulnerable marine ecosystems (VMEs) Coral and sponge VMEs in Arctic and sub-Arctic waters - Distribution and threats. TemaNord 2019:519 ISSN 0908-6692 http://dx.doi.org/10.6027/TN2019-519	http://norden.diva- portal.org/smash/get/diva2:1304079/FULLTEXT02.pd f
Burgos JM, Buhl-Mortensen L, Buhl-Mortensen P, Ólafsdóttir SH, Steingrund P, Ragnarsson SÁ and Skagseth Ø. 2020. Predicting the Distribution of Indicator Taxa of Vulnerable Marine Ecosystems in the Arctic and Sub- arctic Waters of the Nordic Seas. Front. Mar. Sci. 7:131. doi: 10.3389/fmars.2020.00131	https://www.frontiersin.org/articles/10.3389/fmars.2 020.00131/full
Collection of laws and regulations in Icelandic fishery, 2021-2022 season.	https://simplebooklet.com/stjrnfiskveia20212022lgo greglugerir
Collette, B., Fernandes, P. & Heessen, H. 2015. Anarhichas minor. The IUCN Red List of Threatened Species 2015: e.T18263655A44739959.	https://www.iucnredlist.org/species/18263655/4473 9959#population
Fiskistofa. 2020 Fiskistofa Annual Report, 2020. Maritime surveillance chapter. Directorate of Fisheries	http://www.fiskistofa.is/media/arsskyrslur/Arsskyrsla Fiskistofu 2020.pdf
Fiskistofa. 2021 Fiskistofa Annual Report, 2021. Maritime surveillance chapter. Directorate of Fisheries	https://www.fiskistofa.is/media/arsskyrslur/arsskyrsl a-2021.pdf
Fiskistofa. 2022. About Fisheries Management.	http://www.fiskistofa.is/fiskveidistjorn/stjornfiskveid a/#Krokaaflamarksbatar
Fiskistofa. 2022. About the Directorate.	http://www.fiskistofa.is/english/about-the-directorate/
Fiskistofa. 2020. Catch composition in cod nets and bottom trawls to detect discards.	http://www.fiskistofa.is/umfiskistofu/frettir/aflasamsetning-i-thorskanetum-og-botnvorpu
Fiskistofa. 2020. Catch logbook - App for electronic catch registration.	http://www.fiskistofa.is/umfiskistofu/frettir/afladagb okin-smaforrit-fyrir-rafraena-skraningu-afla
Fiskistofa. 2022. About Fisheries Management.	http://www.fiskistofa.is/fiskveidistjorn/stjornfiskveid a/#Sveigjanleiki i aflamarkskerfinu
Fiskistofa. 2022. Allocation of catch quotas for the fishing year 2021/2022.	http://www.fiskistofa.is/veidar/aflaheimildir/uthlutadaflamark/
Fiskistofa. 2022. Catch and quota status by fish species.	http://www.fiskistofa.is/english/quotas-and-catches/quota-status-and-catches-of-species-by-vessel/

Form 9h Issue 2 June 2021 Page 120 of 127



Fishiatafa 2022 Catabas of all appairs	http://www.fieldstafe.is/weiden/efferrenh.cincon/effeil
Fiskistofa. 2022. Catches of all species.	http://www.fiskistofa.is/veidar/aflaupplysingar/afliallartegundir/
Fiskistofa. 2022. Closures.	http://www.fiskistofa.is/fiskveidistjorn/veidibann
Fiskistofa. 2022. Cod equivalents.	http://www.fiskistofa.is/fiskveidistjorn/stjornfiskveid
·	a/thorskigildisstudlar/
Fiskistofa. 2022. Fisheries Control Division	http://www.fiskistofa.is/umfiskistofu/starfsemi/veidi
	eftirlitssvid/
Fiskistofa. 2022. Fisheries Management.	http://www.fiskistofa.is/fiskveidistjorn/
Fiskistofa. 2022. Gutting factor.	http://www.fiskistofa.is/fiskveidistjorn/stjornfiskveid
-	a/slaegingarstudlar/
Fiskistofa. 2022. Overview map over closures etc	http://atlas.lmi.is/mapview/?application=haf
(Hafsja).	
Fiskistofa. 2022. Overview of VS catches by species.	http://www.fiskistofa.is/veidar/aflastada/vs-
, ,	afli/vsafli.jsp
Fiskistofa. 2022. Regulatory Closures.	http://www.fiskistofa.is/fiskveidistjorn/veidibann/reg
- '	lugerdarlokanir/
Fiskistofa. 2022. Rules for logbooks.	https://www.fiskistofa.is/fiskveidistjorn/afladagbaek
	<u>ur/</u>
Fiskistofa. 2022. Rules for quotas for small	http://www.fiskistofa.is/veidar/aflaheimildir/byggdak
communiites (Byggdakvoti).	voti/
Fiskistofa. 2022. Rules for small scale near shore	http://www.fiskistofa.is/fiskveidistjorn/umfiskveidistj
fisheries (Strandveidar).	ornunarkerfid/strandveidar/
Fiskistofa. 2022. Transfer of fishing rights.	http://www.fiskistofa.is/eydublod/flutningurveidihei
	milda/
Fiskistofa. The Icelandic Directorate of Fisheries -	http://www.fiskistofa.is/media/utgefid_efni/DOF.pdf
Responsibilities and main tasks.	
Government of Iceland. 2022. Fisheries Management	https://www.government.is/topics/business-and-
main page. Incl. Link to harvest rules.	industry/fisheries-in-iceland/
Government of Iceland. 2022. Government	https://www.government.is/topics/business-and-
statement on international policy.	industry/fisheries-in-iceland/international-policy/
Government of Iceland. 2022. Statement on Fisheries	https://www.government.is/topics/business-and-
Management.	industry/fisheries-in-iceland/fisheries-management/
Government of Iceland. 2022. Collection of laws and	https://www.stjornarradid.is/library/04-
regulations 2022.	Raduneytin/Atvinnuvegaog-
	nyskopunarraduneytid/ANR-
	ymislegt/Stj%c3%b3rn%20fiskvei%c3%b0a%202021-

Form 9h Issue 2 June 2021 Page 121 of 127



	2022%20-%20loka%20- %20rafr%c3%a6n%20%c3%batg%c3%a1fa%20v2.pdf
Guðjón Már Sigurðsson & al. Mælingar á brottkasti þorsks og ýsu 2016-2018	https://www.hafogvatn.is/static/research/files/1608 029972-hv2020-41.pdf
ICES home page	http://www.ices.dk
ICES. 2019. Iceland request to evaluate the current management plan for saithe in Icelandic waters input data and stock assessment	https://ices- library.figshare.com/articles/report/Iceland request to evaluate the current management plan for sai the in Icelandic waters input data and stock asse ssment/18634064
ICES. 2019. Workshop on the Benchmark Assessment and Management Plan Evaluation for Icelandic Haddock and Saithe (WKICEMSE)	library.figshare.com/articles/report/Workshop on the Benchmark Assessment and Management Plan Evaluation for Icelandic Haddock and Saithe WKIC EMSE /19258094
ICES. 2022. NWWG report 2022 Icelandic saithe.	https://ices- library.figshare.com/articles/report/Northwestern W orking Group NWWG /19771381?file=36007535
ICES. 2022. NWWG report.	https://ices- library.figshare.com/articles/report/Northwestern W orking Group NWWG /19771381
ICES. 2022. Icelandic Waters ecoregion –Ecosystem overview. In Report of the ICES Advisory Committee, 2022. ICES Advice 2022, Section 11.1	https://doi.org/10.17895/ices.advice.21731663
ICG. 2022. Icelandic Coast Guard.	http://www.lhg.is/english
Jakobsdóttir K. B., Jón Sólmundsson H. B., Kristinsson K., Ólafsdóttir S. H. og Bogason V. 2020. Protected areas within Iceland's territorial waters and fragile ecosystems. Summary for the Ministry of Industry and Innovation of the available data from areas in the sea around Iceland that have been closed for over 10 years and fishing with demersal gear has been restricted or banned. HV 2021-49	https://www.hafogvatn.is/static/research/files/hv20 20-54.pdf
Manuals for the Icelandic bottom trawl surveys Hafrannsóknir nr. 156.	https://www.hafogvatn.is/static/research/files/fjolrit -156.pdf
MFRI. 'Muppet': Multi Use Pre Programmed Ecosystem Toolbox	https://github.com/Hafro/Muppet HCR/

Form 9h Issue 2 June 2021 Page 122 of 127



MFRI. 2022. 2022 Cod technical report. Marine and Freshwater Research Institute.	https://www.hafogvatn.is/static/extras/images/01- cod_tr_isl1327139.pdf
MFRI. 2022. 2022 Anglerfish advice. Marine and Freshwater Research Institute.	https://www.hafogvatn.is/static/extras/images/20- anglerfish1326038.pdf
MFRI. 2022. 2022 Anglerfish technical report. Marine and Freshwater Research Institute.	https://www.hafogvatn.is/static/extras/images/20- anglerfish_tr1326039.pdf
MFRI. 2022. 2022 Atlantic halibut advice. Marine and Freshwater Research Institute.	https://www.hafogvatn.is/static/extras/images/07-atlantichalibut1325984.pdf
MFRI. 2022. 2022 Atlantic wolffish advice. Marine and Freshwater Research Institute.	https://www.hafogvatn.is/static/extras/images/15-atlanticwolffish1326018.pdf
MFRI. 2022. 2022 Blue Ling advice. Marine and Freshwater Research Institute.	https://www.hafogvatn.is/static/extras/images/18-blueling1326030.pdf
MFRI. 2022. 2022 Blue whiting advice. Marine and Freshwater Research Institute.	https://www.hafogvatn.is/static/extras/images/kolm unni-radgjafarskjal-20221344829.pdf
MFRI. 2022. 2022 Capelin advice. Marine and Freshwater Research Institute.	https://www.hafogvatn.is/static/extras/images/31- capelin-autumn1345531.pdf
MFRI. 2022. 2022 Cod advice. Marine and Freshwater Research Institute.	https://www.hafogvatn.is/static/extras/images/01-cod1325962.pdf
MFRI. 2022. 2022 Dab advice. Marine and Freshwater Research Institute.	https://www.hafogvatn.is/static/extras/images/13-dab1326010.pdf
MFRI. 2022. 2022 Demersal beaked redfish advice. Marine and Freshwater Research Institute.	https://www.hafogvatn.is/static/extras/images/05- demersalsmentella1325976.pdf
MFRI. 2022. 2022 Golden redfish advice. Marine and Freshwater Research Institute.	https://www.hafogvatn.is/static/extras/images/05-goldenredfish1328558.pdf
MFRI. 2022. 2022 Golden redfish technical report. Marine and Freshwater Research Institute.	https://www.hafogvatn.is/static/extras/images/04-goldenredfish_tr1328560.pdf
MFRI. 2022. 2022 Greater silver smelt advice. Marine and Freshwater Research Institute.	https://www.hafogvatn.is/static/extras/images/23-greatersilversmelt1326050.pdf
MFRI. 2022. 2022 Greenland halibut advice. Marine and Freshwater Research Institute.	https://www.hafogvatn.is/static/extras/images/08-greenlandhalibut1325988.pdf
MFRI. 2022. 2022 Haddock advice. Marine and Freshwater Research Institute.	https://www.hafogvatn.is/static/extras/images/02-haddock1325964.pdf
MFRI. 2022. 2022 Haddock technical report. Marine and Freshwater Research Institute.	https://www.hafogvatn.is/static/extras/images/02- haddock_tr1325965.pdf

Form 9h Issue 2 June 2021 Page 123 of 127



MFRI. 2021. 2021 harbour seal advice. Marine and Freshwater Research Institute.	https://www.hafogvatn.is/static/extras/images/radgj of-landselur20201286028.pdf
MFRI. 2022. 2022 Herring advice. Marine and Freshwater Research Institute.	https://www.hafogvatn.is/static/extras/images/22- herring1326046.pdf
MFRI. 2022. 2022 Herring technical report. Marine and Freshwater Research Institute.	https://www.hafogvatn.is/static/extras/images/22- herring_tr1326047.pdf
MFRI. 2022. 2022 Lemon sole advice. Marine and Freshwater Research Institute.	https://www.hafogvatn.is/static/extras/images/10-lemonsole1325996.pdf
MFRI. 2022. 2022 Ling advice. Marine and Freshwater Research Institute.	https://www.hafogvatn.is/static/extras/images/17-ling1326026.pdf
MFRI. 2022. 2022 Ling technical report. Marine and Freshwater Research Institute.	https://www.hafogvatn.is/static/extras/images/17- ling_tr1326027.pdf
MFRI. 2022. 2022 Mackerel advice. Marine and Freshwater Research Institute.	https://www.hafogvatn.is/static/extras/images/makr ill-radgjafarskjal-20221344831.pdf
MFRI. 2022. 2022 Megrim technical report. Marine and Freshwater Research Institute.	https://www.hafogvatn.is/static/extras/images/12- megrim_tr1259422.pdf
MFRI. 2022. 2022 Megrim advice. Marine and Freshwater Research Institute.	https://www.hafogvatn.is/static/extras/images/12- megrim1326006.pdf
MFRI. 2022. 2022 Plaice advice. Marine and Freshwater Research Institute.	https://www.hafogvatn.is/static/extras/images/09-plaice1325992.pdf
MFRI. 2022. 2022 Saithe advice. Marine and Freshwater Research Institute.	https://www.hafogvatn.is/static/extras/images/03-saithe1325968.pdf
MFRI. 2022. 2022 Saithe technical report. Marine and Freshwater Research Institute.	https://www.hafogvatn.is/static/extras/images/03-saithe_tr1325969.pdf
MFRI. 2021. 2021 harbour seal advice. Marine and Freshwater Research Institute.	https://www.hafogvatn.is/static/extras/images/radgi of-landselur20201286028.pdf
MFRI. 2022. 2022 Spotted wolffish advice. Marine and Freshwater Research Institute.	https://www.hafogvatn.is/static/extras/images/16-spottedwolffish1326022.pdf
MFRI. 2022. 2022 Spotted wolffish technical report. Marine and Freshwater Research Institute.	https://www.hafogvatn.is/static/extras/images/16-spottedwolffish_tr1326023.pdf
MFRI. 2022. 2022 Starry Ray advice. Marine and Freshwater Research Institute.	https://www.hafogvatn.is/static/extras/images/24- starryray1326054.pdf
MFRI. 2022. 2022 Tusk advice. Marine and Freshwater Research Institute.	https://www.hafogvatn.is/static/extras/images/19- tusk1326034.pdf
MFRI. 2022. 2022 Tusk technical report. Marine and Freshwater Research Institute.	https://www.hafogvatn.is/static/extras/images/19- tusk_tr1326035.pdf

Form 9h Issue 2 June 2021 Page 124 of 127



MFRI. 2022. 2022 Whiting advice. Marine and	https://www.hafogvatn.is/static/extras/images/21-	
Freshwater Research Institute.	whiting1326042.pdf	
MFRI. 2022. 2022 Witch advice. Marine and	https://www.hafogvatn.is/static/extras/images/11-	
Freshwater Research Institute.	witch1326076.pdf	
MFRI. 2022. MFRI Organisational Chart. Marine and	https://www.hafogvatn.is/static/files/enska/skipurit	
Freshwater Research Institute.	hafrannsoknastofnun_enska.pdf	
Trestitutes research institutes	<u>narramiseknasternarr enskarpar</u>	
MEDI 2022 Cooked manning Marine Decemb	https://www.hafamiatusia/on/usasauah/saahad	
MFRI. 2022. Seabed mapping. Marine Research	https://www.hafogvatn.is/en/research/seabed-	
Institute.	mapping	
MII. 2020. Regulation 1256/2020 on (2nd)	https://www.reglugerd.is/reglugerdir/eftir-	
amendment to Regulation no. 468/2013, on the	raduneytum/atvinnuvegaog-	
utilization of catch and by-products (spotted wolffish	nyskopunarraduneyti/nr/22242	
live release). Ministry of Industry and Innovation		
MII. 2020. Regulation 298/2020 on registration and	https://www.reglugerd.is/reglugerdir/eftir-	
electronic submission of catch information (via App).	raduneytum/atvinnuvegaog-	
Ministry of Industry and Innovation	nyskopunarraduneyti/nr/21887	
Willistry of maustry and millovation	Trystopullationality (1) Thy 21007	
MII. 2020. Regulation 726/2020 on commercial	https://www.reglugerd.is/reglugerdir/eftir-	
fishing in the fishing year 2020/2021. Ministry of	raduneytum/atvinnuvegaog-	
Industry and Innovation.	nyskopunarraduneyti/nr/0726-2020	
MRI. 2010. Manuals for the Icelandic bottom trawl	http://www.hafro.is/Bokasafn/Timarit/fjolrit-156.pdf	
surveys in spring and autumn. Hafrannsóknir nr. 156.	ittp://www.narro.is/boxasarri/Timarry/joint-150.pur	
Marine Research Institute.		
NAMMCO (2019). Report of the NAMMCO Scientific	https://nammco.no/wp-	
Committee Working Group on Harbour Porpoise, 19-	content/uploads/2019/02/final-report hpwg-	
22 March, Copenhagen, Denmark.	2019.pdf	
NAMMCO-North Atlantic Marine Mammal	https://nammco.no/wp-	
Commission (2022). Report of the Scientific	content/uploads/2023/01/final-report-hpwg-	
Committee Working Group on Harbour Porpoise.	2022 with-exsum.pdf	
November 2022, Oslo, Norway.		
Nordic Council of Ministers. 2021. Vulnerable marine	http://norden.diva-	
ecosystems (VMEs) Coral and sponge VMEs in Arctic	portal.org/smash/get/diva2:1304079/FULLTEXT02.pd	
and sub-Arctic waters – Distribution and threats.	<u>f</u>	
Ólafsdóttir S. H., Ragnarsson S. A., Burgos J. M.,	https://www.hafogvatn.is/static/research/files/hv20	
Hjörleifsson H., Jakobsdóttir K og Þórðarson G. 2021.	<u>21-50.pdf</u>	
Protection of fragile benthic ecosystems. Summary of		
information and evaluation of five factors is concern		
sensitive bottom ecosystems for the Ministry of		
Industry and Innovation. HV 2021-50		

Form 9h Issue 2 June 2021 Page 125 of 127



Oostdijk, Maartje, Conor Byrne, Gunnar Stefánsson, Maria J. Santos, Pamela J. Wood (2020). Catch—quota matching allowances balance economic and ecological targets in a fishery managed by individual transferable quota Proceedings of the National Academy of Sciences Oct 2020, 117 (40) 24771-24777;	https://www.pnas.org/content/117/40/24771
Regulation 743/2002. Reglugerð um möskvastærðir- og utbúnað varpna til veiða á botnfiski, rækju og humri. (Mesh size and technical regulations in	https://www.reglugerd.is/reglugerdir/eftir- raduneytum/atvinnuvegaog- nyskopunarraduneyti/nr/4032
bottom trawl for demersal fish, shrips and nephrops.)	
Regulation 460/2022. Reglugerð um strandveiðar fiskveiðiárið 2021/2022. Regulation on coastal fishing.	https://island.is/reglugerdir/nr/0460-2022
Regulation 745/2016. Reglugerð um vigtunog	https://www.reglugerd.is/reglugerdir/eftir-
skráningu sjávarafla. Regulation on weighing	raduneytum/sjavarutvegsraduneyti/nr/20213
Regulation rn. 660/2019. Detailed rules for	https://www.reglugerd.is/reglugerdir/eftir-
permanent closures for long line	raduneytum/atvinnuvegaog- nyskopunarraduneyti/nr/21661
Regulation rn. 660/2019. Detailed rules for	https://www.reglugerd.is/reglugerdir/eftir-
permanent closures for trawl	raduneytum/atvinnuvegaog- nyskopunarraduneyti/nr/21660
Vefbirting. 2021. Fisheries Regulation 2021-2022.	https://www.stjornarradid.is/efst-a-baugi/frettir/stok-frett/2021/09/23/Stjorn-fiskveida-2021-2022-Log-og-reglugerdir/

Form 9h Issue 2 June 2021 Page 126 of 127



11 Appendices

11.1 Appendix 1 – Assessment Team Bios

11.1.1 Assessment Team Bios

Based on the technical expertise required to carry out this assessment, an Assessment Team was selected as follows.

Vito Romito, Lead Assessor

Vito has 10 years of expertise in fisheries certification and is an ISO14001 Certified Lead Auditor and MSC FCR v.2.0 and FCP v.2.1 approved Fisheries Team Leader for SAI Global with extensive experience in ecosystems effects of fisheries. Vito received a BSc (Honours) in Ecology and a MSc in Tropical Coastal Management from Newcastle University (U.K.), in between which he worked for a year in Tanzania, carrying out comparative biodiversity assessments of pristine and dynamited coral reef ecosystems around the Mafia Island Marine Park. For five years he worked at Global Trust Certification/ later SAI Global as Lead Assessor for all the fishery assessments in Alaska, Iceland and Louisiana. Vito has also carried out several IFFO forage fisheries assessments in Chile, Peru, Europe and other various pre-assessments in Atlantic and Pacific Canada. To date, Vito has headed and conducted dozens of assessments involving 40+ different species including salmonid, groundfish, pelagic, flatfish, crustacean and cephalopod species in Europe, North and South America, and SE Asia. For three years, as a senior fisheries consultant and then manager with RS Standards Ltd., he was involved in the development and testing of a Data Deficient Fisheries framework and v.2.0 fisheries standard for the ASMI Alaska RFM Scheme, and IFFO RS Improver/FIP projects related to South East Asia multispecies bottom trawl fisheries. Vito re-joined the SAI Global Fisheries Team in 2018 and has since been involved in MSC and RFM fisheries assessments in Canada, New England, Iceland, Alaska and Louisiana, the Baltic Sea, Ireland and Italy.

Dankert Skagen, Assessor

Dankert retired from the Institute of Marine Research (IMR), Bergen in 2010, where he worked for 22 years. His responsibilities included stock assessment, multispecies work, in particular in the North Sea, work connected to the introduction of the precautionary approach in fisheries and more recently, on development of harvest control rules and management strategies.

He was leader of the IMR research program for population dynamics and multispecies investigations in 1996-97 and for the development of new assessment tools for North-East arctic cod in 1998-99 and the assessment package TASACS in 2007-08. In addition, he has developed several programs for simulating harvest control rules that are commonly used in fisheries management today. Within ICES, he has participated in a wide range of working groups and has been chairman of several of them, including the Study Group of Management Strategies. He was chairman of the Resource Management Committee for 3 years and member of ACFM for 7 years. Dankert has been involved with sustainability assessment of Icelandic fisheries for 10 years.

Form 9h Issue 2 June 2021 Page 127 of 127