

Iceland Responsible Fisheries (IRF) Certification Programme

1st Surveillance Assessment Report

Of The

Icelandic Golden Redfish Commercial Fishery

Facilitated By

Iceland Responsible Fisheries Foundation (IRFF)

Assessors: Vito Romito, Lead Assessor

Dankert Skagen, Assessor

Report Code: ICE/RED/002.1/2021

Date: 22nd June 2021



3rd Floor, Block 3, Quayside Business Park, Mill Street, Dundalk, Co. Louth, Ireland. T: + 353 42 932 0912



Table of Contents

Ta	ble of Contentsble of Contents	2
	t of Figures	
Lis i	t of Tables	
•	Conformance against the IRFF Standard V2	
	Recommendations	8
ii	Assessment Team Details	10
1	Introduction	
	1.1. Recommendations of the Assessment Team	
2 3	Fishery Applicant Details Proposed Unit(s) of Assessment and Certification	
4	Surveillance Meetings	
5	Conformity statement	
6	Conformance Criteria Fundamental Clauses for Surveillance Reporting	
	Clause 1.1 – Fisheries Management System and Plan for Stock Assessment, Research, Advice and I	
	Controls	
	Clause 1.2 – Research and Assessment	25
	Clause 1.3 – Stock under Consideration, Harvesting Policy and the Precautionary Approach	31
	Clause 1.3.1 – The Precautionary Approach	31
	Clause 1.3.2 – Management targets and limits	33
	Clause 1.3.2.1 – Harvesting rate and fishing mortality	33
	Clause 1.3.2.2 – Stock biomass	34
	Clause 1.3.2.3 – Stock biology and life-cycle (Structure and resilience)	35
	Clause 1.4 – External Scientific Review	38
	Clause 1.5 – Advice and Decisions on TAC	39
	7.2. Section 2: Compliance and Monitoring	41
	Clause 2.1 – Implementation, Compliance, Monitoring, Surveillance and Control	41
	Clause 2.2 – Concordance between actual Catch and allowable Catch	49
	Clause 2.3 – Monitoring and Control	52
	Clause 2.3.1 – Vessel registration and catch quotas	52
	Clause 2.3.2 – Fishing vessel monitoring and control systems	54
	Clause 2.3.3 – Catches are subtracted from relevant quotas	61
	Clause 2.3.4 – Rules are enforced	63
	Clause 2.3.5 – Analysis is carried out	
	7.3. Section 3: Ecosystem Considerations	
	Clause 3.1 – Guiding Principle	
	Habitat effect of the fishery - updates	
	Icelandic marine ecosystem updates	91

	Clause	e 3.2 – Specific Criteria	93		
	Clause	e 3.2.1 – Information gathering and advice	93		
	Clause	23.2.2 – By-catch and discards	96		
	Clause	2.2.3 – Habitat Considerations	99		
	Clause	2.2.4 – Foodweb Considerations	102		
	Clause	e 3.2.5 – Precautionary Considerations	103		
8		ormance specific to agreed corrective action plansnmendations			
9 8 9	Futui	osed, new non-conformances and new corrective action plans re Surveillance Actions t signed acceptance of the action plan	111		
10	Reco	mmendation and Determination	112		
11 References					
	15.2	Clause 1.1.6	126		
	15.3	Clause 2.1.2	127		
	15.4	Clause 2.3.2.17	128		
	15.5	Clause 3.2.1.2	129		
	15.6	Clause 3.2.2.4	131		

List of Figures

Figure 1. Schematic overview of closed areas for protection of juvenile S. norvegicus in Icelandic water	rs (ICES
Division Va). These areas are either closed permanently or temporarily. The blue area is closed all year	ar long;
the red area is only open during the night or from 20:00–08:00 from October 1 to April 1 to allow fish	ning for
saithe; the brown area is open for bottom trawling during the night or from 20:00 to 08:00; the green	area is
open for bottom trawling February 1 to April 15; the yellow area is closed for bottom-trawl fishery fro	m June
1 to October 31. From the Stock annex	28
Figure 2. Trawl stations in the bottom trawl surveys. The stations is similar from year to year, with onl	y smal
deviations.: Left: Spring survey. Right: Autumn survey	28
Figure 3. Trawl stations and coverage area for the German redfish survey in East Greenland	29
Figure 4. Retrospective analysis of SSB (right) and F (left) in the assessment of Golden redfish	29
Figure 5. SSB-recruitment pairs 1971-2018 according to the 2020 assessment. Recruitment is at age 5	34
Figure 6. Distribution of catches of golden redfish in Icelandic waters in 2004 – 2019	36
Figure 7. Schematic overview of closed areas for protection of juvenile S. norvegicus in Icelandic water	rs (ICES
Division Va). These areas are either closed permanently or temporarily. The blue area is closed all year	ar long
the red area is only open during the night or from 20:00–08:00 from October 1 to April 1 to allow fish	ning for
saithe; the brown area is open for bottom trawling during the night or from 20:00 to 08:00; the green	area is
open for bottom trawling February 1 to April 15; the yellow area is closed for bottom-trawl fishery fro	m June
1 to October 31. From the Stock annex	37
Figure 8. TACs and catches.	40
Figure 9. Overall number of ICG inspection from 1988 to 2020. Source: provided by the ICG during the r	emote
audit, January 2021	47
Figure 10. Air surveillance by four different Icelandic assets from 2015 to 2020. Samtals is the total. S	ource:
provided by the ICG during the remote audit, January 2021	47
Figure 11. Overview of ICG infringement reports in 2015 2020. Source: provided by the ICG during the r	emote
audit, January 2021	48
Figure 12. TACs and catches.	51
Figure 13. Schematic outlining the inputs which make up the integrated Monitoring, Control and Surve	eillance
(MCS) system in Iceland (Source: presentation entitled Iceland's application for membership of t	
Chapter 13, 28 February Icelandic Coast Guard ERS/VMS/AIS)	
Figure 14. Golden redfish TACs and catches.	65
Figure 15. Icelandic cod harvest rate and biomass.	67
Figure 16. Icelandic haddock harvest rate and biomass	
Figure 17. Icelandic saithe harvest rate and biomass	
Figure 18. Icelandic demersal beaked redfish biomass. Red horizontal lines indicate average biomass	
for 2015–2017 and for 2018–2019 used in the advice calculations	69
Figure 19. Greenland halibut harvest rate and biomass	69
Figure 20. Ling harvest rate and biomass	
Figure 21. Starry skate harvest rate and biomass.	
Figure 22. Atlantic wolffish harvest rate and biomass.	
Figure 23. Spotted wolffish harvest rate and biomass	71
Figure 24. Greater silver smelt harvest rate and biomass	
Figure 25. Plaice harvest rate and biomass.	
Figure 26. Norway lobster harvest rate and biomass	
Figure 27. Lemon sole harvest rate and biomass.	
Figure 28. Witch harvest rate and biomass	74

Figure 29. Tusk harvest rate and biomass74
Figure 30. Anglerfish harvest rate and biomass
Figure 31. Megrim. Total biomass indices (upper left) and harvestable biomass indices 40 cm) (upper, right) biomass indices of larger ind. 53 cm) (lower left) and juvenile abundance indices (≤2 0 cm) lower right from
the spring survey (blue) from 1985 and autumn survey (red) from 1996, along with the standard deviation
Figure 32. Catches by gear type, IS-SMB juvenile (≤20 cm) and biomass (≥40 cm) indices, and Fproxy. Grey
areas represent 95% CI. Red horizontal lines indicate average biomass indices for 2016–2018 and 2019–2020 used to calculate the advice.
Figure 33. Blue ling. Catches in Icelandic waters by gear type and catches in Greenlandic waters, IS-SMF juvenile (≤40 cm) and biomass (≥40 cm) indices, and Fproxy. Grey areas represent 95% CI. Red horizonta
lines indicate average biomass indices for 2015–2017 and for 2018–2019 used in the advice calculations. 78
Figure 34. Leaf scale gulper shark caught in the annual autumn survey. Source: MFRI, January 2021 84 Figure 35. Grey skate caught in the annual spring survey. Source: MFRI, January 2021
Figure 36. Catch by gear type, IS-SMB juvenile (≤30 cm) and biomass (≥40 cm) indices. Grey areas represent
95% CI
targeting demersal fish, shrimp, and Norway lobster in 2000, 2008, 2012, and 2018
Figure 38. Permanent closures around Iceland. Source: 2020 ICES Icelandic Waters ecoregion – Fisheries
overviews
Figure 39. Temporary Nephrops fishing Closures in Icelandic waters as of November 2018
Figure 40. Permanent closures around Iceland. Source: 2020 ICES Icelandic Waters ecoregion – Fisheries
overviews99
Figure 41. Temporary Nephrops fishing Closures in Icelandic waters as of November 2018 100
Figure 42. Icelandic Waters ecoregion overview with the major regional pressures, human activities, and state
of the ecosystem components. The width of lines indicates the relative importance of individual links (the
scaled strength of pressures should be understood as a relevant strength between the human activities listed
and not as an assessment of the actual pressure on the ecosystem)104
List of Tables
Table 1. Fishery applicant details 13
Table 2. Unit of Assessment (UoA)14
Table 3. Unit of Certification
Table 4. 1st Surveillance remote audit meetings carried out for the cod, haddock, saithe, Golden redfish, ling tusk and ISS herring fisheries
Table 5. Reference points for golden redfish, as currently (2017) defined by ICES
Table 6. Recommended TAC, national TAC, and catches (tonnes). Note that catch in Icelandic waters is by
fishing year whereas catch in other areas and total catch is by calendar year
Table 7. Short term closures in Iceland for the years 2018-2020.
, Table 8. Directorate inspector days on fishing vessels in 2017-2018 (Source: Directorate of Fisheries, January
2021 remote audit)
Table 9. Fiskistofa suspected violations in 2020. Source: Fiskistofa 2020 Annual Report
Table 10. Fiskistofa penalties and follow up for suspected violations in 2020. Source: Fiskistofa 2020 Annua Report45
Table 11. Season 2019/2020, VS catches. Source Fiskistofa

Table 12. Bycatch of marine mammals and seabirds by gear type in 2016-2019 as reported b	y the fishing
fleet. Source MFRI, January 2021	78
Table 13. Estimates of annual bycatch of marine mammals and seabirds by gear type and area for	or the period
2016-2019. Numbers are shown raised by effort, but observed animals are shown in brackets. S	Source MFRI,
January 2021	79
Table 14. Estimates of annual bycatch removal of seabirds species	82
Table 15. Total number of specimens of benthic animals in each division and their number	within each
subgroup within the divisions in the cruises from 2016 to 2018	89
Table 16. Corals and fungi registered during the MFRI trawl survey between 2016 and 2018	90
Table 17. Short term closures in Iceland for the years 2018-2020	100
Table 18. Key future surveillance actions	111

i Summary and Recommendations

The Fisheries Association of Iceland on behalf of the Federation of Icelandic Fishing Vessel Owners (LÍÚ), the Federation of Icelandic Fish Processing Plants (SF) and the National Association of Small Boat Owners, Iceland (NASBO) requested an assessment of the Icelandic golden redfish (*Sebastes norvegicus*) commercial fishery to the FAO-Based Icelandic Responsible Fisheries Management (IRF) Certification Programme. Re-certification was granted the 3rd July 2019. The purpose of the Programme is to provide the fishing industry with a "Certification of Responsible Fisheries Management" at the highest level of market acceptance. Certification to the Programme demonstrates a commitment that will communicate to customers and consumers the responsibility of fishermen and fisheries management authorities and the provenance of Icelandic fish. The Iceland Responsible Fisheries Foundation, established in February 2011, owns and operates the brand of Iceland Responsible Fisheries.

The Certification Programme is accredited to the international standard ISO/IEC 17065, confirming that consistent, competent and independent certification practices are applied. Formal ISO/IEC 17065 accreditation by an IAF (International Accreditation Forum) Accreditation body gives the Programme formal recognition (since September 2014) and a credibility position in the International marketplace and ensures that products certified under the Programme are identified at a recognised level of assurance. Demonstration of compliance is verified through a rigorous assessment by a competent, third party, accredited certification body, Global Trust Certification. The assessment was conducted by a team of Global Trust appointed Assessors comprising of internal staff and externally contracted fishery experts. Details of the assessment team are provided in Appendix 1.

The unit of certification includes the Icelandic Golden redfish (*Sebastes norvegicus*) commercial fishery, under state management by the Icelandic Ministry of Industries and Innovation, fished directly by demersal trawl (main gear), long-line, gill net, Danish seine net, and hook and line by small vessel gear, and indirectly with Nephrops, shrimp and pelagic trawls and purse seines within Iceland's 200 nautical miles Exclusive Economic Zone (EEZ).

This Assessment report comprises the 1st Surveillance Report for Icelandic golden redfish. Therefore, this report monitors for any changes in the management regime, regulations and their implementation, stock assessment and status, and wider ecosystem considerations since the re-assessment in 2019¹. Ultimately this assessment evaluates whether current practices in the management of the golden redfish fishery remain consistent with criteria contained in Revision 2.0 of the IRF Standard. The assessment was conducted according to the Global Trust procedures for FAO-Based IRFM certification using Version 2.0 of the IRFM Standard (July 2016)².

The assessment team recommends that the management system of the applicant fishery, the Icelandic Golden redfish (Sebastes norvegicus) commercial fishery under state management by the Icelandic Ministry of Industries and Innovation, fished directly by demersal trawl (principal gear), long-line, gill net, Danish seine net, and hook and line by small vessel gear, and indirectly with Nephrops trawls, shrimp trawls, pelagic trawls and purse seines within Iceland's 200 nautical miles Exclusive Economic Zone (EEZ), is granted continued certification.

¹ https://www.responsiblefisheries.is/media/1/form-9e-irf-icelandic-redfish-re-assessment-final-certification-report-july-2019.pdf

² https://www.responsiblefisheries.is/media/1/irfm-standard-revision-2.0-final-2.pdf

Conformance against the IRFF Standard V2

During the 4th surveillance³ and re-assessment⁴ audit of this fishery in 2019 (of the first certification cycle), all clauses but one was found to be in full conformance. In this respect, one minor non-conformance was identified against clause 2.3.2.4 of the IRFM Standard (V2), relating to the appropriate recording of marine mammal and seabird bycatch data in fishing logbooks. Progress against this NCs for this 1st Surveillance is on track. Details have been provided in <u>Section 8 Performance specific to agreed corrective action plans</u>. No new non-conformances were identified during the 1st Surveillance audit.

Summary Evidence is provided at the beginning of each Clause.

Recommendations

The Assessment Team has also issued a number of formal Recommendations for the Client Group to consider.

Recommendation #1 (relating to clause 1.1.9.2). The Assessment Team recommends that the golden redfish FMP should specify that if SSB falls below Blim, additional management action should be taken, depending on the conditions prevailing, with the objective of bringing the stock back to more sustainable levels, above the Blim threshold, within an appropriate timeframe, given that the Icelandic government is in the position to take action as and if needed. This is aligned to and mirrors the ICES recommendation that a safety rule should be added (to the FMP) should SSB falls well below Blim (ICES 2014 Golden Redfish Special Request).

Recommendation #2 (relating to clause 1.5.4). The Assessment Team recommends that the Faroes catches of golden redfish be taken more formally into account through a formal catch sharing agreement, as it currently exist between Iceland and Greenland, or equivalent, and *evaluated* through simulations as part of the next golden redfish benchmark evaluation.

Recommendation #3 (relating to clause 1.5.8). The Assessment Team recommends that the issue of yearly TAC overshooting (due to flexibility measures and other allowances in Iceland) is formally addressed at, and accounted for at the next management plan revision, and that the harvest control rule is evaluated through simulation by addressing the implementation bias (resulting in TAC overshooting) in the order of magnitude experienced in recent years.

Recommendation #4 (relating to clause 3.1.1 and 3.1.2)

Several fisheries management plans (e.g. those for cod, haddock, saithe and redfish) state that it is the policy of the Icelandic government to protect vulnerable marine ecosystems (VMEs). VMEs of particular importance within Iceland include cold water coral communities and hydrothermal vent areas, but also deep-sea sponge aggregations (a threatened and declining habitat, according to OSPAR⁵) and sea-pen fields⁶. Currently, there are explicit conservation measures for cold water corals and hydrothermal vents (i.e. area closures) but nothing explicit for either deep sea sponge aggregations or sea pen fields. The assessment team recommends that more formal conservation plans/measures are formulated for these VMEs.

https://www.responsiblefisheries.is/media/1/form-9h-irf-icelandic-golden-redfish-4th-surveillance-2018final.pdf

 $^{{\}color{blue} {}^4} \underline{\text{https://www.responsible fisheries.is/media/1/form-9e-irf-icelandic-red fish-re-assessment-final-certification-report-july-2019.pdf}$

⁵ http://www.ices.dk/sites/pub/Publication%20Reports/Advice/2017/2017/Ecosystem_overview-Icelandic_Waters_ecoregion.pdf

⁶ https://novasarc.hafogvatn.is/project/

It is noted that the issues highlighted in these recommendations will be reviewed in subsequent surveillance audits, and that some of these have the potential to develop into non-conformances if the issues persist or worsen.

ii Assessment Team Details

Vito Romito, Lead Assessor

NSF International/Global Trust Certification Ltd. Quayside Business Centre, Dundalk, Co. Louth, Ireland.

T: +353 (0)42 9320912 E-mail: <u>vromito@nsf.org</u>

Dankert Skagen, MD, Assessor

Fisheries Science Consultant Fjellveien 96, 5019 Bergen, Norway

Website: www.dwsk.net

1 Introduction

This surveillance assessment of the Icelandic Golden redfish commercial fishery fulfils part of the procedure for the continuing certification of the fishery to the Iceland Responsible Fisheries Programme (hereafter IRF Programme). The IRF Programme is a voluntary program for Icelandic fisheries initially established by the Fisheries Association of Iceland (FAI) and now owned and administered by the Iceland Responsible Fisheries Foundation (IRFF). The IRFF was established in February 2011 and operates on a cost basis, as a non-profit organisation.

IRFF wishes to provide the Icelandic fishing industry with a "Certification of Responsible Fisheries Management" at the highest level of market acceptance. The purpose of the Programme is to provide Certification to requirements under the Programme that demonstrates a commitment that will communicate to customers and consumers the responsibility of fishermen and fisheries management authorities and the provenance of Icelandic fish.

This Surveillance Report comprises the 1st Surveillance Report for Icelandic Golden redfish (year 2021). Therefore, this report monitors for any changes in the management regime, regulations and their implementation, stock assessment and status, and wider ecosystem considerations since the previous audit, the 2019 Re-Assessment⁷.

The assessment was conducted according to the Global Trust procedures for FAO-Based IRFM certification using Revision 2.0 of the IRFM Standard (July 2016). The IRFM Standard is based on the 1995 FAO Code of Conduct for Responsible Fisheries and on the FAO Guidelines for the Eco-labelling of Fish and Fishery Products from Marine Capture Fisheries adopted in 2005 and amended/extended in 2009, which in turn are based on the current suite of agreed international instruments addressing fisheries.

The Assessment is based on the 3 major Sections of responsible fisheries management, as outlined in Revision 2.0 of the IRFM Standard, namely:

Section 1: Fisheries Management
Section 2: Compliance and Monitoring
Section 3: Ecosystem Considerations

-

https://www.responsiblefisheries.is/media/1/form-9e-irf-icelandic-redfish-re-assessment-final-certification-report-july-2019.pdf

1.1. Recommendations of the Assessment Team

The assessment team recommends that the management system of the applicant fishery, the Icelandic Golden redfish (Sebastes norvegicus) commercial fishery under state management by the Icelandic Ministry of Industries and Innovation, fished directly by demersal trawl (principal gear), long-line, gill net, Danish seine net, and hook and line by small vessel gear, and indirectly with Nephrops trawls, shrimp trawls, pelagic trawls and purse seines within Iceland's 200 nautical miles Exclusive Economic Zone (EEZ), is granted continued certification.

Fishery Applicant Details

Table 1. Fishery applicant details.

	able 1. Fishery applicant details.					
	Applicant Contact Information					
Organisation/	Company Name:	Samtök fyrirtækja í sjávarútvegi (SFS) (Fisheries Iceland)				
Date:		November 2020				
Address:	Building:					
	Street:	Borgartún 35				
	City:	Reykjavík				
	Country:	Iceland				
	Postal Code:					
Phone:		(354) 591 0300				
Web:		<u>www.sfs.is</u>				
Contact perso	n:	Heiðrún Lind Marteinsdóttir				
Position:		CEO				
E-mail Addres	s	heidrun@sfs.is				
Applicant Con	tact Information					
Organisation/	Company Name:	The National Association of Small Boat Owners, Iceland (NASBO)				
Date:		November 2020				
Address:	Building:					
	Street:	Hverfisgötu 105				
	City:	101 Reykjavik				
	Country:	Iceland				
Postal Code:		IS-101				
Phone:		(354) 552 7922				
Web:		<u>www.smabatar.is</u>				
Contact perso	n:	Örn Pálsson				
Position:		Managing Director				
E-mail Addres	S	orn@smabatar.is				

3 Proposed Unit(s) of Assessment and Certification

The applicant Unit of Assessment (UoA) (i.e., what is to be assessed) is described by the following:

Table 2. Unit of Assessment (UoA).

Unit of Asses	sment (UoA) 1- Golder	redfish		
Species	Common name:	Golden redfish (Gullkarfi)		
Species:	Latin name:	Sebastes norvegicus		
Geographical	Area(s)	Iceland 200-mile EEZ within FAO Fishing Area 27		
Stock(s)		Golden redfish in ICES Divisions 5 and 14		
Management System		Ministry of Industries and Innovation (Iceland)		
Fishing gear(s)/method(s)		Demersal trawl (principal gear);		
		Nephrops trawl;		
		Long-line;		
		Gears from other Icelandic fisheries legally landing golden redfish *		

^{*} Comprised of all other gears contributing <1% to total Icelandic landings of the target species.

The applicant Unit of Certification (UoC) (i.e., what is to be covered by the certificate if all Units of Assessment listed above meet the required standard) is described by the following:

Table 3. Unit of Certification.

Unit of Certifi	ication (UoC) 1 - Golde	n redfish		
Species	Common name:	Golden redfish (Gullkarfi)		
Species:	Latin name:	Sebastes norvegicus		
Geographical Area(s)		Iceland 200-mile EEZ within FAO Fishing Area 27		
Stock(s)		Golden redfish in ICES Divisions 5 and 14		
Management System		Ministry of Industries and Innovation (Iceland)		
Fishing gear(s)/method(s)		Demersal trawl (principal gear);		
		Nephrops trawl;		
		Long-line;		
		Gears from other Icelandic fisheries legally landing golden redfish *		

^{*} Comprised of all other gears contributing <1% to total Icelandic landings of the target species.

4 Surveillance Meetings

The remote audit for this fishery was conducted from the 11th to the 13th of January 2021. The video call with key Icelandic stakeholders was organized to cover all the certified fisheries under the Icelandic RFM program (concurrently), and included cod, haddock, saithe, Golden redfish, ling, tusk and ISS herring.

Table 4. 1st Surveillance remote audit meetings carried out for the cod, haddock, saithe, Golden redfish, ling, tusk and ISS herring fisheries.

	Organization			
Date	and Location	Representative		Main Topics of Discussion
Monday	Fisheries Ice-	The Client (opening	1.	Brief review or key highlights of the 2019/2020 fishing season for cod,
January	land & IRFF	meeting)		haddock, saithe, golden redfish, ling, tusk and ISS herring.
11 th 2021,		Kristján Þórarinsson,	2.	Icelandic cod discards have increased trawl (highest on record). Rea-
10:00 am	Video call	Fisheries Iceland		son?
		Finnur Gardarsson,	3.	Any significant changes in the management system, key laws or regula-
		IRF Foundation		tions in the past 12-18 months?
			4.	MFRI and ICES advice in 2020.
		GT Assessment Team:		Any updates from the day to day operations of the large and small fleet
		Vito Romito		sectors?
		Dankert Skagen	6.	Plans for revisiting/updating Fishery Management Plans?
			7.	Corrective Action relating to Non-Conformance 1: Although required by
				legislation, there is evidence of extensive non-reporting/under-report-
				ing of seabirds and marine mammals bycatch such that the Assessment
				Team cannot be confident that catch amounts by species and fishing
				area (of marine mammals and seabirds) are estimated and continually
				recorded in fishing logbooks. Regarding NC 1, what are the updates,
			0	new information or developments addressing the issue? Corrective Action relating to Non-Conformance 2: There is insufficient
			8.	evidence that adverse impacts of the cod, haddock and saithe fisheries
				on the following ecosystem components:
				- Spotted wolffish, and;
				- Common loon
				are being considered and appropriately assessed and effectively ad-
				dressed, consistent with the precautionary approach.
				Regarding NC 2, what are the key developments regarding spotted
				wolffish and common loon?
			9.	A smartphone app has been in development for some time by the Di-
				rectorate of Fisheries to facilitate recording of marine mammal and
				seabirds' bycatch in smaller vessels. Updates on this item?
			10.	Weighing (Fiskistofa). We highlighted in previous assessment reports
				key findings from the Icelandic National Audit Office (NAO) report from
				December 20188, noting that more quantitative data are needed to
				substantiate the conclusions that discards are low and that there are
				few irregularities in connection with re-weighing of catches after de-ic-
				ing. Are you aware of any updates or developments in the past 12-18
				months relating to this item?
			11.	Updates on the use of use bycatch mitigation measures on longline
				fisheries (e.g. tori lines, night settings, acoustic devices) for gillnetters
				(e.g. pingers trials, actual deployment, other) and for trawlers (escape
				panels, excluder devices, bobbins, rock hoppers) or equivalent prac-
				tices? To what extent are such bycatch reduction devices / practices
				used in these fisheries? Updates?

⁸ https://rikisendurskodun.is/wp-content/uploads/2019/01/Eftirlit-Fiskistofu-Stjornsysluuttekt.pdf

-

Date	Organization and Location	Representative	Main Topics of Discussion
			12. Any other changes or updates of mention for the 7 fisheries in question that may relate to day to day operations and industry activities, management, research, assessment and advice, or mitigation of ecosystem effects of fisheries we should discuss?
Monday 11 th January 2021, 1.00 pm	Iceland Coast Guard Video call	(ICG) Björgólfur H. Ingason: Chief Controller, Jón Árni Árnason: Con- troller	 Enforcement Laws and Regulations. In the past 12 months, have there been any significant amendments or changes to Icelandic fisheries laws regulations with a bearing on enforcement activities? Has the level of resources and monitoring effort remained the same or has it changed in past 1-2 years? Have there been changes over 2019/2020 in the systems or patrolling vessels used for enforcement (i.e. new vessels or other)? How many airborne fisheries patrol hours have been conducted over the last fishing season? Any other updates regarding enforcement assets (e.g. drones)? Or use of other electronic reporting systems? Boardings rate and type/ number of violations recorded (in the most recent year/season)? What are the most commonly occurring violations? Is enforcement data available by gear type or fishery (i.e. for cod, haddock, saithe, golden redfish, ling, tusk, herring under assessment)? Foreign vessels boarded? How many prosecutions and reprimands made against skippers did these activities (overall enforcement activities) result in? Are there many violations of fishermen fishing over their TAC? Enforcement of, and levels of compliance with, logbook reporting of in teractions/bycatch between seabirds and marine mammal (especially in gillnets, longlines and trawl gear)? Updates and changes in the past 1-years? Any prosecutions for failing to report bycatch? Have there been any major changes in overall violation/compliance rate in the past 2-3 years? What is checked when vessels are boarded (gear specs, catch composition, logbook vs actual catches, other)? Reporting requirements and or issues with lost fishing gear (e.g. long-line, gillnets)? Any changes to the range of monetary and operational penalties for in fractions to fisheries regulations? Are there any repeating offenders in Icelandic waters? Any instances of serious IUU fishi
Tuesday 12 th January 2021, 2.00 pm	Marine and Freshwater Research Insti- tute (MFRI) Video call	Marine and Freshwater Research Institute (MFRI) Bjarki Elvarsson: Providing stock assessment expertise; Guðjón Már Sigurðsson: Providing bycatch interactions expertise; Steinunn Hilma Ólafsdóttir: Providing ecosystem and benthic	 developments/information in distributions and in causes? Difference between bottom trawl surveys: For many stocks fitting to each of the surveys give different results. The problem exists for several stocks and has been raised on various occasions, but is something being done to understand the cause better?

Date	Organization and Location	Representative		Main Topics of Discussion
		Dankert Skagen	10.	Sampling: Maps showing the location of catches and of samples are very useful but reveal that in some cases that important hot spots in the fishery apparently do not get covered by the sampling. In particular, that is the case in some long line fisheries, for example for cod (like we see in Figure 9 in the MFRI cod report), but also for other stocks. Is this a concern? Would that for example make the fitting to length distributions uncertain? Any thoughts about improvements? We are aware of the system where samples are requested more or less automatically when a certain amount has been caught. Does it always work? Does it operate on fleet basis or area basis or just on total catch?
				Adherence to the ICES stock annex (SA) procedures. Are there any other deviations from the latest approved SA than the extension of the age range in survey data for cod?
				Status of benchmarks and harvest rule revisions. An overview of plans for all the 7 stocks would be useful. If there already are plans for changes, that would be useful to know.
			14.	Discards: We note the increasing trend, in particular for trawl. Why does this happen?? Any new information? Are there indications of trends after the last year examined (2017-2018)? Any plans for new approaches both to enforcement and to measurement.
				Spotted wolffish: Is the recruitment failure for that stock real? Is there some clear understanding of the causes? How strong is the need to protect the stock? Ideas for feasible measures to protect it?
				Non Conformances (NCs): 2 NCs were identified in previous IRF Full Assessments or carried over from the 4 th Surveillance cycle in 2018. Non Conformance 1: <i>Although required by legislation, there is evidence</i> of output
				of extensive non-reporting/under-reporting of seabirds and marine mammals bycatch such that the Assessment Team cannot be confident that catch amounts by species and fishing area (of marine mammals and seabirds) are estimated and continually recorded in fishing logbooks. Regarding NC 1, are there updates, new information or developments addressing the issue?
			18.	Non Conformance 2: There is insufficient evidence that adverse impacts of the cod, haddock and saithe fisheries on the following ecosystem components: Spotted wolffish, and; Common loon; are being considered and appropriately assessed and effectively addressed, consistent with the precautionary approach. Regarding NC 2, what are the key developments regarding spotted wolffish (e.g. relating to research activities and/or live releases in the fishery)? Furthermore, is the seabird bycatch information for 2017-2019 available for sharing? This item was mentioned as part of the corrective action plan provided to review the most current bycatch rates for common loon (which were said to show lower rates than previous estimates), and other seabirds.
			19.	Any new studies or report on Endangered, Threatened and Protected (ETP) species interactions as it relates to the fisheries under assessment?
				Recent known interactions between the fisheries under assessment and the following: basking sharks and leafscale gulper sharks? Can the assessment team be provided with total catch in numbers of
			Z1.	Can the assessment team be provided with total catch in numbers of Grey skate (<i>Dipturus flossada / batis</i>) for the latest available MFRI survey? Any additional updates on the state of this endangered species / complex?
			22.	What survey abundance or status updates can be provided regarding vulnerable/ETP species: 1) Atlantic halibut, 2) dogfish, 3) Greenland shark and 4) porbeagle shark?
			23.	Have there been any recent interactions with Blue whales and Northern right whales for the fisheries under assessment?

Date	Organization and Location	Representative	Main Topics of Discussion
			 24. Updates on the use of use bycatch mitigation measures on longline fisheries (e.g., tori lines, night settings, acoustic devices) for gillnetters (e.g., pingers trials, actual deployment, other) and for trawlers (escape panels, excluder devices, bobbins, rock hoppers) or equivalent practices? To what extent are such bycatch reduction devices / practices used in these fisheries? 25. Harbour porpoise updates, status and management? The 2019 NAMMCO SC report® indicated that modelling work related to assessment of potential effects of by-catch on harbour porpoises (and coastal seals) around Iceland is being undertaken by an international expert group in relation to implementation of the US Marine Mammal Protection Act import provisions. Updates on this work? 26. Do you have updated bycatch information in Icelandic fisheries (e.g. coagillnets, lumpfish nets, other gear) of harbour porpoise, harbour seals grey seals, harp, ringed, hooded and bearded seals for the most recent 2 3 years in table/figure format? 27. A smartphone app has been in development for some time by the Direct torate of Fisheries to facilitate recording of marine mammal and seabirds' bycatch in smaller vessels? Updates? 28. Any updated MFRI reports on the by-catch of seabirds and marine mammals in Icelandic fisheries (not relating to lumpfish)? 29. Coral areas. Any updates or new closures in the past 12-18 months? 30. Bycatch of sponges are recorded during bi-annual groundfish surveys allowing managers to estimate the distribution of mass sponge occurrences. Is there an index of past occurrence that can be provided to the assessment team? Any updates on management measures specific to conservation of sponge communities? 31. Hydrothermal vents. Any updates or new closures in the past 12-18 months? 32. Mapping the distribution of benthic assemblages and habitats which are considered to be sensitive to trawling disturbances. Such information was deemed important marin
Wednesday 13 th January 2021, 10.00 am	Directorate of Fisheries / Fiskistofa Video call	Fisheries Directorate Porsteinn Hilmarsson, Head of Services and information Sævar Guðmundsson Department Manager GT Assessment Team: Vito Romito Dankert Skagen	 Brief review or key highlights of the 2019/2020 fishing season for cod, haddock, saithe, golden redfish, ling, tusk and ISS herring. Any key issue or updates from a Fiskistofa perspective? Any significant changes in the management system, key laws or regulations in the past 12-18 months? Any changes or updates of mention within Fiskistofa in the past 12-18 months? Any changes or updates in technical measures and effort controls or controls for the demersal and pelagic fisheries under assessment (e.g. powers to spatially / temporally limit gear types and fishing areas, prevent fishing in areas with high catches of undersized fish, minimum lega sizes etc)?

⁹ https://nammco.no/wp-content/uploads/2017/01/final-report_sc26-2019_rev230120.pdf

Date	Organization	Representative	Main Topics of Discussion		
	and Location		5.	Any new or updated closed areas within the Icelandic EEZ in the past 12-	
			э.	18 months?	
			6.	Any changes to the Fiskistofa website or the way information, data and	
				reports are presented online?	
			7.	Is there an update / substitute document for fishing regulations booklet	
				http://vefbirting.oddi.is/raduneyti/fiskveidar2018 ?	
			8.	How many days have directorate inspectors spent on board of fishing	
				vessels in the last 2 fishing seasons for which information is available?	
				What is the average inspector coverage % on bottom / pelagic trawlers,	
			۵	longliners, gillnetters, purse seiners? Monitoring of loss valued species including elasmobranchs — is this	
			9.	Monitoring of less valued species including elasmobranchs – is this something you had planned for 2020?`	
			15.	Weighing. We discussed previously a report from the Icelandic Nationa	
				Audit Office (NAO) from 2018, noting that more quantitative data are needed to substantiate the conclusions that rate if discards are low and that there are few irregularities in connection with re-weighing of catches after de-icing in Iceland. In continuing to review actions implemented to improve some of the shortcoming identified in the report, has there been progress and updates to deal with this issue in the past 18 months?	
			16.	Act No. 57/1996 empowers the Fisheries Directorate to monitor all weighing by a weighing license holder for a period of up to six weeks in cases where monitoring of the weighing license holder by the Directorate detects a significant deviation of the percentage of ice in the vessel's catch in a particular fish species, compared to the average ice per-	
				centage for that vessel, has this measured been applied in 2019 and 2020? Are there examples of this?	
			17.	Overfishing of quotas/deviation from TAC: Over the years, we have got a fair understanding of how that is possible within the legal framework, but a fresh overview of the various transfers would be useful. That also	
			18.	includes catches outside the ordinary ITQ system. Corrective Action relating to Non-Conformance 1 (applicable to all certified fisheries): Although required by legislation, there is evidence of extensive non-reporting (under-reporting of sephirds and marine mammals).	
				tensive non-reporting/under-reporting of seabirds and marine mammals bycatch such that the Assessment Team cannot be confident that catch amounts by species and fishing area (of marine mammals and seabirds) are estimated and continually recorded in fishing logbooks. Regarding NC 1, are there updates, new information or developments addressing the issue? Has the compliance of fishermen recording of such interactions in logbooks changed in the past 12-24 months? A smartphone app has been in development for some time by the Directorate of Fisheries to facilitate recording of marine mammal and seabirds' bycatch in smaller vessels? Has the app been rolled out?	
			19.	Corrective Action relating to Non-Conformance 2: There is insufficient evidence that adverse impacts of the cod, haddock and saithe fisheries on the following ecosystem components: Spotted wolffish and Common loon; are being considered and appropriately assessed and effectively addressed, consistent with the precautionary approach. Regarding Spotted wolffish: How can the quotas be overfished so much within the legal constraints? Is this an example of quota transfers hitting vulnerable stocks or are other mechanisms more important? Any plans for amending rules that allow overfishing? How for it it to change the possible to	
			20.	ing rules that allow overfishing? How far is it technically possible to avoid bycatches of spotted wolffish, in particular in the long line fishery? According to section 2 of Act no. 57/1996, concerning the treatment of commercial marine stocks, discard of catches is prohibited. However, minor exceptions include: a) Non-value catches and b) Heads and other refuse from working or processing. What species or species groups are considered non value catches?	
			21.	Collaboration between the Coast Guard and Fiskistofa relating to fisheries monitoring and enforcement activities. Updates for the past 12-18 months?	

Date	Organization and Location	Representative	Main Topics of Discussion
			 22. Updates on the use of use bycatch mitigation measures on longline fisheries (e.g. tori lines, night settings, acoustic devices) for gillnetters (e.g. pingers trials, actual deployment, other) and for trawlers (escape panels, excluder devices, bobbins, rock hoppers) or equivalent practices? To what extent are such bycatch reduction devices / practices used in these fisheries? Updates? 23. Any other changes or updates of mention for the 7 fisheries in question that may relate to day to day operations and monitoring activities, from a Fiskistofa perspective that we should discuss?

5 Conformity statement

The assessment team recommends that the management system of the applicant fishery, the Icelandic Golden redfish (Sebastes norvegicus) commercial fishery under state management by the Icelandic Ministry of Industries and Innovation, fished directly by demersal trawl (principal gear), long-line, gill net, Danish seine net, and hook and line by small vessel gear, and indirectly with Nephrops trawls, shrimp trawls, pelagic trawls and purse seines within Iceland's 200 nautical miles Exclusive Economic Zone (EEZ), is granted continued certification.

6 Conformance Criteria Fundamental Clauses for Surveillance Reporting

7.1. Section 1: Fishery Management

Clause 1.1 – Fisheries Management System and Plan for Stock Assessment, Research, Advice and Harvest Controls

Supporting Clauses:	1.1.1, 1.1.2, 1.1.3, 1.1.4, 1.1.5, 1.1.6 , 1.1.7, 1.1.8 and sub-clauses, 1.1.9 and sub-clauses, 1.1.10 and sub-clauses					
Important Note:	Clause 1.1.5 and Clause 1.1.6 are new to IRFM Standard v2.0 and are scored separately in Appendix 2.					
	Text added to 1.1.10.5	in IRFM Standard	d v2.0: "and relev e	ant authorities."		
	Clause 1.1.10.5 (minor	change) – wordi	ng change only no c	hange to intent of Clause.		
Clause Guid- ance:	There shall be a structured and effective fisheries management system, with objectives including the limiting of total annual catches for the stock under consideration. Accordingly, appropriate management measures for the conservation and management of the stock shall be adopted and effectively implemented by the competent authorities. Fishing for the "stock under consideration "shall be managed by the competent authorities in accordance with a documented and publicly available Fisheries Management Plan.					
Evidence Rat- ing:	Low 🗌	Medium ☐ High [✓]				
Non-con- formance:	Critical 🗌	Major 🗌	Minor 🗌	None 🗸		

SUMMARY EVIDENCE

Iceland has a well-established marine policy, specified in legislation, on the structure of fisheries management and its practical implementation. The Ministry of Industries and Innovation is the principal management organization responsible for Icelandic fisheries. The Directorate of Fisheries is responsible for the implementation of Fishery Regulations on behalf of the Ministry. The Icelandic Coast Guard performs sea and air patrols of Iceland's 200-mile exclusive economic zone and 12-mile territorial waters, and monitoring of fishing within the zone in consultation with the Marine and Freshwater Research Institute and Ministry of Industries and Innovation. The Marine and Freshwater Research Institute conducts a wide range of marine research and provides the Ministry with scientific advice. The stock is managed according to a management plan, approved by ICES, that has been in place since 2014. The main management measures include TACs in an ITQ system, discard ban, area closures to protect undersized and spawning fish and mesh size regulations.

Due to the ongoing Covid-19 epidemic, Iceland in 2020 did not take part in ICES meetings but relied on its own assessment and advice, following the standards approved by ICES.

EVIDENCE

Iceland has an established Marine Policy and a structured management system¹⁰ covering all commercial species, including golden redfish ¹¹. There is a principal Act (*last amendment No 116/2006*)¹² and a number of supporting Acts and Regulations for the management of the fishery.¹³ Article 1 in the principal act states the overall objective for Icelandic fisheries management: *The exploitable marine stocks of the Icelandic fishing banks are the common property of the Icelandic nation. The objective of this Act is to promote their conservation and efficient utilisation, thereby ensuring stable employment and settlement throughout Iceland.*

https://www.government.is/topics/business-and-industry/fisheries-in-iceland/fisheries-management/

Form 9h Issue 1 August 2018

¹⁰ http://www.fiskistofa.is/english/fisheries-management/

^{11 &}lt;a href="https://www.government.is/topics/business-and-industry/fisheries-in-iceland/">https://www.government.is/topics/business-and-industry/fisheries-in-iceland/ and

¹² https://www.althingi.is/lagas/nuna/2006116.html

¹³ https://vefbirting.prentmetoddi.is/raduneyti/stjorn_fiskveida_2020-21/66/

Policies incorporate a number of International Agreements and declarations¹⁴, including; UN Convention of the Law of the Sea, Agenda 21 of the Rio Declaration, FAO Code of Conduct for Responsible Fisheries and the International Plan of Action to prevent, deter and eliminate Illegal, Unregulated and Unreported Fishing.

There are a number of inter-related government agencies within the system under the direction of the Ministry of Industries and Innovation which has ultimate responsibility.

The Ministry of Industries and Innovation¹⁵ in Iceland is the principal management organization responsible for Icelandic fisheries and has the ultimate responsibility for fisheries management. They act according to law issued by the parliament (Althingi), and according to advice from the Marine and Freshwater Research Institute (MFRI). The ministry now (after 2012) covers all sectors of ordinary business and economic activity. Two ministers share the responsibilities, one for fisheries and agriculture and one for tourism, industry and innovation. Overall responsibilities in the fisheries sector include:

- Fisheries Management
- Research, conservation and utilization of fish stocks, other living marine resources of the ocean and the seabed and management of areas where these resources can be harvested
- Research and control of production and import of fisheries products
- Mariculture of marine species
- Supporting the research, development and innovation in the fisheries sector

The executive body is the **Fisheries Directorate (Fiskistofa)**¹⁶, which is responsible for the implementation of Fishery Regulations on behalf of the Ministry. A large part of the at sea surveillance falls directly under the responsibility of the Icelandic Coast Guard. Key functions of the Directorate of Fisheries include:

- Implementation of regulations
- Collection and collation of fishery catch data
- Supporting research, survey work
- Supporting Coastguard and surveillance activities
- Managing and policing the Icelandic ITQ system

The Icelandic Coast Guard (ICG)¹⁷ is responsible for control at sea, both of the catches and the quality of the vessels. It performs sea and air patrols of Iceland's 200-mile exclusive economic zone and 12-mile territorial waters, and monitoring of fishing within the zone in consultation with the Marine and Freshwater Research Institute and Ministry of Industries and Innovation. The Coast Guard operates the Icelandic Maritime Traffic Service within its operations centre which has a key role in ensuring safety at sea, but can also take action if the behaviour of a fishing vessels is unusual.

The Marine and Freshwater Research Institute (MFRI)¹⁸ conducts a wide range of marine research and now provides the Ministry with scientific advice as Marine Research Institute (MRI) did previously. MFRI was established on July 1, 2016 as a result of a merger of two inveterate Icelandic research institutes, the Institute of Freshwater Fisheries (founded in 1946), and the MRI (founded in 1965). MFRI has wide international cooperation in all major fields of marine science, as indicated by its publication record²⁰.

Limiting the total annual catch of golden redfish is achieved primarily by an annual TAC. The TAC is set by the Ministry taking advice from MFRI, which is responsible for collecting and analysing scientific data on

 $¹⁴ Ministry \ \ statement \ \ on \ \ international \ \ obligations: \ \ https://www.government.is/topics/business-and-industry/fisheries-in-ice-land/international-policy/$

¹⁵ Home page ministry: http://eng.atvinnuvegaraduneyti.is/

¹⁶ http://www.fiskistofa.is/english

¹⁷ http://www.lhg.is/english

¹⁸ https://www.hafogvatn.is

¹⁹ http://www.althingi.is/lagas/nuna/2015112.html

²⁰ https://www.hafogvatn.is/is/midlun/utgafa/ritaskra

the stock. Management also includes fora for consultation with stakeholders. The overall TAC is distributed on vessels as individual transferable quotas (ITQ), managed by the Directorate. The ITQ system has evolved gradually in Icelandic fisheries management and was fully implemented in 1990. The legal basis for the ITQ system is the principal fisheries management act (116/2006)²¹. The main elements are:

- Each vessel is assigned a quota share (%) in each stock, initially based primarily on catch history over a reference period.
- The annual allowable catch for each vessel from each stock is obtained by multiplying the TAC of the year and the vessel's quota share (as a proportion).
- Quotas can be transferred between vessels; this applies both to quota shares and annual catch allotments, and in some cases between species. Quota transfer is mainly intended to promote rationalisation and thus increase profitability in the industry.
- To reduce the incentive for high-grading, undersized fish that is caught has to be sold. Only part of the catch is subtracted from the quota. The fisher gets a strongly reduced price and the surplus goes to a fund to promote scientific work of the MFRI.

A coastal fishery is permitted under quotas aside from the ITQ system: Coastal fishing allocations are²² not based on vessels' quota share; have a limited amount and have a series of applicable provisions²³. These are designed to support local communities. General fishing permits are of two types, a general fishing permit with a catch quota and a general fishing permit with a hook-and-line catch quota²⁴.

Supportive measures include area closures (temporary and permanent) and gear restrictions. There is extensive control and monitoring of landings. Discards are prohibited, as discussed in Section 1.2.

Normally, the MFRI advice is based on calculations done within the framework of ICES (The International Council for Exploration of the Sea) by the ICES North-Western Working Group (NWWG), according to standards approved by ICES in regular benchmark assessments since 2012²⁵. ICES provides advice, which normally, but not necessarily is followed by MFRI and subsequently by the Ministry. The ministry also seeks advice from ICES on management plans.

In 2020, because of the ongoing Covid 19 epidemic, Iceland skipped participation in NWWG and the ICES advisory process for all Icelandic stocks²⁶, and relied on assessments performed by the MFRI. The advice was made by MFRI according to the management plan, following ICES standards.

There is a management plan in place for most commercial stocks, including golden redfish, with a general objective is stated as: *The management strategy for Icelandic fish stocks, in general, is to maintain the exploitation rate at the level which is consistent with the Precautionary Approach and that generates maximum sustainable yield (MSY) in the long term.*²⁷ When harvest rules have been established, as for golden redfish, the Ministry recognizes an obligation to set the TAC accordingly. The current management plan for golden redfish was introduced in 2014, after having been examined and approved by ICES.^{28,} The plan is publicly available ²⁹.

²¹ https://www.althingi.is/lagas/nuna/2006116.html

^{22 &}lt;a href="http://www.fiskistofa.is/veidar/aflaheimildir/byggdakvoti/">http://www.fiskistofa.is/veidar/aflaheimildir/byggdakvoti/

^{23 &}lt;a href="http://www.fiskistofa.is/fiskveidistjorn/umfiskveidistjornunarkerfid/strandveidar/">http://www.fiskistofa.is/fiskveidistjorn/umfiskveidistjorn/umfiskveidistjornunarkerfid/strandveidar/

²⁴ https://www.sciencedirect.com/science/article/pii/S0308597X16302238

²⁵ http://www.ices.dk/sites/pub/Publication%20Reports/Expert%20Group%20Re-

port/acom/2012/WKRED%202012/wkred 2012.pdf; Section 5.

²⁶http://www.ices.dk/sites/pub/Publication%20Reports/Expert%20Group%20Report/Fisheries%20Resources%20Steering%20Group/2020/NWWG/03%20NWWG%202020%20Report%20-%20Sec%2001%20Introduction.pdf

^{27 &}lt;a href="https://www.government.is/topics/business-and-industry/fisheries-in-iceland/">https://www.government.is/topics/business-and-industry/fisheries-in-iceland/

²⁸http://www.ices.dk/sites/pub/Publication%20Reports/Advice/2014/Special%20Requests/Iceland Faroe Islands Greenland Evaluation of Itmp for golden redfish.pdf

²⁹ https://www.government.is/topics/business-and-industry/fisheries-in-iceland/

Clause 1.2 - Research and Assessment

Supporting Clauses:	1.2.1, 1.2.2, 1.2.3, 1.2.4 and sub-clauses, 1.2.5, 1.2.6, 1.2.7				
Important Note:	Clause 1.2.1: Text added (Bold) in IRFM Standard v2.0: "A competent research institute or arrangement shall collect and/or compile the necessary data and carry out scientific research and assessment of the state of fish stocks and the condition of the ecosystem. Research results shall be made public in a timely and readily understood fashion." Minor change – Dissemination of research results addressed specifically below.				
Clause Guid- ance:	The relevant data collected/compiled by the relevant authorities shall be appropriate to the chosen method of stock assessment and sufficient for its execution, in line with assessing the size and/or productivity of the fish stock(s) under consideration. The determination of suitable conservation and management measures shall include or take account of total fishing mortality from all sources (including discards, incidental mortality and catches in other fisheries). Furthermore, there shall be active collaboration with international scientific organizations for stock assessment activities and review, and, in cases where the stock under consideration is a shared stock or a straddling stock or a highly migratory stock, there shall be scientific cooperation at the relevant bilateral, regional or international level for obtaining data and/or conducting stock assessments and/or providing advice, as appropriate.				
Evidence Rating:	Low 🗌	Medium 🔲		High 🔽	
Non-con- formance:	Critical	Major		None 🗸	

SUMMARY EVIDENCE

There is an established assessment method (Gadget) for the Golden redfish stock, which is approved by ICES. The assessment is based on landings and length distributions from the commercial catches (Greenland, Iceland and the Faroes) and length disaggregated survey indices from the Icelandic spring groundfish survey, the German groundfish survey in East Greenland and supplementary data from the Icelandic ground fish survey in the autumn. Catch numbers at length are obtained by combining landings statistics with samples from the landings, obtained through an organized sampling regime. Discards are considered to be negligible and are not included in the assessment. The assessment is normally done within ICES by the North-Western Working Group. Due to the ongoing Covid-19 epidemic, Iceland in 2020 did not take part in ICES meetings but relied on its own assessment and advice, following the standards approved by ICES. International review is through ICES. There is an agreement to set aside 10% of the recommended TAC for East Greenland. A similar agreement is not in place with the Faroes. Iceland also has a broad international cooperation on matters relevant to the fishery in several other organisations.

EVIDENCE

Assessment method

The current assessment method and the data that go into the assessment are described in the ICES Stock Annex for Golden redfish (*Sebastes norvegicus*) Icelandic and Greenland waters ³⁰. The assessment unit as defined by ICES covers ICES subareas 5, 6, 12, and 14 (Iceland and Faroes grounds, West of Scotland, North of Azores, East of Greenland). The majority (~90%) of the fishery takes place in Icelandic waters, the rest is mostly in East Greenland and in Faroese waters. Golden redfish in these areas is regarded as one stock and data covering these areas are included in the assessment. Catches in Subarea 6 and 12 (West of Scotland and North of Azores) have traditionally been reported by ICES as part of this stock. They are minor (< 100 tonnes

³⁰ http://ices.dk/sites/pub/Publication%20Reports/Stock%20Annexes/2019/reg.27.561214 SA.pdf

in most years since 2007, coming from Subarea 6), and are not considered in the assessment and management.

In 2020, due to the Covid-19 epidemic, the involvement of ICES was reduced. The NWWG prepared a report on Golden redfish,³¹ including an updated assessment, but the ICES advice was restricted to applying the current harvest rule to the updated assessment. As usual, Iceland presented an assessment³² and provided advice³³ on its own. The procedures approved by ICES were followed without change, and the results were identical.

The assessment is done with the Gadget software, which has a combined age-length disaggregated forward projecting population model that is fitted to observations by the maximum likelihood approach. As such, it is versatile with respect to which data to use, but the data must be sufficient both in content and in quality to reliably estimate the key model parameters that characterize the time course of stock abundance and mortality. The method as currently used was approved by ICES at a combined benchmark and management plan evaluation in 2014³⁴, which implies that the data are regarded as sufficient for the method. The model operates on 3 commercial fleets, for which there are data on the length distribution and total landings. Two survey index series are used, as a length disaggregated abundance indices.

The specific data that are used are:

- Length distributions from the commercial catches (Greenland, Iceland and the Faroese) in two cm length groups.
- Length disaggregated survey indices (from the Icelandic spring groundfish survey (IS-SMB) and German groundfish survey in East Greenland combined) in two cm length group 19–54 cm
- Age-length keys from the Icelandic groundfish survey in October (IS-SMH): 1996–recent year. Based on two cm length groups.
- Age-length keys from the Icelandic commercial catch 1995–recent year. Based on two cm length groups.
- Mean length-at-age in IS-SMH.
- Mean length-at-age in Icelandic commercial catches.
- Landings by six month period.

Further, a fixed natural mortality (0.05 for most lengths, but 0.10 for the largest (oldest)) fish is assumed.

The model estimates the following parameters:

- The number of fish when simulation starts.
- Recruitment each year.
- Two parameters for the growth equation.
- Parameter β of the beta-binomial distribution controlling the spread of the length distributions.
- The selection pattern for the commercial catches. Two parameters for each fleet.

Commercial catch data

Iceland

The majority of the catches are taken by Icelandic vessels in Icelandic waters. Landings in Iceland are restricted to authorized ports where the amounts landed are recorded by authorized weighers³⁵. Previously, redfish was landed as such, and split by species by a quite complex procedure based on samples. Splitting of catches on species is now (since 2010/11) done routinely at sea in the Icelandic fishery, and redfish is landed

Form 9h Issue 1 August 2018

 $[\]frac{\text{http://www.ices.dk/sites/pub/Publication%20Reports/Expert%20Group%20Report/Fisheries%20Resources%20Steering%20Group/2020/NWWG/21%20NWWG%202020%20Report%20-%20Sec%2019%20Golden%20redfish%20(Sebastes%20norvegicus%20in%20subareas%205,%206%20and%2014.pdf}$

^{32 &}lt;a href="https://www.hafogvatn.is/static/extras/images/05-goldenredfish_tr1206856.pdf">https://www.hafogvatn.is/static/extras/images/05-goldenredfish_tr1206856.pdf

³³ https://www.hafogvatn.is/static/extras/images/05-goldenredfish-11206958.pdf

^{34 &}lt;a href="http://www.ices.dk/sites/pub/Publication%20Reports/Advice/2014/Special%20Requests/Iceland">http://www.ices.dk/sites/pub/Publication%20Reports/Advice/2014/Special%20Requests/Iceland Faroe Islands Greenland Evaluation of https://www.ices.dk/sites/pub/Publication%20Reports/Advice/2014/Special%20Requests/Iceland Faroe Islands Greenland Evaluation of https://www.ices.dk/sites/pub/Publication%20Reports/Advice/2014/Special%20Requests/Iceland Faroe Islands Greenland Evaluation of https://www.ices.dk/sites/pub/Publication%20Reports/Advice/2014/Special%20Requests/Iceland Faroe Islands Greenland Evaluation of <a href="https://www.ices.dk/sites/pub/Publication%20Reports/Advice/2014/Special%20Report

^{35 &}lt;a href="https://www.reglugerd.is/reglugerdir/eftir-raduneytum/sjavarutvegsraduneyti/nr/20213">https://www.reglugerd.is/reglugerdir/eftir-raduneytum/sjavarutvegsraduneyti/nr/20213

by species. Separating by species is regarded as easy when the fish is at fishable size (> 30 cm). The present method for recording redfish catches has been verified by the previous splitting procedure, and found to be satisfactory³⁶: While the official landings in 2012 were 42,937 t, a split based on samples would have given 42,153 t. The Icelandic landings data are assembled in a database that is managed by the Directorate of Fisheries and used as catch data in the assessment.

Greenland

Management of redfish in Greenland waters is by the Greenland Ministry of Fisheries, Hunting and Agriculture. The catches of redfish in Greenland waters have varied over the years. There was a substantial fishery by foreign fleets around 1980, amounting to $15,000 \, t - 30,000 \, t$. Since 1995 the catches in Greenland waters were very small and there was no directed fishery for redfish. A directed fishery was opened in 2008 in restricted areas and/or seasons, with restrictions aiming at protecting juvenile cod. So far, the estimated catches of Golden redfish has amounted to about $1,700 \, t$, which is 3 - 4% of the total catch. Catch statistics are based on logbooks that are reported to the Greenland Institute of Natural Resources. The Greenlandic authorities operate the quota uptake with three types of redfish³⁷:

- Fish caught by bottom trawl and longlines on the bottom are named Sebastes norvegicus;
- Fish caught pelagic in the Irminger Sea are named Sebastes mentella;
- Fish caught as bycatch in the shrimp fishery are named Sebastes sp.

However, from the Greenland and German surveys it is known that the demersal redfish found in the area is a mixture of *S. norvegicus* and *S. mentella*. All surveys report that *S. mentella* dominates the catch. Accordingly, the amount of *S. norvegicus* caught in XIVb is assumed to be 20% of the reported catch of demersal redfish derived from logbooks.

In Greenland, bycatch of small redfish is not regarded as significant after sorting grids were introduced in the shrimp fishery in 1992.

Faroes

For the Faroese catches, the split on species is based on data from Research Vessel surveys on horizontal and vertical distribution of the two species, from regular biological sampling of the redfish landings by fleet, and from logbooks (information on the location of each haul, effort, depth of trawling and how much redfish was caught)³⁸.

Discards

Discards are not included in the assessment, and are considered to be negligible³⁹. In Iceland, discards are prohibited. A previous estimate of discards in Icelandic fisheries did not reveal measurable discards of golden redfish⁴⁰.

The area where small redfish may be found is permanently closed, all year or in periods (Figure 1). During closure bottom trawling is prohibited.

³⁶ Kristján Kristinsson, Fishery of Golden Redfish (*Sebastes marinus*) in ICES Division Va in 2012 WD#15 to NWWG 2013. Provided by MFRI. Can be downloaded from http://www.ices.dk/sites/pub/Publication%20Reports/Expert%20Group%20Report/acom/2013/NWWG/Annex%2005%20Working%20documents.pdf (Page 247 ff)

³⁷ http://ices.dk/sites/pub/Publication%20Reports/Stock%20Annexes/2019/reg.27.561214 SA.pdf

³⁸ Same as above.

³⁹ Communicated by MFRI at site visit 27/11-2018

⁴⁰ https://www.hafogvatn.is/static/research/files/fjolrit-142.pdf

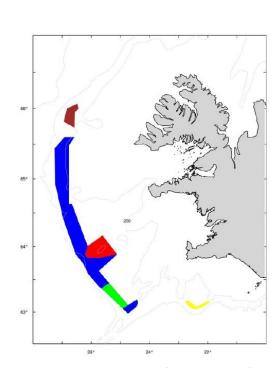


Figure 1. Schematic overview of closed areas for protection of juvenile S. norvegicus in Icelandic waters (ICES Division Va). These areas are either closed permanently or temporarily. The blue area is closed all year long; the red area is only open during the night or from 20:00–08:00 from October 1 to April 1 to allow fishing for saithe; the brown area is open for bottom trawling during the night or from 20:00 to 08:00; the green area is open for bottom trawling February 1 to April 15; the yellow area is closed for bottom-trawl fishery from June 1 to October 31. From the Stock annex.⁴¹

Survey data

The survey series is a combination of abundance by length from the Icelandic Spring groundfish survey (IS-SMB) (Figure 2) and the German Groundfish Survey in East Greenland in the summer (Figure 3). Age-length keys are obtained from the Icelandic Groundfish survey in October and from samples from commercial catches in the Icelandic fishery.

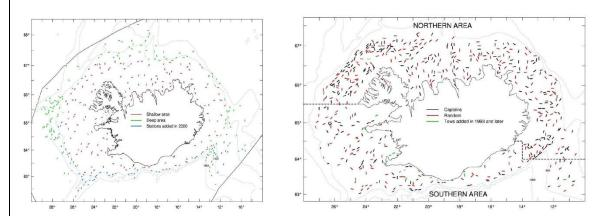


Figure 2. Trawl stations in the bottom trawl surveys. The stations is similar from year to year, with only small deviations. : Left: Spring survey. Right: Autumn survey.

⁴¹http://ices.dk/sites/pub/Publication%20Reports/Stock%20Annexes/2019/eg.27.561214_SA.pdf

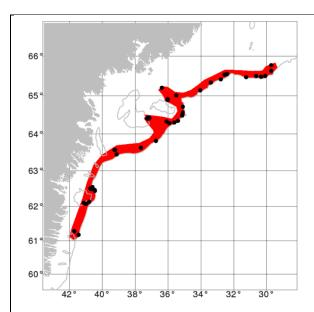


Figure 3. Trawl stations and coverage area for the German redfish survey in East Greenland.

Data shall be appropriate

The data outlined above are relevant and sufficient for assessing the stock using the Gadget method. The Gadget method is sufficiently versatile to make proper use of the data that are available. The quality of the data is generally good, although fitting the model to some of the length distributions may be problematic. The data on incoming year classes are sparse, making estimates of recent recruitment uncertain. The assessment can be regarded as quite consistent. In 2018 there was a downward revision of the stock estimate and corresponding upwards revision of fishing mortality, both for the most recent years and backwards in time. This appears to be a technical problem with the method, most likely a combination of multiple optima and poor convergence. The change was within the range of uncertainty assumed when the harvest rule was evaluated (CV=0.3, with autocorrelation coefficient = 0.9)⁴³. Accordingly, the harvest rule should be robust to assessment uncertainty of the magnitude observed in 2018. Subsequent assessments are more consistent (Figure 4). The stock is currently above Btrigger.

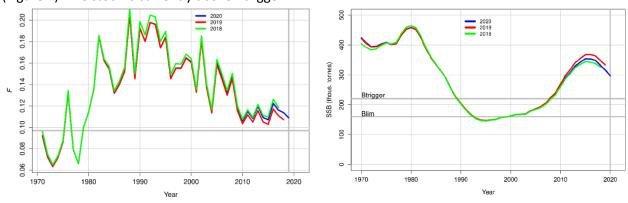


Figure 4. Retrospective analysis of SSB (right) and F (left) in the assessment of Golden redfish.

The NWWG has proposed a new benchmark process in 2022. Whether that will materialize is somewhat unclear, due to the Covid 19 epidemic.

⁴² http://www.ices.dk/sites/pub/Publication%20Reports/Expert%20Group%20Report/acom/2018/NWWG/21%20NWWG%20Report%202018 Sec%2019 Golden%20redfish%20in%20subareas%205,%206%20and%2014.pdf

⁴³ http://www.ices.dk/sites/pub/Publication%20Reports/Expert%20Group%20Report/acom/2014/WKREDMP/wkredmp 2014.pdf; Section 4.5

Research results are made public in a timely and readily understood fashion

Normal procedure is that the assessment is done by the ICES North-Western Working Group (NWWG)⁴⁴. ICES provides advice based on the results from NWWG⁴⁵. Iceland also presents an assessment⁴⁶ and provides advice⁴⁷ on its own, following the procedures approved by ICES, and the results typically are identical. The final advice to Icelandic authorities is provided by MFRI. The ICES advice and the NWWG report are publicly available at the ICES website once they are ready. MFRI provides an overview of the state and the advice for each of all major Icelandic stocks on its website once the advice is ready⁴⁸. In 2020, due to the Covid-19 epidemic, the NWWG prepared a report on Golden redfish⁴⁹ including an updated assessment, but the ICES advice was restricted to applying the current harvest rule to the updated assessment. The MFRI advice follows the advice for ICES unless there is good reasons to deviate from it.

International cooperation and review:

The assessment is done by the ICES North-Western Working Group (NWWG), where all interested nations participate, including Iceland, Greenland and the Faroes. ICES advices on catches based on the assessment of the NWWG. Since 2014, when the harvest rule was approved, the advice is given according to the rule. There is an agreement to set aside 10% of the recommended TAC for East Greenland⁵⁰. A similar agreement is not in place with the Faroes. The catch there has been about 0.5% of the total in recent years, but has been 2-2.5 % since 2017, See Clause 1.5)

Iceland has broad international scientific cooperation through organisations such as the Northeast Atlantic Fisheries Commission (NEAFC)⁵¹, the Northwest Atlantic Fisheries Organization (NAFO)⁵², and the North Atlantic Marine Mammal Commission (NAMMCO)⁵³. Icelandic scientists have been involved in many international projects arranged by these organizations and in co-operative projects with research institutes and universities.

http://www.ices.dk/sites/pub/Publication%20Reports/Expert%20Group%20Report/acom/2018/NWWG/21%20NWWG%20Report%202018 Sec%2019 Golden%20redfish%20in%20subareas%205,%206%20and%2014.pdf

^{45 &}lt;a href="http://ices.dk/sites/pub/Publication%20Reports/Advice/2018/2018/reg.27.561214.pdf">http://ices.dk/sites/pub/Publication%20Reports/Advice/2018/2018/reg.27.561214.pdf

^{46 &}lt;a href="https://www.hafogvatn.is/static/extras/images/05-goldenredfish-tr1206856.pdf">https://www.hafogvatn.is/static/extras/images/05-goldenredfish-tr1206856.pdf

^{47 &}lt;u>https://www.hafogvatn.is/static/extras/images/05-goldenredfish-11206958.pdf</u>

^{48 &}lt;a href="https://www.hafogvatn.is/is/veidiradgjof">https://www.hafogvatn.is/is/veidiradgjof

 $[\]frac{49}{\text{http://www.ices.dk/sites/pub/Publication\%20Reports/Expert\%20Group\%20Report/Fisheries\%20Resources\%20Steering\%20Group/2020/NWWG/21\%20NWWG\%202020\%20Report\%20-\%20Sec\%2019\%20Golden\%20redfish\%20(Sebastes\%20norvegicus\%20in\%20subareas\%205,\%206\%20and\%2014.pdf}$

 $^{50\ \}underline{\text{https://www.atvinnuvegaraduneyti.is/sjavarutvegs-og-landbunadarmal/frettir/nr/8732}}$

^{51 &}lt;a href="http://www.neafc.org/">http://www.neafc.org/

^{52 &}lt;a href="http://www.nafo.int/">http://www.nafo.int/

^{53 &}lt;a href="http://www.nammco.no/">http://www.nammco.no/

Clause 1.3 – Stock under Consideration, Harvesting Policy and the Precautionary Approach
Clause 1.3.1 – The Precautionary Approach

Supporting Clauses:	1.3.1.1, 1.3.1.2, 1.3.1.3, 1.3.1.4, 1.3.1.5, 1.3.1.6					
Important Note:	No changes to Clauses	No changes to Clauses in IRFM Standard v2.0.				
Clause Guid- ance:	The precautionary approach shall be implemented, as specified in the Fisheries Management Plan, to effectively protect the stock under consideration. Accordingly, relevant uncertainties shall be taken into account through a suitable method of risk assessment, appropriate reference points shall be determined, and specified remedial actions shall be taken if reference points are approached or exceeded.					
Evidence Rating:	Low 🗌	Medium ☐ High ✓				
Non-con- formance:	Critical	Major Minor None V				

SUMMARY EVIDENCE

A limit reference point is defined for the spawning stock biomass. As part of a harvest rule, a target fishing mortality is defined. Simulations show that it has a low probability of bringing the SSB below the limit. The harvest rule also has a trigger biomass below which the fishing mortality is reduced. The harvest rule is considered precautionary and expected to give a near maximum long term yield.

EVIDENCE

The precautionary approach is implemented through a harvest rule that implies low risk of stock depletion. In response to a request by the governments of Greenland, Iceland and the Faroe Islands, the Marine Research Institute proposed a management plan for golden redfish in February 2014. ICES evaluated the management plan to be consistent with the precautionary and MSY approach⁵⁴, but noted that "a safety rule if SSB falls well below Blim" should be added. The management plan was adopted by Iceland in March 2014⁵⁵. It has a rule for reducing fishing mortality below a trigger biomass, but no specific action at Blim.

ICES has defined precautionary reference points, as well as reference point related to MSY. The list was revised and extended by ICES in 2016 and 2017. Table 5 shows the current values of the reference points, taken from the ICES advice⁵⁶.

Table 5. Reference points for golden redfish, as currently (2017) defined by ICES.

Framework	Reference point	Value	Technical basis	Source
	MSY B _{trigger}	220 000 t	$B_{lim} \times exp(0.2 \times 1.645)$	ICES (2014)
MSY approach	F _{MSY}	0.097	Average of ages 9–19. F_{max} in the 2012 Gadget run, leading to <1% probability of going below B_{lim} , based on recruitment patterns since 1975 and with large assessment uncertainty.	ICES (2014)
	B _{lim}	160 000 t	Lowest SSB in the 2012 Gadget run.	ICES (2014)
Dunnerutinunuu	B _{pa}	220 000 t	$B_{pa} = B_{trigger} = B_{lim} \times exp(0.2 \times 1.645).$	ICES (2017)
Precautionary approach	F _{lim}	0.226	F that leads to B_{lim} in the long term. From stochastic simulations.	ICES (2017)
	F _{pa}	0.163	$F_{lim}/exp(1.645 \times 0.2)$	ICES (2017)
Management	SSB _{mgt}	220 000 t	MSY B _{trigger}	ICES (2014)
plan	F _{mgt}	0.097	F _{MSY}	ICES (2014)

Form 9h Issue 1 August 2018

^{54 &}lt;a href="http://www.ices.dk/sites/pub/Publication%20Reports/Advice/2014/Special%20Requests/Iceland Faroe Islands Green-land Evaluation of Itmp for golden redfish.pdf">http://www.ices.dk/sites/pub/Publication%20Reports/Advice/2014/Special%20Requests/Iceland Faroe Islands Green-land Evaluation of Itmp for golden redfish.pdf

⁵⁵ https://www.government.is/topics/business-and-industry/fisheries-in-iceland/56http://ices.dk/sites/pub/Publication%20Reports/Advice/2018/2018/reg.27.561214.pdf

When the management plan was developed and approved, it was shown to carry a low risk (5%) of leading to stock biomasses and fishing mortalities outside the limit reference point, when the most relevant uncertainties (on recruitment and assessment uncertainty) were taken into account⁵⁷.

Stock biomass is currently above Btrigger as shown in Figure 4.

Form 9h Issue 1 August 2018

^{57 &}lt;u>http://www.ices.dk/sites/pub/Publication%20Reports/Advice/2014/Special%20Requests/Iceland_Faroe_Islands_Greenland_Evaluation_of_Itmp_for_golden_redfish.pdf</u>

Clause 1.3.2 – Management targets and limits

Clause 1.3.2.1 – Harvesting rate and fishing mortality

Supporting Clauses:	1.3.2.1.1, 1.3.2.1.2					
Important Note:	No changes to Clauses in IRFM Standard v2.0.					
Clause Guid- ance:	The management target for fishing mortality (or its proxy) and the associated limit reference point, as well as the management action to be taken when the limit reference point is exceeded, shall be stated in the Fisheries Management Plan. If fishing mortality (or its proxy) is above the limit reference point, management actions shall be taken to decrease the fishing mortality (or its proxy) below the limit reference point.					
Evidence Rat- ing:	Low 🗌	Medium ☐ High ☑				
Non-con- formance:	Critical 🔲	Major 🗌	Minor 🗌	None 🗸		

SUMMARY EVIDENCE

The management plan has a target fishing mortality, a trigger biomass and a rule to reduce the fishing mortality if SSB falls below the trigger biomass. A limit fishing mortality is not included in the management plan, and is considered redundant as the existing rules, together with strong mechanisms for implementation and enforcement, are regarded as sufficient to protect against overfishing.

EVIDENCE

A management plan has been in place for Golden redfish since 2014, and the TAC is set according to this plan.

The harvest rule in the plan is⁵⁸:

- The annual TAC will be set consistent with the average fishing mortality rate of 0.097 in the advisory year for age-groups 9 19, when the spawning stock biomass (SSB) in the assessment year (SSB_y) is estimated to be above 220,000 t (B_{trigger})
- When the SSB in the assessment year is estimated to be below 220,000 t (B_{trigger}), the TAC will be set consistent with a fishing mortality rate in the advisory year equal to 0.097*(SSB_y/B_{trigger}).

The target fishing mortality of $0.097~\text{year}^{-1}$ in the proposed management plan is based on a point estimate of F_{max} from the 2012 assessment. The present deterministic estimate of F_{max} of $0.114~\text{year}^{-1}$ is slightly higher than the target reference point in the plan, because of changes in size at age. The plan also has a trigger biomass below which the fishing mortality is reduced. The trigger biomass is identical to the ICES B_{pa} and MSY_{Btrigger}. Simulations with realistic assumptions about assessment uncertainty (including a large autocorrelated assessment error) and recruitment variation indicate very low probability of the spawning stock going below B_{trigger} and B_{lim} when applying the harvest rule. However, in a 'worst case' scenario with protracted low recruitment and underestimating the fishing mortality, the trigger biomass would be reached.⁵⁹ The plan has been approved by ICES⁶⁰.

Since about 2010, the fishing mortality has been slightly above the target, with some retrospective variation. The highest value in the most recent assessment was 0.122 in 2016; the estimate for 2019 is 0.109. There was a shift in the perception of the fishing mortality in the most recent assessment, indicating a current fishing mortality (0.126 in 2016; 0.119 in 2017) above the target (0.097). Since 2013, the recruitment has been very low, and the spawning biomass, which is still well above the trigger, is expected to decline.

^{58 &}lt;a href="https://www.government.is/topics/business-and-industry/fisheries-in-iceland/">https://www.government.is/topics/business-and-industry/fisheries-in-iceland/

⁵⁹ http://www.ices.dk/sites/pub/Publication%20Reports/Expert%20Group%20Re-

port/acom/2014/WKREDMP/wkredmp 2014.pdf; Section 4

^{60 &}lt;u>http://www.ices.dk/sites/pub/Publication%20Reports/Advice/2014/Special%20Requests/Iceland_Faroe_Islands_Greenland_Evaluation_of_Itmp_for_golden_redfish.pdf</u>

Clause 1.3.2.2 - Stock biomass

Supporting Clauses:	1.3.2.2.1, 1.3.2.2.2, 1.3.2.2.3, 1.3.2.2.4				
Important Note:	No changes to Clauses	No changes to Clauses in IRFM Standard v2.0.			
Clause Guid-	The long term manag	ement target for	stock size (biomas	ss), either explicit or implicit de-	
ance:	pending on management approach, and limit reference points consistent with the objective of promoting optimum utilization, shall be specified. Furthermore, limits or directions for stock size (or its proxy), consistent with avoiding recruitment overfishing shall be specified and should the estimated stock size approach B_{lim} (or its proxy), then appropriate management action shall be taken with the objective of restoring stock size to levels above B_{lim} (or its proxy) with high probability within a reasonable time frame.				
Evidence Rat- ing:	Low 🗌	Medium ☐ High ✓			
Non-con- formance:	Critical 🗌	Major Minor None V			

SUMMARY EVIDENCE

A target biomass has not been defined, as the primary management tool is a fishing mortality, which should lead to near maximum catches in the long term. The harvest rule has a trigger spawning biomass at 220 000 tonnes, below which the fishing mortality shall be reduced.

EVIDENCE

A long term target for the stock biomass is not defined explicitly, as the harvest strategy is defined in terms of mortality. The expected long term yield by following the rule was tested by the simulations and found to be near the maximum obtainable. A precautionary limit biomass (Blim) is defined at $160,000 \, \text{t}$ SSB, to protect against recruitment overfishing. This limit represents the lowest SSB observed in the historic data as estimated when the Blim was set in 2012 (SSB = B_{loss}). The typical recruitment pattern for golden redfish is many poor year classes and fewer large ones, independently of the SSB. At Blim level, there are no indications of impaired recruitment (Figure 5)

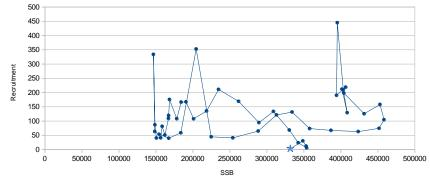


Figure 5. SSB-recruitment pairs 1971-2018 according to the 2020 assessment. Recruitment is at age 5.

Clause 1.3.2.3 – Stock biology and life-cycle (Structure and resilience)

Supporting Clauses:	1.3.2.3.1, 1.3.2.3.2, 1.3.2.3.3					
Important Note:	Old Clause 1.3.2.3.3 re	Old Clause 1.3.2.3.3 removed from Standard in IRFM Standard v2.0.				
Clause Guid- ance:	Information on the biology, life-cycle and structure of the stock shall be taken into account and consideration shall be given to measures designed to avoid excessive exploitation of spawning components at spawning time, as appropriate, especially at times when biomass (SSB) may approach the level of the limit reference point (B_{lim}). Relevant gear selectivity properties for the protection of juvenile fish shall be specified, as appropriate. Consideration shall also be given to measures designed to limit fishing mortality of juvenile fish, e.g. through temporary closures to fishing of areas containing a high proportion of juveniles of stock under consideration, with the objective of reducing the likelihood of growth overfishing and increasing the contribution of year classes to the spawning stock.					
Evidence Rat- ing:	Low 🗌	Medium ☐ High ☑				
Non-con- formance:	Critical 🗌	Major 🗌	Major Minor None 🗹			

SUMMARY EVIDENCE

The Golden redfish stock is shared between Iceland, Greenland and the Faroes. The main nursery area is East Greenland, the main fishing area is in Icelandic waters. Very old (large) fish also appear in Faroese waters. It is regarded as a unit stock, without sub-populations. There is an area closures to protect juvenile redfish.

EVIDENCE

Sebastes norvegicus is a typical long-lived species with low natural mortality (0.05 is assumed for most ages). Accordingly, large year-to-year variation in perceived stock abundance should be unlikely. This has been the case since the current assessment method was introduced. When evaluating the harvest rule, simulations took that into account by assuming a very high autocorrelation in assessment error in addition to a substantial random error. Still, when management according to the harvest rule was simulated, the stock abundance could be shown to be within precautionary bounds even with long periods with systematically biased assessments. There is some retrospective error in the assessment, as was seen in 2018, when the stock estimate was reduced by about 10% due to a technical flaw in previous assessments. Later assessments have been more consistent (Figure 4 in Clause 1.2).

S. norvegicus in East Greenland, Iceland and the Faroes is considered a unit stock⁶¹, with no known distinct subpopulations. The main nursery area is East Greenland, larval extrusion may also take place in some areas in Icelandic waters. The main fishing area is in Icelandic waters. Very old (large) fish also appear in Faroese waters. The migrations and area distribution is largely stable. However, within Icelandic waters, a more Northerly distribution has been observed in recent years. Figure 6 shows the distribution of catches in 2004 - 2019⁶².

⁶¹ https://www.hafogvatn.is/static/extras/images/05-goldenredfish_tr1206856.pdf

⁶² Figure 9 in: https://www.hafogvatn.is/static/extras/images/05-goldenredfish_tr1206856.pdf

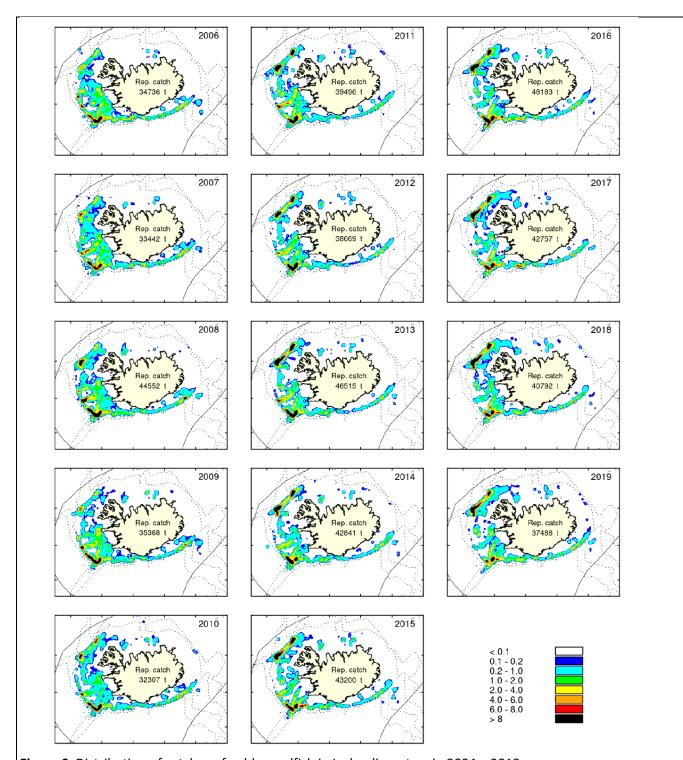


Figure 6. Distribution of catches of golden redfish in Icelandic waters in 2004 – 2019.

In Icelandic waters, *S. norvegicus* is caught mostly by trawlers in the Western and Southern part of the shelf break (see maps), and to a small extent by long-liners and by the coastal small boat fishery. The minimum mesh size in the trawl fishery is 135 mm⁶³.

Catches in East Greenland are small. Previously, the only fishery there that might exploit juvenile redfish is the shrimp fishery. Here, sorting grids are mandatory since 2002, and believed to be effective. When sorting grids were introduced, the bycatch in the shrimp fishery was reduced drastically. Since 2009, there has been an

63

https://www.reglugerd.is/reglugerdir/eftir-raduneytum/atvinnuvega--og-nyskopunarraduneyti/nr/4032

increasing direct fishery for redfish in East Greenland. It has primarily targeted *S. mentella*, but catch statistics does not distinguish the species. Based on survey information, golden redfish in East Greenland catches is estimated to be between 1,000 t and 2,700 t in 2010 – 2015, but 5,400 t in 2016.

Area closures are used in Iceland both to protect spawners and juveniles⁶⁴. For redfish, protection of juveniles is the most important, since spawning grounds (or rather areas of larval extrusion since redfish is viviparous) are mostly in Greenland waters. There are areas that are closed permanently as shown in Figure 7. This is considered a sufficient protective measure at present. In addition, temporary closures (3 weeks) are used extensively for various species when undersized fish appear in catches. For redfish, the limit is 20% or more of <33 cm redfish. Such closures have not been needed for golden redfish in recent years.

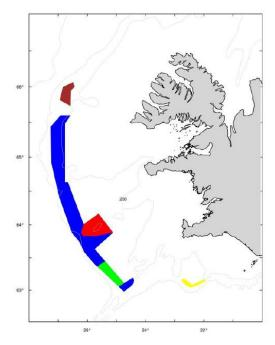


Figure 7. Schematic overview of closed areas for protection of juvenile S. norvegicus in Icelandic waters (ICES Division Va). These areas are either closed permanently or temporarily. The blue area is closed all year long; the red area is only open during the night or from 20:00–08:00 from October 1 to April 1 to allow fishing for saithe; the brown area is open for bottom trawling during the night or from 20:00 to 08:00; the green area is open for bottom trawling February 1 to April 15; the yellow area is closed for bottom-trawl fishery from June 1 to October 31. From the Stock annex.⁶⁵

golden

Clause 1.4 - External Scientific Review

Supporting Clauses:	1.4.1, 1.4.2							
Important Note:	No changes to Clauses	s in IRFM Standard	d v2.0.					
Clause Guid- ance:	For the stock under consideration the harvesting policy (including its consistency with the precautionary approach), stock assessments and advice shall be reviewed, by request from the fisheries management authorities at appropriate, regular intervals as well as when substantive changes are made in harvesting policy by an appropriate international scientific body or committee. Following external scientific review, the competent fisheries management authority shall review and/or revise the harvesting policy, taking into consideration the external review, as appropriate.							
Evidence Rating:	Low 🗌	Medium ☐ High ☑						
Non-con- formance:	Critical	Major 🗌	Minor 🗌	None 🗹				

SUMMARY EVIDENCE

Stock assessments are regularly supervised by ICES, which is considered to be the appropriate international scientific body. ICES evaluate management plans at the request of relevant fisheries managers; this was done with the redfish management plan in 2014.

EVIDENCE

The harvest rule was evaluated by ICES (2014) and found to be in accordance with the precautionary approach.⁶⁶

The assessment of the stock is done by the ICES North Western Working Group (NWWG)⁶⁷ where all relevant nations are represented. ICES reviews the NWWG report and provides advice based on the report⁶⁸. Based on the advice from ICES, MFRI provides advice to the Ministry of Industries and Innovation, which is the competent fisheries management in this respect. Due to the Covid 19 epidemic, ICES did not provide a regular advice for Golden redfish in 2020. However, MFRI advised according to the harvest rule.

Form 9h Issue 1 August 2018

⁶⁶ http://www.ices.dk/sites/pub/Publication%20Reports/Expert%20Group%20Report/acom/2014/WKREDMP/wkredmp 2014.pdf

⁶⁷ http://www.ices.dk/sites/pub/Publication%20Reports/Expert%20Group%20Report/acom/2018/NWWG/21%20NWWG%20Report%202018_Sec%2019_Golden%20redfish%20in%20subareas%205,%206%20and%2014.pdf

⁶⁸http://ices.dk/sites/pub/Publication%20Reports/Advice/2018/2018/reg.27.561214.pdf

Clause 1.5 – Advice and Decisions on TAC

Supporting Clauses:	1.5.1, 1.5.2, 1.5.3, 1.5.4, 1.5.5, 1.5.6, 1.5.7, 1.5.8, 1.5.9, 1.5.10						
Important Note:	Clause 1.5.1: Text added (Bold) in IRFM Standard v2.0: "A competent scientific body, research institute, designated advisory body or arrangement shall provide the competent fisheries management authority with fisheries advice on the harvesting of the stock under consideration, in a timely manner ."						
	Minor change – Time	liness of fisheries a	dvice addressed sp	pecifically below.			
	IRFM Standard v1.1: a eries Management Of eration, shall be imple IRFM Standard v2.0: and actively participal (RFMOs) or arrangement	Clause 1.5.9: Minor change to wording and text added (Bold). RFM Standard v1.1: Management agreements reached in the competent Regional Fishries Management Organization(s) or arrangements, relevant to the stock under consideration, shall be implemented by states and effectively and uniformly executed. RFM Standard v2.0: The competent fisheries management authorities shall cooperate and actively participate in competent Regional Fisheries Management Organisation(s) (RFMOs) or arrangement(s), relevant to the stock under consideration and management agreements reached shall be implemented by fisheries authority and effectively and uniformly executed.					
	~	Management authorities' cooperation and participation in RFMOs or arressed specifically below.					
Clause Guid- ance:	Appropriate scientific advice shall be provided to the competent fisheries management authority including on the appropriate value(s) for precautionary reference points. For shared stocks the setting of TAC shall take into consideration international agreements and scientific advice. Decisions on TAC shall be made and implemented in such a way as to ensure that the actual catch is as close to the intended catch as practically possible.						
Evidence Rating:	Low 🗌	Mediu	n 🗌	High 🗹			
Non-conform- ance:	Critical	Major 🗌	Minor 🗌	None 🗹			

SUMMARY EVIDENCE

The Minister of Fisheries and Agriculture decides on the TAC of the redfish stock for each fishing year (Sept – Aug) in accordance to law (Fisheries Management Act 116), based on the advice by MFRI. The MFRI advice is based on work and advice by ICES. There is an agreement with Greenland that gives Greenland 10% of the agreed quota. There is no agreement with the Faroes. The catches there are mall, but have increased recently. The TACs was exceeded by approximately 10% in the three years (2015 – 2017) where the harvest rule has been in effect. Some of the overshoot may be due to the mixture of species in the increasing Greenland fishery, some to increasing Faroese catches and some due to overshoot of TAC in the Icelandic fishery, including transfers between species and years.

EVIDENCE

Stock assessment and advice, including advice on harvest rules, TACs and reference points is provided by ICES⁶⁹. The process involves all relevant nations and the advice is for all areas. The advice is taken over by local authorities. In Iceland, the Ministry is advised by the MFRI, based on the ICES advice. In Greenland, a TAC is set common to *S. mentella* and *S. norvegicus* by the Ministry of Fisheries, Hunting and Agriculture. A common assumption is that 20% of the catch will be *S. norvegicus* (see Clause 1.2). Under that assumption, the Greenland catch of *S. norvegicus* was around 5% of the total in 2014 and 2015. Agreement was reached

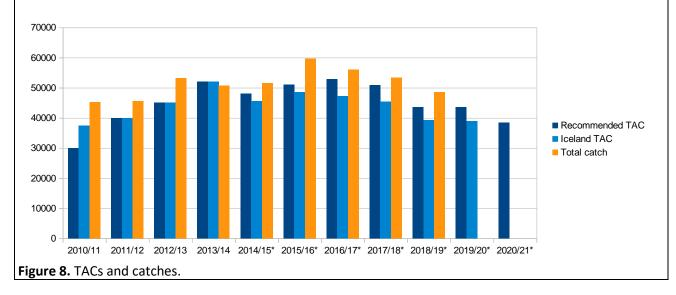
69 http://ices.dk/sites/pub/Publication%20Reports/Advice/2018/2018/reg.27.561214.pdf

in 2015 between Iceland and Greenland on quota sharing, under which 10% of the international TAC is allocated to Greenland⁷⁰. The catches by the Faroes have been minor, but have been higher since 2017 (Table 2) Other nations (EU). only take minor catches of this stock.

Table 6. Recommended TAC, national TAC, and catches (tonnes). Note that catch in Icelandic waters is by fishing year whereas catch in other areas and total catch is by calendar year.

Fiskveiðiár Fishing year	Tillaga Recommended	Aflamark fyrir Íslandsmið	Afli á Íslandsmiðum Catch Icelandic	Afli við Austur Grænland ¹⁾ Catch in East Greenland	Afli við Færeyjar ¹⁾ Catch in Faroese	Afli alls ¹⁾ Total catch ¹⁾
	TAC	National TAC	waters	waters ¹⁾	waters1)	
2010/11	30 000	37 500	39 432	1005	493	45 271
2011/12	40 000	40 000	44 514	2017	491	45 594
2012/13	45 000	45 000	46 549	1499	372	53 171
2013/14	52 000	52 000	52 451	2 706	201	50676
2014/15	48 0002)	45 600	48 349	2 5 6 2	270	51601
2015/16	51 000 ²⁾	48 500	54818	5 4 4 2	165	59648
2016/17	52 800 ²⁾	47 205	48 352	4501	1397	56008
2017/18	50 800 ²⁾	45 450	51857	4004	1330	53348
2018/19	43 600 ²⁾	39 240	44 616	2 665	1053	48 464
2019/20	43 568 ²⁾	38 896				
2020/21	38 343 ²⁾					

According to data from ICES⁷¹ and MFRI the TAC as derived from the harvest rule and set by managers was exceeded in all years since 2010, and by approximately 10% in the three years (2016 – 2018) where the harvest rule has been in effect (Figure 8). Some of the overshoot may be due to the mixture of species in the increasing Greenland fishery, some to catches in other areas and some due to overshoot of TAC in the Icelandic fishery, including transfers between species and years.



 ⁷⁰ https://www.atvinnuvegaraduneyti.is/sjavarutvegs-og-landbunadarmal/frettir/nr/8732
 71 http://ices.dk/sites/pub/Publication%20Reports/Advice/2017/2017/reg.27.561214.pd

7.2. Section 2: Compliance and Monitoring

Clause 2.1 – Implementation, Compliance, Monitoring, Surveillance and Control

Supporting Clauses:	2.1.1, 2.1.2						
Important Note:	Clause 2.1.2 is new to IRFM Standard v2.0 and is scored separately in Appendix 2.						
Clause Guid- ance:	An effective legal and administrative framework at the local, national or regional level, as appropriate, shall be established for the fishery, and compliance shall be ensured through effective mechanisms for monitoring, surveillance, control and enforcement.						
Evidence Rat- ing:	Low 🗌	Mediu	High 🗹				
Non-con- formance:	Critical	Major 🗌	Minor 🗌	None 🗹			

SUMMARY EVIDENCE

An effective legal and administrative framework exists which is implemented by the Fisheries Directorate, part of the Ministry of Industries and Innovation. The Directorate works closely with the Coast Guard and Port Authorities. Key legislation underpinning the framework comprises the Fisheries Management Act (No. 116/2006), the Act on Fishing in Iceland's Exclusive Economic Zone (no. 79/1997) and the Act concerning the Treatment of Commercial Marine Fish Stocks (no. 57/1996).

Acts and regulations concerning conservation and management measures are publicly available and effectively disseminated through a number of government websites including via an annual law gazette.

EVIDENCE

The Icelandic Directorate of Fisheries is an independent administrative body responsible to the Fisheries Minister, responsible for the day to day implementation of the Act on Fisheries Management and related legislation, for day-to-day management of fisheries and for supervising the enforcement of fisheries management rules. More specifically, the Directorate of Fisheries works in accordance with the following Acts, the Directorate of Fisheries Act (no. 36/1992)⁷², the Fisheries Management Act (no. 116/2006), the Act on Fishing in Iceland's Exclusive Economic Zone (no. 79/1997), the Act concerning the Treatment of Commercial Marine Fish Stocks (no. 57/1996) and the Act on a Special Fee for Illegal Marine Catch (no. 37/1992). Accordingly, it issues fishing permits to vessels and allocates catch quotas, imposes penalties for illegal catches, supervises the transfer of quotas and quota shares between fishing vessels, monitors vessels using the VMS system e-logbooks, controls the reporting of data on the landings of individual vessels and monitors the weighing of catches⁷³. It also provides supervision on board fishing vessels and in ports of landing (i.e. shore based monitoring), which involves inspecting the composition of catches, fishing equipment and handling methods. It works closely with the Icelandic Coast Guard, which carries out fisheries inspection at sea, monitors the EEZ and receives required notifications from vessels, Port Authorities and the MFRI.

A full list of regulations which was harmonised and streamlined starting in 2019 is available on the Ministry's website⁷⁴ (see also the digital booklet for the 2020-2021 regulations at https://vefbirting.prentme-toddi.is/raduneyti/stjorn_fiskveida_2020-21/94/).

The primary legislative instrument relating to fisheries management in Iceland and the basis for the ITQ system is the Fisheries Management Act No.116/2006 75 .

-

⁷² https://www.althingi.is/lagas/149a/1992036.html

⁷³ http://www.fiskistofa.is/english/about-the-directorate/

⁷⁴ https://www.stjornarradid.is/efst-a-baugi/frettir/stok-frett/2020/09/01/Stjorn-fiskveida-2020-2021-Log-og-reglugerdir/

⁷⁵ https://www.ecolex.org/details/legislation/fisheries-management-act-1990-lex-faoc003455/

The Fisheries Management Act sets out penalties for the violation of its provisions, or rules adopted by virtue of it, which are provided in detail in the Act Concerning the Treatment of Commercial Marine Fish Stocks (Act No. 57 1996⁷⁶). Provisions of the Act on a Special Fee for Illegal Marine Catch⁷⁷ are also applied as appropriate. Penalties range from the issue of reprimands by the Directorate of Fisheries and the suspension of commercial fishing permits to fines and, in cases of serious or repeated deliberate violation, imprisonment for up to six years (Article 24 and 25 of Act No. 116/2006).

Control of discarding of fish is provided for by the Treatment of Commercial Marine Stocks Act No. 57 1996, which prohibits discarding and fishing without sufficient quota. The Act requires the Directorate of Fisheries to monitor and publish information on catches of the fleet (Articles 2-3). Furthermore, the Act stipulates that all fish caught within the Icelandic EEZ, or during trips where a proportion of fishing activities take place in the EEZ, must be landed in an officially recognised port. Fiskistofa also performs check at sea to check for differences in catches of certain vessels when the Fiskistofa inspector in on beard and when not, to detect discards. Some findings have been published in 2019⁷⁸ and 2020⁷⁹.

Within two hours of landing catches are officially separated, weighed and recorded by accredited weighing stations and reported against the appropriate quota allocation following provisions outlined in the Act No 57, 1996 concerning the Treatment of Commercial Stocks, and Regulation No. 745/2016 on Weighing and Recording of Marine Resources⁸⁰.

The weight registration document for each vessel is transmitted to the Fisheries Directorate who record it on their Catch Registration System (the Fisheries Directorate and Landing Ports database GAFL). The Directorate also receives the e-logbook information. During the 2021 remote audit, Fiskistofa confirmed that starting in September 2020 smaller Icelandic vessels are now required to log their catches in an app (essentially a e-logbook) which contains information on catch and bycatch, including that of marine mammals and seabirds. This follows regulation 298/2020⁸¹. The App also called Afladagbókina or catch diary⁸² ⁸³automatically records the location of the boat during fishing and the captains then records the catch, its condition and bycatch, in a very simple way. The app replaces paper logbooks in the small boat sector, with an electronic catch recording system.

Weighing is undertaken on official port scales certified by the Fisheries Directorate and operated by individuals authorised by the Directorate. In circumstances where there are significant difficulties in using a port scale, private weighing scales can be used provided the company involved has been approved by the port authority, the scales and operators using them are certified and Fisheries Directorate inspectors have unimpeded access to the facilities. This is known as a 'Home-weighing license'. Fish markets can also be authorised to weigh catches by the Directorate.

Processed at sea catch are registered as processed weights using an officially approved yield. This is monitored and verified by the Directorate staff. Weights at landing are checked at the processing base by Directorate staff. Processed weights are converted to live weight equivalents for deduction from each vessel's

Form 9h Issue 1 August 2018

⁷⁶ https://www.althingi.is/lagas/149a/1996057.html

⁷⁷ https://www.althingi.is/lagas/149a/1992037.html

⁷⁸ http://www.fiskistofa.is/umfiskistofu/frettir/aflasamsetning-a-botnvorpu-og-dragnotarveidum

⁷⁹ http://www.fiskistofa.is/umfiskistofu/frettir/aflasamsetning-i-thorskanetum-og-botnvorpu

⁸⁰ https://www.stjornartidindi.is/Advert.aspx?RecordID=884be309-64a5-4367-9e4d-f5e7216b6f40

⁸¹ https://www.reglugerd.is/reglugerdir/eftir-raduneytum/atvinnuvega--og-nyskopunarraduneyti/nr/21887

⁸² http://www.fiskistofa.is/umfiskistofu/frettir/afladagbokin-smaforrit-fyrir-rafraena-skraningu-afla

⁸³ https://www.mbl.is/200milur/frettir/2020/08/31/oll aflaskraning rafraen fra og med morgundeginum/

quota and management purposes by staff at the Directorate. Adjustments can be made by the Directorate to correct for errors – the system is transparent in so far that anyone can enter a vessel registration number on the Directorates website and obtain the catch, species, quota, remaining quota, quota rents for any vessel. The Directorate notes on the website that the information may be corrected by staff at later time post original posting of the information.

A December 2018 report from the Icelandic National Audit Office (NAO)⁸⁴ on certain aspects of the Icelandic enforcement system highlighted that more quantitative data are needed to substantiate the conclusions that discards are low and that there are few irregularities in connection with re-weighing of catches after de-icing. Although available evidence (e.g. data from scientific cruises held up against information reported by the vessels) still indicates that discards are low and re-weighing irregularities not significant, the Directorate of Fisheries has recently placed new staff to control re-weighing at processing plants at risk and has started to publish information on its website showing catch composition reported by fishing vessels on trips with and without an inspector on board, with a view to roll this out more widely to several fishing fleets in Iceland. During the 2021 remote audit, Fiskistofa confirmed that they worked on this issue by increasing surveillance. As a result, two more cases were detected in 2020. The results of this surveillance are published online to show the violations and deter other potential violators⁸⁵.

As a result of this process new Regulation has been put in place which essentially places additional Fiskistofa surveillance at the operators cost, for those that do not comply. This is Regulation 990/2020⁸⁶ on (7th) amendment to Regulation no. 745/2016, on weighing and registration of marine catch. Paragraph 3 Article 8 of the Regulation now reads as follows:

The weigher may deduct 12% when cooling with ice cream or 7% when cooling with an ice concentrate of unprocessed catch which is weighed on a weighbridge finished for export, directly into a transport vessel. The master shall ensure that refrigerant information is received at the port of landing before the catch is weighed and recorded. If the Directorate of Fisheries' inspection reveals a significant deviation from the ice ratio in the vessel's catch, the vessel's catch shall be weighed in accordance with Article 11 for the next 8 weeks. If there are repeated significant deviations from the reported ice ratio in the vessel's catch, the vessel's catch shall be weighed in accordance with Article 11 the next 16 weeks.

Furthermore, Fiskistofa supervised re-weighing 81 times during the 2019/2020 fishing season. Also, in 2019, the Directorate of Fisheries began implementing ISO-31000 the standard intended for effective guidance on risk management for institutions and companies. This is being implemented in an effort to strengthening confidence in the Agency's oversight, and increase efficiency and transparency in the operations of the Directorate of Fisheries.⁸⁷.

Acts/Laws and Regulations may be accessed by searching by Act/Law/Regulation No./Year (e.g. 116/2006) at http://www.althingi.is/lagasafn/ (for Acts/Laws) or https://www.reglugerd.is/ (for Regulations). In addition to their being easily accessible and searchable online laws and regulations are also effectively disseminated through an online law gazette which provides the most up to date versions of the legislation (i.e. incorporates latest amendments)⁸⁸.

The Fisheries Directorate website also prominently displays announcements relating to the management of the fishery including, for example, in relation to allocation of quota, opening and closure of fisheries, license revocations, reminders about legal requirements etc.⁸⁹

⁸⁴ https://rikisendurskodun.is/wp-content/uploads/2019/01/Eftirlit-Fiskistofu-Stjornsysluuttekt.pdf

⁸⁵ http://www.fiskistofa.is/umfiskistofu/frettir/hlutfall-kaelimidils-mai-til-agust

⁸⁶ https://www.reglugerd.is/reglugerdir/eftir-raduneytum/atvinnuvega--og-nyskopunarraduneyti/nr/22140

⁸⁷ http://www.fiskistofa.is/media/arsskyrslur/Arsskyrsla Fiskistofu 2020.pdf

https://www.stjornarradid.is/efst-a-baugi/frettir/stok-frett/2019/09/13/Stjorn-fiskveida-2019-2020-Log-og-reglugerdir/

⁸⁹ http://www.fiskistofa.is/

All scientific advice is available online⁹⁰. Harvest control rules are scrutinised on request by an independent scientific body (ICES) with reports being published online⁹¹.

Up-to-date maps of fisheries closures are available on-line on the Fisheries Directorate website⁹². Temporary/sudden closures (general 2-3 weeks triggered by high juvenile abundance on fishing grounds) are announced by the Coastguard on VHF radio on a specified wavelength and on the radio before the news and weather (Fisheries Directorate pers. com. site visit January 2021). They are also published on the MFRI website.

The short-term closure monitoring (and issuing of) was transferred to Fiskistofa in the fall of 2020. Regulation regarding the short-term closures was changed in 2020, and the trigger limit was increased for cod and haddock (but not for redfish), which led to significant decrease in the number of closures. An updated table as provided by the MFRI is shown below.

Table 7. Short term closures in Iceland for the years 2018-2020.

Year	Species	Number of closures
2018	Cod	90
2018	Saithe	4
2018	Shrimp	2
2018	Haddock	1
2019	Cod	50
2019	Haddock	1
2020	Cod	9
2020	Haddock	1
2020	Greenland halibut	1

For 2020, two closures were triggered by bottom trawl gear, one by longline and 8 by handline gear.

Directorate Inspections at Sea

Days spent by Fisheries Directorate inspectors at sea inspecting vessels is shown in the table below.

Table 8. Directorate inspector days on fishing vessels in 2017-2018 (Source: Directorate of Fisheries, January 2021 remote audit).

Season	Fishery type: Bot- tom Trawl	Fishery type: Longline	Fishery type: Gillnet (include lumpfish and cod)	Other Gears (e.g. pelagic gears used to catch herring)?
2015/16 season days	553	Not Available	81 (60 days cod, 21 days lumpsucker)	Not Available
2016/17 season days	780	230	117 (60 days cod, 57 lumpsucker)	195
2017/2018 sea- son days	570	202	154 (41-113)	156
2018/2019 sea- son days	674	190	155 (59- 36- (greenland halibut 60)	102
2019/2020 sea- son days	468	92	85 (44-37-4)	127

⁹⁰ https://www.hafogvatn.is/en/harvesting-advice

Form 9h Issue 1 August 2018

⁹¹ https://www.government.is/news/article/2018/05/15/Haddock/

⁹² http://www.fiskistofa.is/fiskveidistjorn/veidibann/reglugerdarlokanir/

Enforcement by Fiskistofa

The Directorate of Fisheries monitors compliance with laws and regulations which apply to fishing, handling of commercial stocks and treatment catch. In many cases, the Directorate of Fisheries is intended to respond violations of laws and regulations through the application of administrative sanctions. Sanctions are intended to have a protective effect to reduce or prevent further violations. The main resources available to the Directorate of Fisheries for violations are reprimands and revocation of a fishing license. Alleged violations can also be prosecuted by the police and in some cases it is the only available remedy to respond to violations. Then the Directorate of Fisheries can in individual cases, deprive individuals of a fishing license to enforce law enforcement and rules.

In 2020, 164 cases were suspected of violations. The table below contains information on the number of cases by category.

Table 9. Fiskistofa suspected violations in 2020. Source: Fiskistofa 2020 Annual Report⁹³.

Suspected violation	No.
Veiðar án leyfis / Fishing without a permit	14
Brottkast / offences	11
Vigtun afla / weighing of catch	24
par af vigtun vigtarleyfishafa of which the weighing by the weighing licensee	9
Framhjálöndun / landing	6
Afladagbók / logbook	40
Vanskil afladagbókar / submitting logbook late	470
Veiðar án aflaheimilda / Fishing with insufficient catch quotas	6
Mál vegna umframafla / Cases due to excess power	1321
Lax og silungsveiði / salmon and trout fishing	24
Undirmálsfiskur / bottom fish fishing	4
Röng tilgreining tegunda / Incorrect identification of species	3
Grásleppuveiðar / Greenland halibut fishing	13
Strandveiðar / coastal fishing	42
Annað s.s. tilkynningarskylda, löggilding vigtarmanns, vigtun án löggilts vigtarmanns, ónákvæmni við áætlun afla og hindrun eftirlits. / Other s.s. notification obligation, certification of the weigher, weighing without a certified weigher, inaccuracy in the catch	
plan and obstruction of control.	14

Error! Reference source not found. contains information regarding the penalties for suspected violations. The information does not show whether the decision of the Directorate of Fisheries has been repealed or amended by a ruling of the industry and the Consumer Innovation Council. The information in the tables cannot be compared with each other. One case could deal with several types of offenses. This can result in penalties and correction of catch registration. In addition, several violations by the same party may have been merged into one case.

The Directorate of Fisheries sent 470 letters due to catch logbooks not being retuned on time and 1,321 cases arose due to fishing in excess of catch quotas, which then must be rectified by purchasing additional quota to balance the books or no further fishing is permitted.

Table 10. Fiskistofa penalties and follow up for suspected violations in 2020. Source: Fiskistofa 2020 Annual Report⁹⁴.

Report .	
Penalties for suspected violations	No.

⁹³ http://www.fiskistofa.is/media/arsskyrslur/Arsskyrsla Fiskistofu 2020.pdf

_

⁹⁴ http://www.fiskistofa.is/media/arsskyrslur/Arsskyrsla Fiskistofu 2020.pdf

Mál kærð til lögreglu / Cases reported to the police	13
Áminningar / reminders	28
vegna brota gegn reglum um veiðar/ for violations of fishing rules	8
vegna brota gegn reglum um vigtun og skráningu afla / for violations of the rules on weighing and registration of catches	4
vegna brota gegn reglum um afladagbók / for violations of the rules on catch logbooks	5
framhjálöndun / for landing	4
brottkast / discards	4
ófullnægjandi flokkun undirmáls (aflaskráning einnig leiðrétt) / inadequate sub-classification of catches (catch registration also corrected)	3
Svipting veiðileyfis/ Revocation of fishing license	11
vegna brota gegn reglum um veiðar / for violations of fishing rules	4
vegna brota gegn reglum um afladagbók /for violations of the rules on catch logbooks	5
vegna brottkasts / due to discard	2
Ófullnægjandi flokkun undirmáls (aflaskráning einnig leiðrétt) /Insufficient sub-category classification (catch registration also corrected)	1
Hindrun eftirlits / Obstruction of control	1
Afturköllun vigtarleyfis / Revocation of weighing license	1
Afturköllun framkvæmdaleyfis í eða við veiðivatn / Revocation of a construction permit in or near a fishing lake	1
Mál sent öðru stjórnvaldi / Case sent to another authority	4
Ekki tilefni til beitingar viðurlaga eða leiðbeina / No need for sanctions or guidance	40
Leiðrétting aflaskráningar (auk leiðréttingar ófullnægjandi flokkunar undirmáls) / Correction of catch registration (in addition to correction of independent of the continue)	42
adequate sub-classification of subheadings)	12
Leiðbeiningarbréf / Letter of instruction	119
Innheimtumál / Collection issues	
Ítrekunarbréf vegna ógreiddra veiðigjalda á árinu 2020: / Recurring letter regarding unpaid fishing fees in the year 2020:	181
Veiðileyfissviptingar: / Fishing license revocations:	26
Álagning gjalds vegna ólögmæts sjávarafla: / Imposition of a fee for illegal fishing	1323

Enforcement by the ICG

At sea surveillance is primarily the remit of the Icelandic Coast Guard (ICG). The Icelandic Coast Guard monitors commercial fishing vessels in Iceland's EEZ on a continuous basis. There are requirements surrounding the reporting of vessel position (manually or using VMS systems) and the reporting of catch on entering or leaving Icelandic waters, among others.

During the remote audit in January 2021 the ICG reported that surveillance in 2020 was challenging due to the COVID 19 pandemic. These restrictions were lessened for a while during the summer, but for the majority of the year there were some kind of restrictions imposed. To meet the situation the ICG patrol vessels increased their visibility, using their boats to monitor the fisheries close to the fishing vessels. In spite of the Coast Guard efforts the pandemic has had its impact. Fewer inspections and boardings of vessels resulted in less measuring of fish, which was reflected in fewer Short Time Closures in 2020 (see Table 7) and none based on Fisheries inspections by ICG. The overall number of inspections since 1988 is shown below.

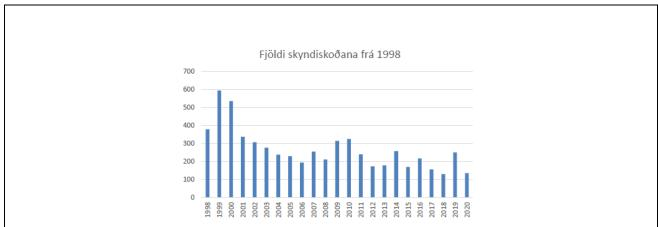


Figure 9. Overall number of ICG inspection from 1988 to 2020. Source: provided by the ICG during the remote audit, January 2021.

Also, we show here below a figure for the amount of air surveillance performed in 2020.

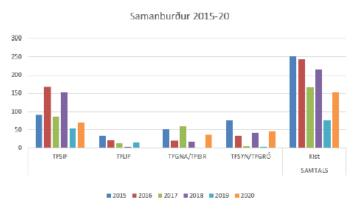


Figure 10. Air surveillance by four different Icelandic assets from 2015 to 2020. Samtals is the total. Source: provided by the ICG during the remote audit, January 2021.

Also, three foreign flag vessels were inspected the ICG in 2020, one longliner and one jigger vessels from the Faroese, and one Norwegian longliner, all within Icelandic EEZ. No capelin fisheries quota was issued within the IEEZ in 2020. As a result, no NOR, FRO or GRO flagged vessels were fishing for that stock and consequently did not require inspection by the ICG. In terms of overall infringements, 15 reports of apparent infringements were reported in 2020, noting however that not all reports are due to fishing infringements and one report can include more than one type of Apparent Infringement. The types of apparent infringement in 2020, were: Lögskráningar /Crew registry, Réttindi /License, Veiðar /Fisheries, Veiðileyfi /Fishing permit, Vanmönnun /Manning, Farþegafjöldi /Passengers, Merkingar /Markings and Fjarskiptalög / Communications. These are shown below compared to historical data up to 20165.

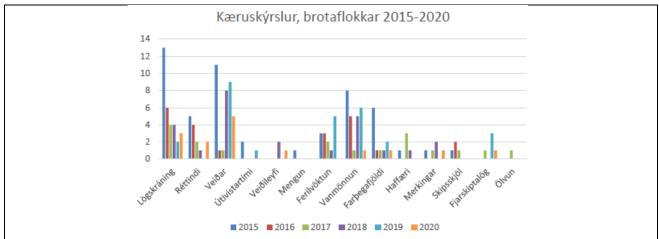


Figure 11. Overview of ICG infringement reports in 2015 2020. Source: provided by the ICG during the remote audit, January 2021.

Clause 2.2 – Concordance between actual Catch and allowable Catch

Supporting Clauses:	2.2.1, 2.2.2, 2.2.3, 2.2.4 and sub-clauses						
Important Note:	No changes to Clauses	No changes to Clauses in IRFM Standard v2.0.					
Clause Guid- ance:	Concordance between the Total Allowable Catch (TAC) and actual total catch from the stock under consideration shall be ensured through monitoring, control, enforcement, documentation and correction and verification activities. Accordingly, all participating companies engaged in fishing operations shall take responsibility and operate in compliance with the relevant rules and regulations.						
Evidence Rat- ing:	Low 🗌	Mediu	ım 🗌	High 🗹			
Non-con- formance:	Critical 🗌	Major 🗌	Minor 🗌	None 🗸			

SUMMARY EVIDENCE

Landings must be recorded in logbooks at sea and these are verified and standardised through physical weighing at accredited weigh stations in landings ports throughout Iceland. Registered weights for each landing are sent to the Fisheries Directorate, recorded on their catch registration database (GAFL), and the appropriate amount is subtracted from the vessels quota. ITQ transfers are also monitored to ensure that vessels either have or source sufficient quota to cover the entirety of their catch within 3 days of landing. Compliance is checked through at-sea and on-land monitoring by the Coast Guard and Fisheries Directorate inspectors with enforcement action taken where non-compliance occurs (detailed in clause 2.1.1). Due to flexibility measures and to facilitate adherence to the discard ban catches in recent years have been consistently higher than the TAC set by the Ministry.

EVIDENCE

Catches and landings in Iceland are monitored and recorded in a number of complementary ways. Logbooks, either electronic (e-logs) or standard paper based, depending on the vessel, record landings at sea and these are verified and standardised through physical weighing at accredited weigh stations in landings ports throughout Iceland.

Logbooks are compulsory as required by Regulation No.746/2016⁹⁵. These must be electronic (e-logs) except for smaller vessels which are permitted to still use paper logbooks. Catch data must be entered on the e-log using a Fisheries Directorate-approved programme and all changes to entries must be visible and traceable. It is prohibited to start a fishing trip without a logbook on board. Vessel masters are required to record the following information in their logbooks:

- Ship name, ship registration number and call sign.
- Fishing gear, type and size.
- Location determination (latitude and longitude) and time when fishing gear is placed in the sea.
- Catch by quantity and species.
- Harvesting.
- Landing.
- Seabirds bycatch by species and species.
- Marine mammals' bycatch by number and species.

-

⁹⁵ https://www.stjornartidindi.is/Advert.aspx?RecordID=42a16a67-60a7-4ae7-ad7c-0f53fc254654

The e-logs in use are developed and serviced by TrackWell, an Icelandic electronic systems service company; which also provide satellite Vessel Monitoring Systems (VMS) and electronic reporting systems. These systems generate mandatory reports to the Directorate, with data on catches and landings available in near real-time providing a valuable management reporting system for fleet management. The vessel logbook system requires that the operator of a vessel reports information for each haul of the fishing gear to the Directorate including; haul number, date, time, latitude, longitude, catch by species, zone, water depth, seafloor, wind direction, wind speed, gear used, as well as other information. There are also other elements of the system which allow fishing companies to compile the data from their vessel(s) to facilitate better targeting of fishing activity in terms of area, species or size class of product dependent on the market demands at the time and also to ensure better traceability of product. Information is fed from a secure central server to a shared database that is accessible by both the Directorate (for management/ enforcement purposes) and the MFRI (for scientific purposes).

Logbooks are verified at sea by Fisheries Directorate inspectors and by the Coastguard and also on land by inspectors and through physical weighing at accredited weigh stations in landings ports.

Landings must be weighed within 2 hours of landing by an official weigher using calibrated scales. Following allowances for ice the official weight is forwarded to the Directorate where it is compared with the relevant e-logbook entry before an appropriate deduction is made to that vessels remaining quota. The officially weighed catches are the official catch of record with e-log information being used as a secondary source to ensure accuracy. If a vessel does not have sufficient quota to cover it has a number of options available to it such as renting in additional quota or transferring quota between species; however, the landings must be fully covered within 3 working days as required by law (Act No. 57/1996).

In Iceland, the time restrictions attached to landing, recording and rationalising catch and quota mean that while the system is not real time it is very close (circa. 24 hours)⁸⁰.

The Minister of Fisheries and Agriculture decides on the TAC of the redfish stock for each fishing year (Sept –Aug) in accordance to law (Fisheries Management Act 116), based on HCR and the advice mentioned below. Before catch is allocated, proportions of the TAC of some species is removed for various reasons such as for the coastal fisheries which any small boat in possession of a licence may access, for research purposes or for chartered angling vessels.

According to data from ICES 96 and MFRI the TAC as derived from the harvest rule and set by managers was exceeded in all years since 2010, and by approximately 10% in the three years (2016 – 2018) where the harvest rule has been in effect (Figure 12). Some of the overshoot may be due to the mixture of species in the increasing Greenland fishery, some to catches in other areas and some due to overshoot of TAC in the Icelandic fishery, including transfers between species and years.

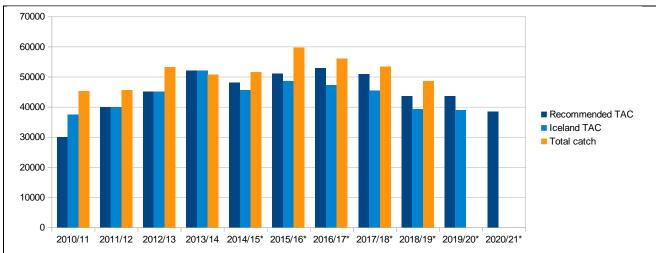


Figure 12. TACs and catches.

The MFRI advises the Minister of Industry and Innovation on the exploitation of the Icelandic stocks in June each year; ICES also provide advice. Both ICES and the MFRI advise on research and harvesting policy in general. The recommendation given by the MFRI is peer reviewed by the Advisory Committee (ACOM) of ICES every year.

Clause 2.3 – Monitoring and Control

Clause 2.3.1 – Vessel registration and catch quotas

Supporting Clauses:	2.3.1.1, 2.3.1.2, 2.3.1.3, 2.3.1.4						
Important Note:	No changes to Clauses	No changes to Clauses in IRFM Standard v2.0.					
Clause Guid-	Allocated catch quota	s by species to re	gistered vessels are	assigned in such a way that the			
ance:	combined quotas conform to the currently effective decision on TAC. Accordingly, information on the size and composition of the fleet of fishing vessels shall be available and documented, and the catch quota of each vessel or vessel group for each fish species and fishing year shall be recorded in the official central database in a transparent manner.						
Evidence Rat- ing:	Low 🗌	Medium ☐ High ☑					
Non-con- formance:	Critical 🗌	Major 🗌	Minor	None 🗹			

SUMMARY EVIDENCE

As the share of the TAC allocated to vessels is based on the number of shares for that particular species that the vessel owns the overall value of quota allocated cannot in the first instance exceed the TAC set by the Icelandic authorities (i.e. the currently effective decision on TAC). Note that within fishing seasons additional inter-annual, inter-species and/or inter-vessel transfers may cause the amount a particular vessel is allowed to catch to increase or decrease.

EVIDENCE

Commercial vessels participating in the fishery require a permit issued by the Fisheries Directorate. This is a requirement of the Fisheries Management Act No.116/2006. These permits represent the initial legal requirement without which a vessel may not obtain the quota necessary to fish for Icelandic quota stocks.

Quotas conform to the overall decision on TAC, through the individual vessel quota share and other allocations. The headline TAC for a species is determined first and all subsequent allocations are in effect subdivisions of that figure. As a result, the allocated catch quotas for a species (when quotas are initially allocated) are assigned in such a way that the combined quotas for that species conform to the currently effective decision on TAC.

Catches by vessel are monitored and recorded in near real-time in a central database maintained by the Fisheries Directorate⁹⁷. The official weight of the catch is subtracted from that vessels individual quota share for a particular species.

Should a vessel not have sufficient quota to cover its landings it may:

- rent in quota,
- transfer quota between species based on the cod equivalent values of each species,
- land the catch and keep 20% of the value of the overage (to cover for fuel/crew costs) while forfeiting the remainder 80% to scientific research or,
- transfer a limited amount to the following fishing season where it is taken off that vessels individual quota share for that species.

The catch quota of each vessel or vessel group for each fish species and fishing year is available on the Fisheries Directorate website. For each vessel the information available for each species is:

_

⁹⁷ http://www.fiskistofa.is/veidar/aflaheimildir/aflahlutdeildalisti/

- 1. Allocated guota (initial allocation of guota from the overall TAC based on no. of shares)
- 2. Compensations (quota gained/lost through compensations)
- **3.** Quota transferred from the previous year (this may be a negative balance)
- 4. Quota transferred between vessels (a negative balance indicates an outward transfer of quota (i.e. quota transferred to other vessels) while a positive balance indicates an inward transfer of quota (i.e. quota gained from other vessels)
- **5.** Allowed catch (the sum of 1 to 4 above)
- **6.** Catch (vessels landings in the season to date of that species)
- 7. Balance (Allowed catch Catch)
- 8. Overfished

Specific data on each Icelandic quota species, its allocation to ITQ holders, transfer information, balances and catches to date is available at http://www.fiskistofa.is/english/quotas-and-catches/quota-status-and-catches-of-species-by-vessel/aflastodulisti.jsp?lang=en. Registered catches are based on information from ports of landing and information on catches exported unprocessed. The catch statistics are published, subject to change, once they have been compared to submitted logbooks and reports from buyers, and are available on the Fisheries Directorate website. Accordingly, information on the size and composition of the fleet of fishing vessels is available and documented, and the catch quota of each vessel or vessel group, along with the fishing year is recorded in the official central database (GAFL) in a transparent manner and is publicly accessible.

Coastal fishing

A total of 677 boats were licensed for coastal fishing in 2020 which is an increase of 48 licenses between years. Permit for coastal fishing are subject to conditions subject to the total allowable catch per day (650 kg cod equivalent) and the duration fishing trips (14 hours a day). The Directorate of Fisheries monitors by respecting these conditions, electronically⁹⁸. Starting 2020 these smaller vessels have been using an app or elogbook to record and submit all their catch and bycatch⁹⁹. Each inshore fishing boat is authorized to engage in inshore fishing for 12 fishing days within each month.

⁹⁸ http://www.fiskistofa.is/media/arsskyrslur/Arsskyrsla_Fiskistofu_2020.pdf

⁹⁹ http://www.fiskistofa.is/umfiskistofu/frettir/afladagbokin-smaforrit-fyrir-rafraena-skraningu-afla

Clause 2.3.2 – Fishing vessel monitoring and control systems

Supporting Clauses:		3, 2.3.2.4, 2.3.2.5, 2.3.2.6, 2.3.2.7, 2.3.2.8, 2.3.2.9, 2.3.2.10, 2.3.2.11, 2.14, 2.3.2.15, 2.3.2.16, 2.3.2.17					
Important Note:	Clause 2.3.2.17 represents a new Clause in IRFM Standard v2.0 and is scored separately in Appendix 2.						
Clause Guid- ance:	A program for the monitoring and control of fishing vessel activities shall be operated and enforcement shall be in place to prevent fishing by unauthorised vessels. Closed areas shall be monitored, the fishing gear and fishing logbooks shall be subject to inspection, as well as the composition of the catch and its handling onboard the fishing vessels. Catch amounts by species and fishing area shall be estimated and continually recorded in fishing logbooks on-board the fishing vessels. Discarding of catch from the stock under consideration shall be prohibited, those that may occur shall be monitored and all catches shall be landed in authorised fishing ports where harbour officials and fisheries inspectors shall monitor the correct weighing and registration of the catch. Accordingly, vessels must comply with all relevant National Fishery Management measures.						
Evidence Rating:	Low 🗌	Medium ✓ High ☐					
Non-con- formance:	Critical	Major 🗌	Minor 🗹	None			

SUMMARY EVIDENCE

The Icelandic Coast Guard, working closely with the Fisheries Directorate, administers an integrated monitoring, control and surveillance system which covers the activities of Icelandic and foreign fishing vessels. Fishing gear is subject to inspection, as well as the composition of the catch and its handling onboard the fishing vessels. At-sea inspections are undertaken during boardings by the Coast Guard and on fishing trips accompanied by the inspectors of the Fisheries Directorate. The Coast Guard undertakes unannounced inspections at sea and check logbooks during these boardings. Fisheries Directorate inspectors also make unannounced checks of logbooks during port inspections.

Discarding is monitored, by comparing the catches of vessels fishing in the vicinity of each other and, where unusual activity is detected, implementing closer surveillance of the vessel/s involved.

Data related to landings are processed in the Directorate's database and catches are subtracted from vessels' quotas. Deviations where they occur can sometimes be rectified using the flexibility within the system (e.g. by using inter-annual, inter-vessel or inter-species transfers to cover catches of a species for which the vessel did not already have quota). Excess catches which are not corrected using these flexibility measures can result in a revocation of fishing licenses and fines.

Although required by legislation, there is some evidence of non-reporting/under-reporting of seabirds and marine mammals bycatch such that the Assessment Team cannot be fully confident that catch amounts by species and fishing area (of marine mammals and seabirds) are estimated and continually recorded in fishing logbooks, resulting in a Minor Non-conformance against supporting clause 2.3.2.4. Following the issuance of this non-conformance, and in accordance with rules of the IRF Programme, the Client has submitted a Corrective Action Plan (CAP) to address the non-conformance raised within a defined period. Updates on corrective action are presented here.

EVIDENCE

The Icelandic Coast Guard administers the VMS for all Icelandic vessels and for all foreign vessels (including fishing vessels) that enter Icelandic waters as part of an integrated monitoring, control and surveillance system. The purposes of the system are numerous, and it incorporates several related services including

maritime traffic control, marine search and rescue, fisheries enforcement, coastal radio and border control in a single Operations Centre¹⁰⁰. The Directorate of Fisheries produce a risk analysis for the Coast Guard, enabling a strategic, risk-led approach to surveillance and best use of available resources over the large area monitored. The fisheries MCS system in Iceland has at its core the effective use of available technology meaning relatively small staff numbers can achieve extensive monitoring of the Icelandic fishing industry.

The integrated system uses all available data such as identification of the vessel, its movements, IUU lists, notifications, reports, fishing licenses, permits, port State control reports, etc. and has proved to be effective in combating and eliminating IUU fishing in the EEZ and the North Atlantic Ocean. Bilateral tracking agreements are in place with Greenland, Faroe Islands, Norway and Russia whose vessels must follow automatic procedures and report catches daily.

The Coast Guard uses several different but complementary electronic vessel monitoring systems including satellite-based systems comprising VMS and use of satellite imagery, the monitoring of coastal activity through a dedicated land-based very high frequency (VHF) system and the use of the Automatic Identification System (AIS). The assessment team has visited the Operation Centre and witnessed these systems in use.

The VHF and AIS systems have a range of 30 – 60 nautical miles while the satellite-based VMSs can be used anywhere in the world. The use of complementary systems ensures that the limitations that arise when any one system is used in a standalone capacity are mitigated. These electronic MCS systems are further backed up by more traditional methods of surveillance such as patrol vessels and aircraft; indeed, the use of electronic systems in the effective targeting of traditional surveillance methods increases the efficiency of these systems. Recently satellite imagery has been added to the list of surveillance methods (80 images are taken each month) which can be used for example in detection of the uncommon occurrence of vessels not using VMS.

Starting in 2020 (as communicated during the remote audit conference call), the ICG started using drones, initially to monitor coastal and salmon fisheries. Through the HD cameras on board they can monitor the activities of the coastal fleet including gillnetters, and compare catches between nearby boats to check for discards. This is done in the context of risk assessment, especially for areas where road access is problematic. The use of drone is intended as a preventative measure to discourage potential violators, and for monitoring purposes.

Emphasis is placed on data analysis including the use of VMS data in conjunction with other sources (e.g. IUU vessel lists, vessel registries, fishing licences, permits, port State control reports). The schematic below outlines the main inputs which make up the integrated MCS system in Iceland.

-

¹⁰⁰ http://www.lhg.is/media/LHG80/Landhelgisgasla Islands enska2 .pdf

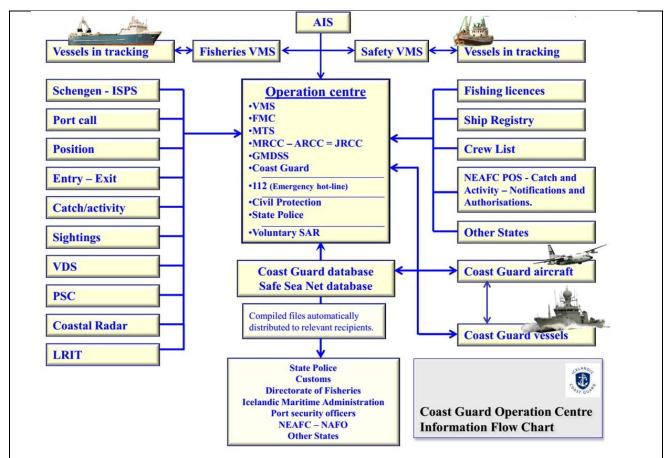


Figure 13. Schematic outlining the inputs which make up the integrated Monitoring, Control and Surveillance (MCS) system in Iceland (Source: presentation entitled Iceland's application for membership of the EU. Chapter 13, 28 February Icelandic Coast Guard ERS/VMS/AIS¹⁰¹).

The Coastguard conduct unannounced at-sea vessel boarding's in order to inspect gear, catch and catch records including logbooks as well as to perform inspections of mandatory safety equipment. The Coast Guard is currently investigating additional means to enhance detection of discarding to enhance the confidence of current discard estimates.

Inspectors of the Fisheries Directorate also accompany fishing vessels at sea during which they check fishing methods and catches, including gear configuration, mesh sizes, validity of fishing permits, correct recording in logbooks, the weighing and recording of catches as well as the species and size composition of the catch. The catch of vessels that are permitted to fully process catches on board is converted into a live weight based on the measured utilisation of the catch. The inspectors check that samples taken to monitor this process are correctly taken and accurately reflect the processing utilisation¹⁰² ¹⁰³. It is a legal requirement that vessels give inspectors of the Fisheries Directorate and the Coast Guard access to their logbooks (see Article 8 of regulation on logbooks No. 746/2016)¹⁰⁴.

¹⁰¹ https://slideplayer.com/slide/4644333/

¹⁰² The Icelandic Directorate of Fisheries – Responsibilities and main tasks. Page 8. http://www.fiskistofa.is/media/ut-gefid efni/DOF.pdf

¹⁰³ Fiskistofa Annual Report, 2017. Maritime surveillance chapter. http://www.fiskistofa.is/umfiskistofu/arsskyrsla-2013/eftirlit-a-sio/

¹⁰⁴ https://www.stjornartidindi.is/Advert.aspx?RecordID=42a16a67-60a7-4ae7-ad7c-0f53fc254654

Clause 2.3.2.4 - Minor Non Conformance

Non-conformance #1 (Clause 2.3.2.4: Minor Non-conformance). Although required by legislation, there is some evidence of non-reporting/under-reporting of seabirds and marine mammals bycatch such that the Assessment Team cannot be fully confident that catch amounts by species and fishing area (of marine mammals and seabirds) are estimated and continually recorded in fishing logbooks.

One important development in terms of corrective action is the development and use of an app to facilitate catch and bycatch recording in smaller vessels. During the 2021 remote audit, Fiskistofa, the MFRI and the Client group representative confirmed that starting in September 2020, smaller Icelandic vessels are required to log their catches in a phone/tablet app (essentially an e-logbook) which contains information on catch and bycatch, including that of marine mammals and seabirds. This follows regulation 298/2020¹⁰⁵. The App also called Afladagbókina or catch diary^{106 107} automatically records the location of the boat during fishing and the captains then records the catch, its condition and by-catch, in a very simple way. The app replaces paper logbooks in the small boat sector, with an electronic catch recording system.

Status: Open, Corrective Actions in place to be reviewed annually in subsequent audits. Corrective actions are deemed to be on track.

A corrective action plan against this non-conformance has been provided under the <u>Non Conformances and Corrective Action Section</u> of this report. Please refer to it for further detail on the non-conformance, the corrective action plan and the corrective evidence supplied during this audit.

Short term closures

Closures can be short-term (sudden closures) or long-term (regulatory closures)¹⁰⁸ and are primarily monitored and enforced by the Icelandic Coast Guard using the VMS system¹⁰⁹. Vessels fishing in proximity to closed areas are monitored at the Coast Guard Operation Centre and vessels are directly contacted if they approach or encroach on prohibited areas; this is the first point at which the Coast Guard operator may issue a warning to the vessel and decide to escalate if necessary.

Data on Fiskistofa and ICG enforcement activities, including short term closures for the past year has been provided in Clause 2.1.

Discards

Discarding of commercial species is prohibited by law in Iceland (Article 2 of the Act Concerning the Treatment of Commercial Marine Fish, No. 57/1996) and this includes redfish. This means that if vessels do not have sufficient quota to cover the species they have caught they are required to attain quota through the quota transfer system. Consequently, if vessels do not have sufficient catch quotas for their probable catches they must suspend all fishing activities. Discarding is subject to penalty¹¹⁰ (400,000 to 8,000,000 ISK or about 3,000 to 60,000 EUR). As noted in previous clauses, catches are monitored and should the composition of the catch (species, size) or its quality differ from other vessels fishing in the vicinity, the Fisheries Directorate has powers to place the vessel under closer surveillance by placing an inspector on board for one day or fishing trip. The vessel must pay the Directorate's costs (e.g. inspector wages) if this occurs more than once in a fishing year (Article 13 of Act No. 57/1996).

¹⁰⁵ https://www.reglugerd.is/reglugerdir/eftir-raduneytum/atvinnuvega--og-nyskopunarraduneyti/nr/21887

http://www.fiskistofa.is/umfiskistofu/frettir/afladagbokin-smaforrit-fyrir-rafraena-skraningu-afla

¹⁰⁷ https://www.mbl.is/200milur/frettir/2020/08/31/oll aflaskraning rafraen fra og med morgundeginum/

¹⁰⁸ http://www.fiskistofa.is/fiskveidistjorn/stjornfiskveida/#Krokaaflamarksbatar

¹⁰⁹ http://www.lhg.is/media/LHG80/Landhelgisgasla_Islands_enska2_.pdf

¹¹⁰ https://www.althingi.is/altext/pdf/131/s/0982.pdf

The discard ban has some inbuilt flexibility, as any 5% of demersal catches from a fishing trip (called VS catch), irrespective of fish species or size, may be excluded from quota restriction (which means that VS catches are additional to the TAC). On sale of VS catches in public fish markets 20% of the revenue generated is paid to the vessel with the remaining 80% going to a designated research and development fund (the Fisheries Commission Project or 'VS fund', under the auspices of the Ministry). The maximum of 20% return on VS catches means that there are limited incentives to land it; however, having the VS catch provisions within the fisheries management system allows the flexibility for vessels to land small catches which are outside their specific quota, preventing discards, improving the treatment of the fishery resource and promoting responsible fishing practices.

A discard project has been established by the Fisheries Directorate, in collaboration with the MFRI, to examine and evaluate discarded fish under a specific length and with a specific fishing gear. The project focusses on cod and haddock. The results of the research are published in Fiskistofa's annual report¹¹¹.

VS catches for the main Icelandic species are presented below.

Table 11. Season 2019/2020, VS catches¹¹². Source Fiskistofa.

Species	Catch per season				Total ungut-
	1.9.2019 - 30.11.2019	1.12.2019- 29.2.2020	1.3.2020- 31.5.2020	1.6.2020- 31.8.202	ted fish (kg)
Þorskur / cod	178.916	177.601	498.802	224.56	1.079.879
Ýsa/ haddock	61.934	162.666	226.355	127.595	578.550
Ufsi / saithe	666	1.853	34.069	4.31	40.898
Karfi/gullkarfi / redfish	1.574	295	18.162	12.121	32.152
Langa / link	4.562	4.453	18.533	10.185	37.733
Keila / tusk	8.768	1.396	3.313	1.45	14.927
Steinbítur / Atlantic wolffish	3	13	4.134	716	4.866
Skötuselur / anglerfish	0	2	3	0	5
Aðrar tegundir / other species	49.881	17.631	50.318	101.288	219.118
Total	306.304	365.91	853.689	482.225	2.008.128

Landings

All Icelandic catches from Icelandic waters must be landed and weighed in registered Icelandic ports. Exceptions are made for special circumstances e.g. serious engine failure in which case the Fisheries Directorate may authorise landings abroad (Article 5 of Act No. 57/1996).

Separation by species (if not already done on board), weighing and recording of the catch must occur within two hours of landing. Weighing is undertaken on official port scales certified by the Fisheries Directorate and operated by individuals authorised by the Directorate.

As required by Article 10 of Regulation No. 745/2016, each landing generates a weighing receipt 113,114 recording:

- Vessel name, registration number and district number;
- Landing port and date of landing;
- Name of seller, buyer and recipient of the catch;

¹¹¹ http://www.fiskistofa.is/umfiskistofu/arsskyrsla-2016/

¹¹² http://www.fiskistofa.is/veidar/aflastada/vs-afli/vsafli.jsp

¹¹³ https://www.fmis.is/blank

¹¹⁴ http://www.unuftp.is/static/fellows/document/pan09prf.pdf

- Official weight by species of catch;
- Proportion of undersize fish in catch;
- Number, type and weight of tubs/boxes/barrels;
- Fishing gear used;
- Total number of pallets of platforms;
- Registration number and tare of transport vehicle;
- Whether catch is to be re-weighed;
- Whether any of the catch is un-gutted and needs to be either weighed after gutting or converted to a gutted weight using coefficients provided by Directorate.

Weights at landing are checked at the processing base by Directorate staff. Processed weights are converted to live weight equivalents for deduction from each vessel's quota and management purposes by staff at the Directorate. Monitoring of weighing license holders is risk-based with the aim of directing surveillance where it is most needed. Assessment of risk is based on various factors such as the quantity weighed, number of weighings, the number of vessels that land with the licensee concerned, etc. Recently, attention has been focused on the percentage of ice measured during weighing of catches by weighing licensees. After gross weighing on the port scale, it is permissible to send catch for re-weighing in fish processing companies or on a fish market which has been authorized for re-weighing catch. The catch is then either balanced or sampled according to certain rules, ice is separated, and the net weight of the fish is found.

During the 2021 remote audit, Fiskistofa confirmed that they worked on this issue by increasing surveillance. As a result, two more cases were detected in 2020. The results of this surveillance are published online to show the violations and deter other potential violators¹¹⁵.

As a result of this process new Regulation has been put in place which essentially places additional Fiskistofa surveillance at the operators cost, for those that do not comply. This is Regulation 990/2020 on (7th) amendment to Regulation no. 745/2016, on weighing and registration of marine catch. Paragraph 3 Article 8 of the Regulation now reads as follows:

The weigher may deduct 12% when cooling with ice cream or 7% when cooling with an ice concentrate of unprocessed catch which is weighed on a weighbridge finished for export, directly into a transport vessel. The master shall ensure that refrigerant information is received at the port of landing before the catch is weighed and recorded. If the Directorate of Fisheries' inspection reveals a significant deviation from the ice ratio in the vessel's catch, the vessel's catch shall be weighed in accordance with Article 11 for the next 8 weeks. If there are repeated significant deviations from the reported ice ratio in the vessel's catch, the vessel's catch shall be weighed in accordance with Article 11 the next 16 weeks.

Furthermore, Fiskistofa supervised re-weighing 81 times during the 2019/2020 fishing season. Also, in 2019, the Directorate of Fisheries began implementing ISO-31000 the standard intended for effective guidance on risk management for institutions and companies. This is being implemented in an effort to strengthening confidence in the Agency's oversight, and increase efficiency and transparency in the operations of the Directorate of Fisheries. ¹¹⁶.

Deviations and flexibility measures

As noted in clause 2.1.1, data related to landings are processed in the Directorate's database and catches are subtracted from vessels' quotas. The system is designed such that reports are received in near real-time so that the Directorate can act quickly if vessels are approaching the end of their quotas. In addition, vessels are aware or can easily check online their current quota status for a particular species. All processors purchasing fish, be it directly or at auction, are obliged to submit monthly reports to the Directorate. In addition, the fish auction reports all sales of fish directly to the Directorate.

¹¹⁵ http://www.fiskistofa.is/umfiskistofu/frettir/hlutfall-kaelimidils-mai-til-agust

¹¹⁶ http://www.fiskistofa.is/media/arsskyrslur/Arsskyrsla Fiskistofu 2020.pdf

Deviations where they occur can sometimes be rectified using the flexibility within the system (e.g. by using inter-annual, inter-vessel or inter-species transfers to cover catches of a species for which the vessel did not already have quota). Excess catches which are not corrected using these flexibility measures can result in a revocation of fishing licenses and fines¹¹⁷.

In addition to the landing, weighing and registration system for catches, export documentation provides an independent comparative check on catch quantities. Analysis of catches includes the comparison of reported catches with the amount of sold or exported products to verify independently that reported landings aligned accurately with those reported. If comparison reveals discrepancies in reported and actual landings received from quayside weighing by registered weighers corrective action is taken as appropriate.

Gear loss and marking

There are a number of initiatives and regulations in place to avoid the loss of fishing gear and subsequent ghost fishing of lost and abandoned gear. Where the Fishing Directorate finds and recovers lost or abandoned gear they recover the cost of recovery from the gears' owner. The Coastguard also reports any buoys it feels might represent lost or abandoned fishing gear to the Directorate. All regulations relating to fishing gear may be found in the various Articles of Fisheries Management 2020/2021 Laws and regulations¹¹⁸. During the November 2018 site visits and the current remote audit in 2021, the directorate confirmed that gear loss (e.g. longlines, gillnets) and as such ghost fishing is not considered an issue in Iceland, in part because of the ITQ system, and that reporting lost gear is compulsory. Another important factor that contributes to low levels of lost fishing gear is the high price of that gear. This means that fishers are careful to avoid losing their gear. In the case of trawls the majority of vessels carry special grapples onboard that allow them to retrieve lost gear even when both towing warps have parted, which is a rare situation. The Icelandic ITQ system allows for a slower paced fishery than would be expected if there was only an overall TAC with all boats fishing against it. The system allows fishers to target their efforts in optimum weather conditions leading to decreased rates of lost fishing gear.

Form 9h Issue 1 August 2018

¹¹⁷ http://www.fiskistofa.is/fiskveidistjorn/stjornfiskveida/#Vidurlog

¹¹⁸ https://vefbirting.prentmetoddi.is/raduneyti/stjorn fiskveida 2020-21/94/

Clause 2.3.3 – Catches are subtracted from relevant quotas

Supporting Clauses:	2.3.3.1, 2.3.3.2, 2.3.3.3, 2.3.3.4, 2.3.3.5				
Important Note:	No changes to Clauses in IRFM Standard v2.0.				
Clause Guid- ance:	Landed catches shall be subtracted from the relevant quotas (allowable catch) of the vessel or vessel group. Limited allowance may be made for the use of quota for one species to count against landings of another species, with the objective of providing the necessary minimum flexibility and discouraging discards. Transfer of quota between vessels shall take effect only after it has been authorised and recorded to the official central data base and information on each vessels catch quota and quota use shall be updated regularly and made public and accessible to all on the official website, thus ensuring transparency.				
Evidence Rat- ing:	Low 🗌	Medium 🔲		High 🗹	
Non-con- formance:	Critical	Major 🗌	Minor 🗌	None 🗹	

SUMMARY EVIDENCE

Landed catches are subtracted from the relevant quotas (allowable catch) of the vessel or vessel group. Vessels must weigh catch within two hours of landing. The official weighed catch for each vessel is then submitted by the Port Authority to the Fisheries Directorate's catch registration system and deducted from the vessel's quota. Comparison of the official weighed catch is made with the vessels logbook as part of this process. Transfers of quota to meet any shortfall are also monitored to ensure any additional quota required is secured. Processed at sea catch is also monitored, including its conversion to live weights which are then deducted from the vessel's quota.

Some flexibility occurs in the quota management system so that the species composition of catches may be matched with the quota portfolio available to individual fishing vessels and to discourage discarding. This includes provision for some limited quota transfer between different species using 'cod-equivalents'.

EVIDENCE

As noted in clause 2.1, information from fresh fish landings is collected through the portside official weighing system which is carried out by official staff and calibrated systems. Vessels must weigh catch within two hours of landing on the quay. The system is developed to standardise weights and tares for ice and tubs (a standard tub is used throughout Iceland for fresh fish and has a capacity of 280-300 kg). The weight registration document for each vessel is transmitted to the Directorate which also receives the e-logbook information. These two sets of information are then compared, and the appropriate reduction is made to the vessel quota. Any transfer under the ITQ system for each vessel is also monitored to ensure that any additional quota requirements are rented from other vessels within a 3-day period as required by law (Act No. 57/1996). The reporting system is near real time (circa. 24 hours).

The officially weighed catches are the official catch of record on which subsequent deductions from vessels' quota is based with e-log information being used as a secondary source to ensure accuracy.

Processed at sea catch is registered as processed weights using an officially approved yield. This is monitored and verified by the Directorate staff. Weights at landing are checked at the processing base by Directorate staff. Processed weights are converted to live weight equivalents for deduction from each vessel's quota and management purposes by staff at the Directorate.

Cod equivalents

The determination of cod equivalent coefficients is based on Article 19. Act no. 116/2006 on fisheries management:

The Ministry shall calculate the cod equivalent before 15 July each year for each species that is subject to a decision on fisheries management, cf. Article 20, and take into account a twelve-month period beginning on 1 May of the previous year and ending on 30 April. Cod equivalents shall be calculated as the proportion of the value of individual species that are subject to a decision on the management of fishing of the value of gutted cod. The value calculation shall be based on the total catch volume and the total value of these species according to information from the Directorate of Fisheries. When fish is sold fresh abroad, 88% of its sales value shall be used. In the case of demersal fish, with the exception of redfish, gutted fish shall be used.

The following factors are in accordance with the decisions of the Ministry of Fisheries on the value ratios of individual species and apply to the relevant fishing year. The cod equivalent coefficients of several species are based on calendar years, e.g. 2001/2002 = 2002, 2000/2001 = 2001 etc. This applies to Norwegian-Icelandic herring, Arctic cod, blue whiting, redfish and shrimp in the Flemish Basin. Figures for cod equivalents are available at http://www.fiskistofa.is/fiskveidistjorn/stjornfiskveida/thorskigildisstudlar/.

All transfers of quota must be authorised by the Fisheries Directorate. The Directorate of Fisheries must be notified of the transfer of quota and must receive this no later than 15 days after the end of the fishing season. Application forms for the transfer of quota are available online¹¹⁹ and must be transmitted directly to the Directorate for authorisation of the transfer. Information on the catch quota, including quota transfers, of each vessel or vessel group, is recorded in the official central database (GAFL) (see evidence presented in clause 2.3.1.3).

¹¹⁹ http://www.fiskistofa.is/eydublod/flutningurveidiheimilda/

Clause 2.3.4 – Rules are enforced

lause 2.5.4 – Rules are emorted				
Supporting Clauses:	2.3.4.1			
Important Note:	No changes to Clauses in IRFM Standard v2.0.			
Clause Guid- ance:	Surveillance and enforcement of rules are carried out by the Icelandic Coastguard, the Marine Research Institute and the Fisheries Directorate. There are various penalties for serious infractions depending on the nature of the infraction and the number of times the offender has contravened the regulations.			
Evidence Rat- ing:	Low 🗌	Medium		High 🗹
Non-con- formance:	Critical 🗌	Major 🗌	Minor 🗌	None 🗸
SUMMARY EVIDENCE				
SUMMARY EVI	DENCE			
		oast Guard and Fi	skistofa. The overa	Il level of compliance appears to
		past Guard and Fi	skistofa. The overa	ll level of compliance appears to
Rules are enfo		past Guard and Fi	skistofa. The overa	Il level of compliance appears to

EVIDENCE

There is a clearly established legal framework which sets out rules and regulations relating to fishing activity within Icelandic waters and gives powers to the Ministry, the Fisheries Directorate, the Coast Guard and the MFRI to monitor fishing activities and enforce these rules. The penalties for violation of the laws and regulations have been described in clause 2.1 and range from the issue of reprimands by the Directorate of Fisheries and the suspension of commercial fishing permits to confiscation of gear and catch, fines and, in cases of serious or repeated deliberate violation, imprisonment for up to six years (for example, Articles 24 and 25 of Act No. 116/2006⁷⁵; Articles 15-17 of Act No. 79/1997^{Error! Bookmark not defined.}; Chapter 4 of Act no. 57/1996⁷⁶).

Rules are enforced by the Icelandic Coast Guard and Fiskistofa. The overall level of compliance appears to be adequate. Please refer to the information, tables and figures provided under clause 2.1.

Clause 2.3.5 – Analysis is carried out

Supporting Clauses:	2.3.5.1, 2.3.5.2, 2.3.5.3			
Important Note:	No changes to Clauses in IRFM Standard v2.0.			
Clause Guid- ance:	Analysis shall be carried out with the aim of detecting any deviations that may occur of the actual total catch from the Total Allowable Catch (TAC). Measures are available and are adopted when indicated. Anyone purchasing and/or selling catches shall be obligated to present reports to the appropriate authorities, containing information on the purchase, sale and other disposition of fish catches.			
Evidence Rat- ing:	Low 🗌	Medium 🔲		High 🗹
Non-con- formance:	Critical 🗌	Major 🗌	Minor 🗌	None 🗸

SUMMARY EVIDENCE

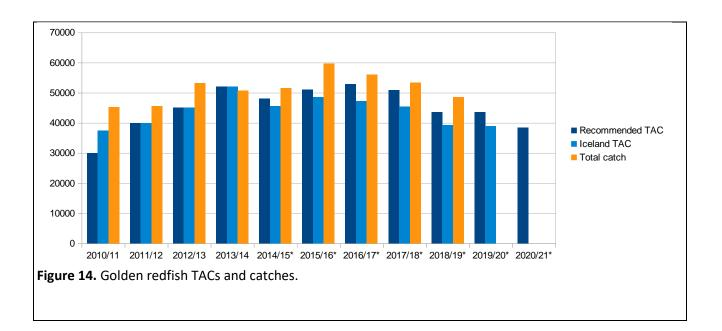
Analysis shall be carried out with the aim of detecting any deviations that may occur of the actual total catch from the Total Allowable Catch (TAC). Measures are available and are adopted when indicated.

EVIDENCE

Given the fact that all catches are recorded on the central database any deviations between actual total catch and the TAC for a particular species are easily detectable. Note that deviations may be attributable to the legitimate inter-species, inter-vessel or inter-annual quota transfers but, in any case, where there are anomalies analysis is carried out to determine the root cause of the deviation. Reasons for deviations include the following:

- Transfer of quotas between years, which is legal within bounds.
- Transfer of quotas between species is possible to some extent, but quotas of other species cannot be used to cover cod catches.
- The smallest boats have a different system for limiting catches, which is essentially an effort control system. Predicted catches in that system were accounted for when setting the general TAC in the ITQ system, but the catches tended to exceed predictions. The current effort control system for the small boats that started in 2009, includes TAC constraint so catches should not exceed TAC by large amount (1-2%).
- There are some fisheries outside the general quota system, see Clause 1.1.3.
- Catches that would be illegal to sell (for example undersized fish) shall still be landed and sold, but the vessel gets only a minor part of the payment. The rest goes to a fund to support research. The amount is only partially subtracted from the quota.
- The Faroes and Norway have some small fishing rights in Icelandic waters which in some, but not all years have been accounted for when setting the national quota.

The historical record of adherence to the quotas for Golden redfish is shown below:



7.3. Section 3: Ecosystem Considerations

Clause 3.1 – Guiding Principle

ciaase s.i	amg i imeibie			
Supporting Clauses:	3.1.1, 3.1.2			
Important Note:	Clause 3.1.1: Text added (Bold) in IRFM Standard v2.0: <i>Adverse impacts of the fishery on the ecosystem shall be considered and appropriately assessed and effectively addressed, consistent with the precautionary approach¹²⁰. Clause 3.1.1 (minor change) – consistency with precautionary approach specifically addressed below.</i>			
Clause Guid- ance:	Adverse impacts of the fishery on the ecosystem (e.g. bycatch, ETP species interactions, habitat and foodweb interactions etc.) shall be considered, appropriately assessed and effectively addressed. Those impacts that are likely to have serious consequences shall be addressed. This may take the form of an immediate management response or further analysis of the identified risk.			
Evidence Rat- ing:	Low 🗌	Medium 🔲		High 🔽
Non-con- formance:	Critical	Major 🗌	Minor 🗌	None 🗹
SUMMARY EVIDENCE Since the Icelandic groundfish fishery of which Golden redfish is part of is multispecies in nature with vessels simultaneously targeting numerous species, habitat and bycatch effects are generally attributed to the fishery as a whole rather than to any species in particular. Most commercially fished species in Iceland, target or non target, are now part of the ITQ system and as such they are retained and accounted for within the catch accounting system operated by Fiskistofa. Discarding is prohibited. There are vulnerable and /or Endangered, Threatened and Protected (ETP) species occurring in Icelandic waters according to OSPAR.				
E-logbooks recording of all marine mammals and seabirds catches (by species and numbers) is a legal requirement (Reg. 126/2014). A smartphone App has been deployed by the Directorate of Fisheries to make both reporting and identification of bycatch easier for small boat operators in the fishery. Interactions between fishing gears and the seabed are highly dependent on gear type with towed bottom gears such as demersal trawls and dredges having a greater impact than static gear such as longlines, set nets or pots.				
It is the policy of the Icelandic government to protect vulnerable marine ecosystems (VMEs; coldwater corals and hydrothermal vents), from significant adverse impact from bottom contacting gear. Large areas within the Icelandic EEZ are closed, either temporarily or permanently, to fishing for a variety of reasons; these include the protection of juveniles, spawning fish and VMEs. Cumulatively, a large portion of Icelandic shelf area within which fishing activities occur is closed to bottom trawling.				

120 In this context refer to 2009 FAO Guidelines for Ecolabelling of Fish and Fishery Products from Marine Capture Fisheries, Article 31: Adverse impacts of the fishery on the ecosystem should be appropriately addressed. Much greater scientific uncertainty is to be expected in assessing possible adverse ecosystem impacts of fisheries than in assessing the state of target stocks. This issue can be addressed by taking a "risk assessment/risk management approach". For the purpose of development of ecolabelling schemes, the most probable adverse impacts should be considered, taking into account available scientific information, and traditional, fisher or community knowledge provided that its validity can be objectively verified. Those impacts that are likely to have serious consequences should be addressed. This may take the form of an immediate management response or further analysis of the identified risk....

Form 9h Issue 1 August 2018

EVIDENCE

Associated species catch and bycatch to the fishery

The Icelandic groundfish fishery is multispecies in nature with vessels simultaneously targeting numerous species. With regards to catches, most commercially fished species in Iceland are now part of the ITQ system. Discarding is prohibited and comparison between observer measured catch compositions and self-reporting by fishers ensures that a high level of compliance with the ban on discarding is maintained. The species listed below are those that were identified during the Golden Redfish re-assessment in 2019 (i.e. the previous audit)¹²¹. A status update on each of these species is provided below.

Status of bycatch and associated species in the golden redfish target and non-target fisheries as identified during the re-assessment from historic average catches for each relevant gear type. All data and information is derived from the MFRI Advice page¹²² for each individual species.

ÞORSKUR − *COD* (*Gadus morhua*)¹²³

Estimated spawning stock biomass (SSB) has increased in recent years and has not been larger in almost 60 years. Harvest rate has declined and is at its lowest value in the assessment period. Recruitment since 1988 (mean = 140) is lower than the average recruitment in the period 1955–1985 (mean = 205). The increase in SSB is therefore primarily the result of lower harvest rate. Sizes of the year classes 2014 and 2015 are near the long-term average but year class 2016 is small.

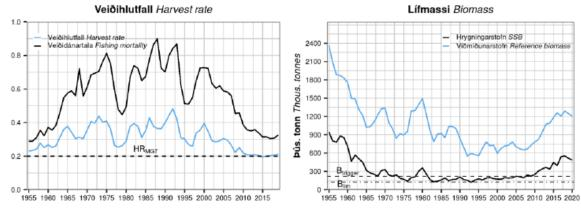
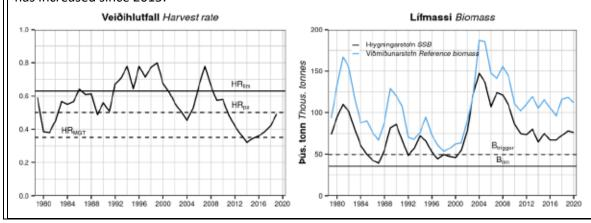


Figure 15. Icelandic cod harvest rate and biomass.

ÝSA – HADDOCK (Melanogrammus aeglefinus)¹²⁴

The spawning-stock biomass (SSB) has decreased since 2008, but stabilized above MSY Btrigger in recent years. The harvest rate is currently estimated above HRMGT = HRMSY. Recruitment is highly variable and has increased since 2015.



¹²¹ https://www.responsiblefisheries.is/media/1/form-9e-irf-icelandic-redfish-re-assessment-final-certification-report-july-2019.pdf

¹²² https://www.hafogvatn.is/en/harvesting-advice

¹²³ https://www.hafogvatn.is/static/extras/images/01-cod1206996.pdf

¹²⁴ https://www.hafogvatn.is/en/moya/extras/categories/radgjof/ysa

Figure 16. Icelandic haddock harvest rate and biomass.

UFSI – SAITHE (Pollachius virens)¹²⁵

The spawning-stock biomass (SSB) is currently at the time-series maximum. The harvest rate has declined from 2009 and is presently estimated below HRMGT. Recruitment in the last decade has been high. The reference biomass has increased since 2015 due to the large 2012 year class. Year classes 2013 and 2014 are estimated to be above average but year class 2015 small.

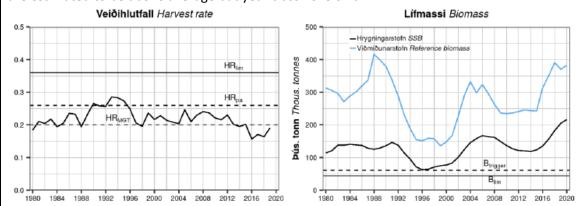
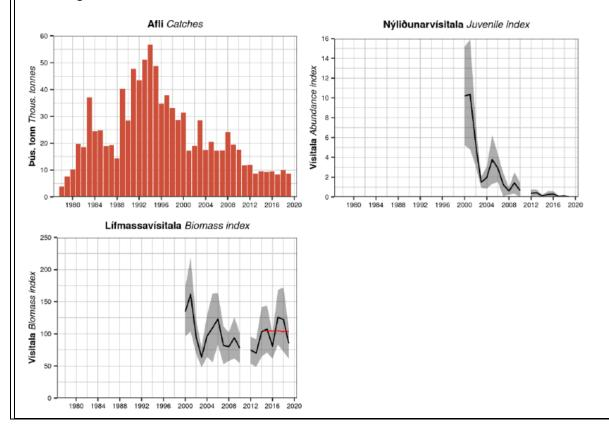


Figure 17. Icelandic saithe harvest rate and biomass.

DJÚPKARFI - DEMERSAL BEAKED REDFISH (Sebastes mentella)126

The IS-SMH biomass index has been variable since 2012. Since 2007, survey estimates have consistently shown very low estimates for juveniles (≤30 cm). The biomass index shows some stability in recent years although recruitment is very limited and cause for caution. Catches in the previous 5 years have generally been in agreement with advice and TAC.



^{125 &}lt;a href="https://www.hafogvatn.is/en/moya/extras/categories/radgjof/ufsi">https://www.hafogvatn.is/en/moya/extras/categories/radgjof/ufsi

¹²⁶ https://www.hafogvatn.is/static/extras/images/61-demersalsmentella1206848.pdf

Figure 18. Icelandic demersal beaked redfish biomass. Red horizontal lines indicate average biomass indices for 2015–2017 and for 2018–2019 used in the advice calculations.

GRÁLÚÐA – GREENLAND HALIBUT (Reinhardtius hippoglossoides)¹²⁷

The stock biomass is stable and is above MSY Btrigger. Fishing mortality is estimated to be above FMSY.

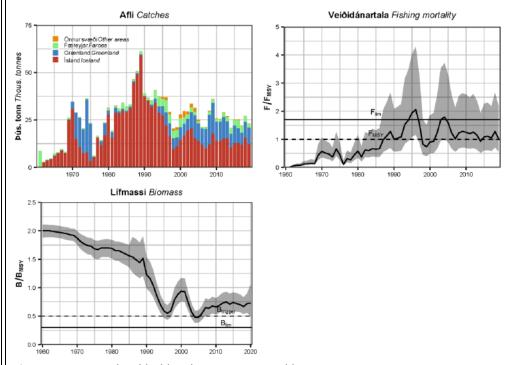


Figure 19. Greenland halibut harvest rate and biomass.

LANGA - LING (Molva molva)128

The spawning-stock biomass (SSB) and the reference biomass (ling >75 cm) in 2013–2018 were among the highest in the time series, but are now declining. Harvest rate (HR) has decreased since 2008 and is now the lowest in the time series, but above HRMGT. Recruitment was high from 2004 to 2011 but has declined to the levels of the 1980s and 1990s.

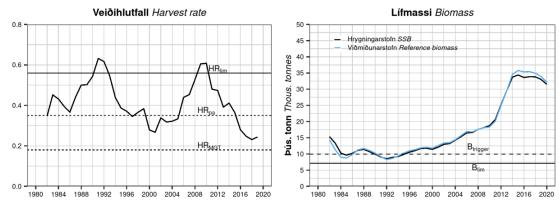


Figure 20. Ling harvest rate and biomass.

TINDASKATA – STARRY RAY (Amblyraja radiate)¹²⁹

¹²⁷ https://www.hafogvatn.is/static/extras/images/22-greenlandhalibut1206853.pdf

¹²⁸ https://www.hafogvatn.is/static/extras/images/06-ling1206876.pdf

¹²⁹ https://www.hafogvatn.is/static/extras/images/12-starryray1206928.pdf

The survey biomass index (IS-SMB) shows a long-term decreasing trend. Since 2008, the biomass index has been stable but at the lowest level in the time series. The abundance index of juveniles (<21 cm) shows large variation without any clear trend. Recruitment is stable. A recommended TAC of 988 tonnes has been provided for the first time for the 2020/2021 season. The catches in the previous 3 years were below this threshold ranging from 550 to 798 tonnes.

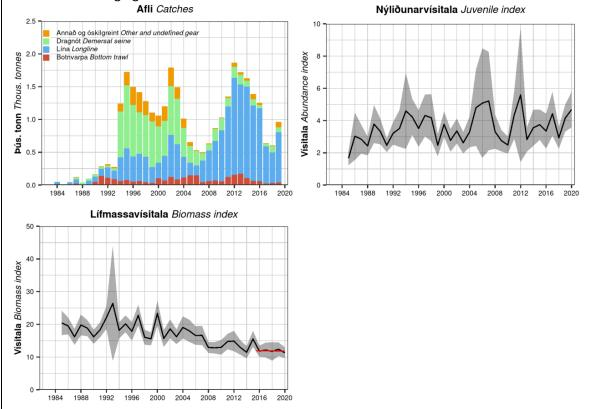


Figure 21. Starry skate harvest rate and biomass.

STEINBÍTUR-ATLANTIC WOLFFISH (Anarhichas lupus)130

Harvestable biomass declined from 2006–2013 but has increased since then and is now close to the highest level in the assessment history. Fishing mortality has been below FMSY since 2013. Recruitment has been low since 2006, as compared to the two preceding decades.

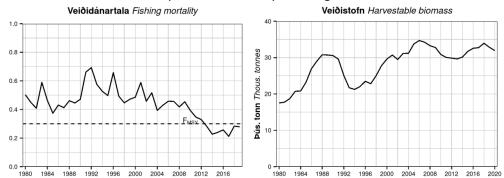


Figure 22. Atlantic wolffish harvest rate and biomass.

HLÝRI - SPOTTED WOLFFISH (Anarhichas minor)131

¹³⁰ https://www.hafogvatn.is/static/extras/images/09-atlanticwolffish1206916.pdf

¹³¹ https://www.hafogvatn.is/static/extras/images/13-spottedwolffish1206865.pdf

In the re-assessment for this fishery in 2019¹³² a small percentage (i.e. 0.86%) of spotted wolffish was associated to the longline catches of golden redfish (2.5% of total catches by all gears). More generally speaking, and since spotted wolffish are mainly caught as bycatch, catches have been above recommendations since 2012, and biomass indices are now at historically low levels, MFRI recommended in their 2020 advice that fishermen will be allowed to release spotted wolffish caught beyond set TAC. The first formal TAC was instituted for the 2019/2020 season to maintain catches within a set limit. The biomass index has decreased since 2008 and continuously from 2015. SSB is likely to be below any candidate value of Blim. The juvenile index indicates a recruitment failure since 2012. Fproxy has been above target in recent years.

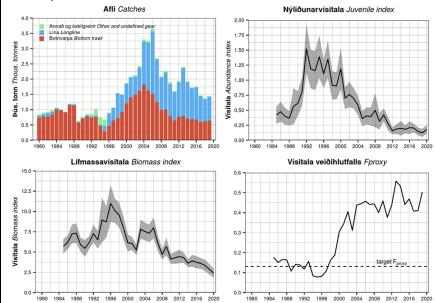


Figure 23. Spotted wolffish harvest rate and biomass.

Additional management measures have been implemented for this stock in 2020. During the remote site visit the MFRI communicated that there is a strong need to protect the stock. Studies in Canada show that wolffish is generally fairly robust and can survive capture by trawls. For example, Grant and Hiscock (2014)¹³³ showed a 92-100% post capture survival for spotted wolffish following net entrainment in commercial bottom otter trawl tows up to 2.5 h, haul back through a thermocline (range, 5.8 °C), and exposure to 5-13 °C air temperatures for up to 2 h. As a result of this, the MFRI gave a landings advice for the 2020/21 season and suggested that fishers would be allowed to discard spotted wolffish as per Regulation 1256/2020¹³⁴ which now allows fishers to discard viable (living) spotted wolffish, as opposed to landing it dead, taking advantage of the high post capture survival of this fish. As per article 1 of this regulation, if spotted wolffish is released, the type and estimated quantity in kilograms released shall be recorded in an electronic catch logbook or the smart device program. Hence the amount caught and landed and the amount caught and released will be recorded. In addition, the MFRI is in the process of measuring the survival of spotted wolffish in Icelandic waters and, in addition to age reading, they hope to potentially develop a recovery plan for the stock. It is expected that the allowance to release live individuals (as opposed to having to land them) will contribute to bring the catches within TAC as a first step towards stock rebuilding.

https://www.responsiblefisheries.is/media/1/form-9e-irf-icelandic-redfish-re-assessment-final-certification-report-july-2019.pdf Grant, S.M., and Hiscock, W. 2014. Post-capture survival of Atlantic Wolfish (Anarhichas lupus) captured by bottom otter trawl: Can live release programs contribute to the recovery of species at risk? Fish. Res. 151: 169-176. https://www.sciencedirect.com/science/article/abs/pii/S0165783613002816

¹³⁴ Reglugerð um (2.) breytingu á reglugerð nr. 468/2013, um nýtingu afla og aukaafurða.

GULLLAX – GREATER SILVER SMELT (Argentina silus)¹³⁵

The spawning-stock biomass (SSB) is estimated at historical high level and has increased continuously since 2012. Fishing mortality has decreased significantly since 2013 and is now well below FMSY. Recruitment shows an increasing trend since 2006.

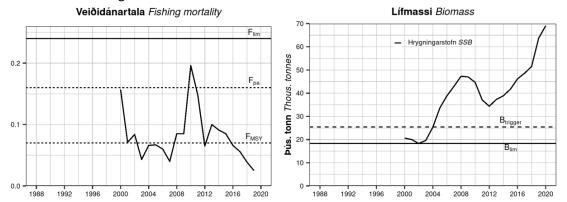


Figure 24. Greater silver smelt harvest rate and biomass.

SKARKOLI - PLAICE (Pleuronectes platessa)¹³⁶

The harvestable biomass steadily increased from 2000–2015 and has been stable since then. Fishing mortality has declined since 1997 and has been around FMSY since 2011. Recruitment has been stable since 1994.

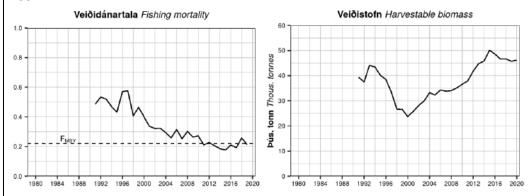


Figure 25. Plaice harvest rate and biomass.

HUMAR - NORWAY LOBSTER (Nephrops norvegicus)137

Stock abundance is estimated to have declined by 27% from 2016–2020. The harvest rate has declined from 1.9% in 2016 to 0.4% in 2020. Burrow density in 2020 (0.065 burrows/m2) is one of the lowest reported for other functional units within ICES. The stock is assumed to be below any candidate value for Blim. MFRI advised a monitoring fishery of no more than 143 tonnes in 2021 for sampling and mapping of distribution. MFRI furthermore advises that Norway lobster fishing areas in Jökuldjúp and Lónsdjúp should be closed for all Norway lobster fishing. To reduce fishing disturbance on Norway lobster grounds, MFRI also advised that areas in Breiðamerkurdjúp, Hornafjarðardjúp and Lónsdjúp remain to be closed for bottom trawling other than Norway lobster trawling. Since 2014/15 catches have been within advice and within the National TAC. The harvest rate is now nominal (i.e. 0.4%).

¹³⁵ https://www.hafogvatn.is/static/extras/images/19-greatersilversmelt1206861.pdf

https://www.hafogvatn.is/static/extras/images/23-plaice1206904.pdf

¹³⁷ https://www.hafogvatn.is/static/extras/images/040-humar1235184.pdf

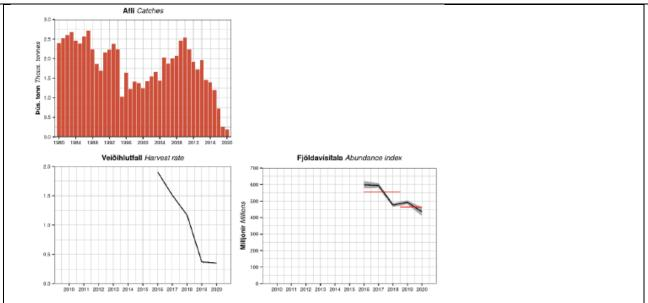


Figure 26. Norway lobster harvest rate and biomass.

ÞYKKVALÚRA – LEMON SOLE (Microstomus kitt)¹³⁸

The IS-SMB biomass index has been variable and decreasing from the maximum in 2006. Fproxy has been highly variable for two decades. IS-SMB recruitment index is close to average but has decreased from the maximum in 2010–2013.

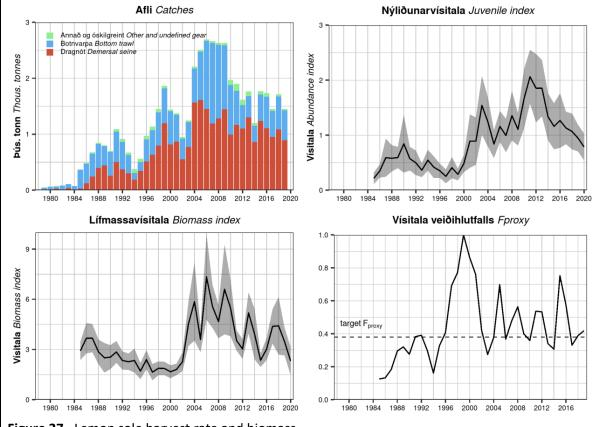


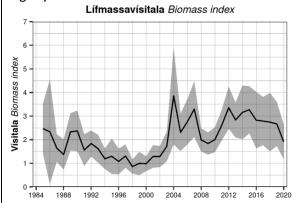
Figure 27. Lemon sole harvest rate and biomass.

LANGLÚRA – WITCH (Glyptocephalus cynoglossus)¹³⁹

¹³⁸ https://www.hafogvatn.is/static/extras/images/24-lemonsole1206924.pdf

¹³⁹ https://www.hafogvatn.is/static/extras/images/25-witch-11206950.pdf

IS-SMB biomass index has been high since 2004. The recruitment index has, however, declined since 2009 and reached an all-time low in 2011–2020. Fproxy has remained relatively low and stable over the last eight years.



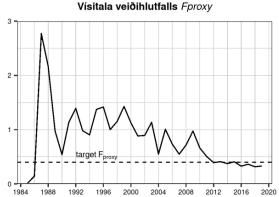
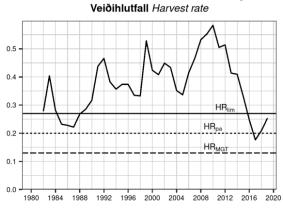


Figure 28. Witch harvest rate and biomass.

KEILA - TUSK (Brosme brosme)140

SSB has remained constant at a low level in recent years but the reference biomass (tusk ≥40 cm) has decreased since 2008 and is now at the lowest level in the time series. Harvest rate declined in 2010–2017, but has increased since then and is above HRMGT and close to HRlim. Recruitment in 2012–2014 was low, but has increased since then and was high in 2019 and 2020.



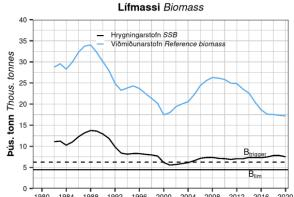


Figure 29. Tusk harvest rate and biomass.

SKÖTUSELUR - ANGLERFISH (Lophius piscatorius)141

The biomass index was high in 2005–2011 compared to previous years but has since then decreased substantially. Juvenile indices show strong recruitment for year classes 1998–2007, but poor recruitment after this period. Fproxy was stable when the stock peaked but has decreased in recent years. Catches since 2013/14 have on average been within advice and National TAC.

¹⁴⁰ https://www.hafogvatn.is/static/extras/images/08-tusk1206956.pdf

¹⁴¹ https://www.hafogvatn.is/static/extras/images/14-anglerfish1206912.pdf

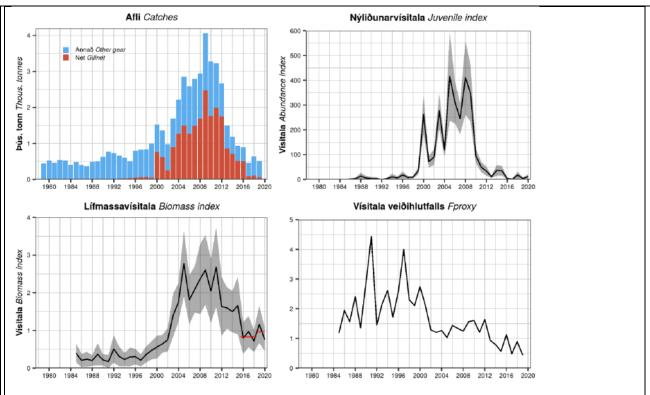


Figure 30. Anglerfish harvest rate and biomass.

STÓRKJAFTA - MEGRIM (Lepidorhombus whiffiagonis)142

IS-SMB juvenile index declined rapidly between 1989 and 1994. It stayed low until 1999, after which it increased and remained high until 2012. Since 2013 the juvenile index has remained very low. The biomass index has for the most part followed the fluctuations in the recruitment index. It remained stable in 2006-2018 but in the past two years the biomass index has declined and has not been lower since 2001. Megrim is only caught as a bycatch and usually in small quantities (average of around 400 tonnes a year in the past decade). In 2019, approximately 60% of landed megrim was fished in Nephrops trawl and 30% in bottom trawl. The MFRI is considering further management action on this stock if the decline continues.

¹⁴² https://www.hafogvatn.is/static/extras/images/26-megrim_tr1206921.pdf

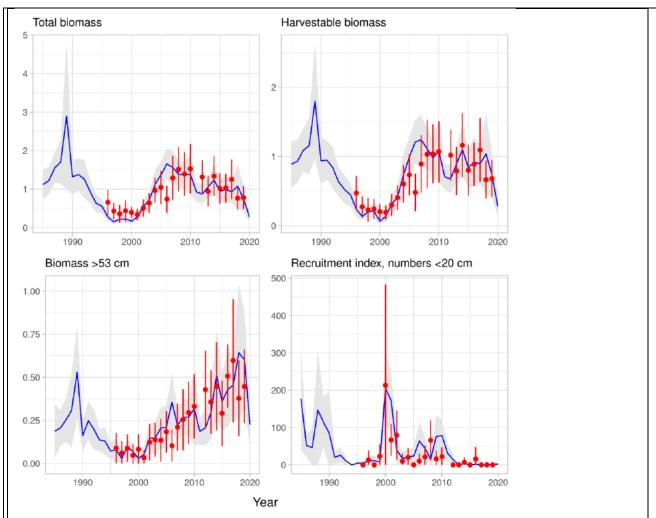


Figure 31. Megrim. Total biomass indices (upper left) and harvestable biomass indices 40 cm) (upper, right), biomass indices of larger ind. 53 cm) (lower left) and juvenile abundance indices (≤2 0 cm) lower right from the spring survey (blue) from 1985 and autumn survey (red) from 1996, along with the standard deviation.

LÝSA – WHITING (Merlangius merlangus)¹⁴³

The biomass index was low in 2012–2015 followed by an increase until 2019. The recruitment index was low in 2009-2014 but has increased in recent years. Fproxy was high in 2009–2015 but has since decreased steadily.

¹⁴³ https://www.hafogvatn.is/static/extras/images/04-whiting1206892.pdf

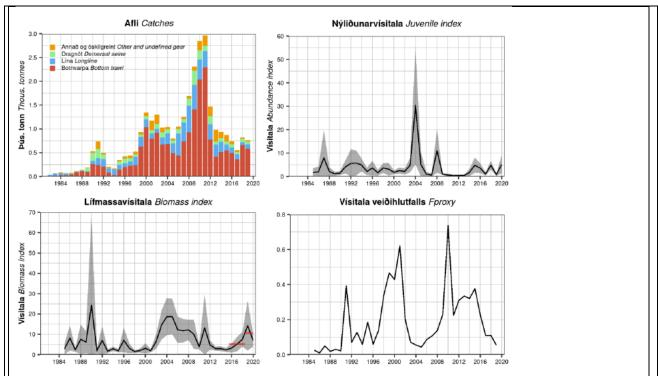
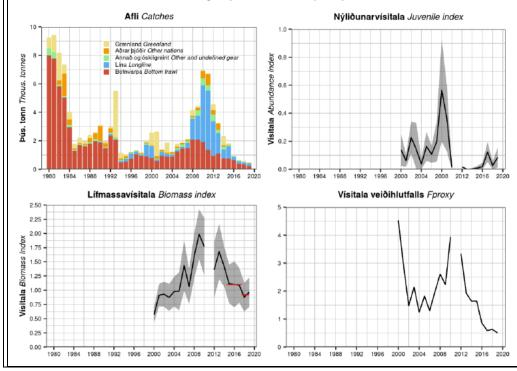


Figure 32. Catches by gear type, IS-SMB juvenile (≤20 cm) and biomass (≥40 cm) indices, and Fproxy. Grey areas represent 95% CI. Red horizontal lines indicate average biomass indices for 2016–2018 and 2019–2020 used to calculate the advice.

BLÁLANGA - BLUE LING (Molva dipterygia)144

The biomass index peaked in 2009 but has declined since then. The juvenile index was at a historic low in 2010–2016 but has increased slightly since then. Fproxy has been at a low level for the last 4 years.



¹⁴⁴ https://www.hafogvatn.is/static/extras/images/07-blueling1206845.pdf

Figure 33. Blue ling. Catches in Icelandic waters by gear type and catches in Greenlandic waters, IS-SMH juvenile (≤40 cm) and biomass (≥40 cm) indices, and Fproxy. Grey areas represent 95% CI. Red horizontal lines indicate average biomass indices for 2015–2017 and for 2018–2019 used in the advice calculations.

Endangered, Threatened and Protected (ETP) and vulnerable species interactions

Context. The golden redfish fishery catches most of its target with bottom trawl gear (>92%), with smaller catches from longline gear (2.5%), nephrops trawl (3.5%) and other gears collectively catching between 1 and 2% of the total catches. The update below mainly refer to gillnet gear and longline gear, both of which are responsible for small to negligible catches of redfish, and therefore bycatch of vulnerable species such as marine mammals and seabirds.

Updates from the 2021 audit and remote site visit are presented below. Below is the latest (available) reported bycatch from the fishing fleet by gear that has been provided by the MFRI. They report that (as somewhat expected) logbook records were generally much lower than the estimated bycatch. As an example, the total bycatch of reported harbour porpoises in the gillnet fishery over the 4 years was 171 porpoises while the total observed by inspectors and in the MFRI cod gillnet survey (3.7% of total effort) was 119 porpoises.

Table 12. Bycatch of marine mammals and seabirds by gear type in 2016-2019 as reported by the fishing fleet. Source MFRI, January 2021.

Cod and Greenland halibut gillnets					
Species	2016	2017	2018	2019	Total
Harbour porpoise	52	45	48	26	171
White beaked dolphin	1	0	0	1	2
Harbour seal	11	12	7	8	38
Grey seal	4	1	1	1	7
Harp seal	2	0	0	0	2
Ringed seal	0	0	0	1	1
Humpback whale	1	0	0	0	1
Northern bottlenose whale	0	0	1	0	1
Risso's dolphin	0	0	7	0	7
Total marine mammals	71	58	64	37	230
Common guillemot	32	40	35	38	145
Northern fulmar	0	2	0	0	2
Brünnich's guillemot	0	0	0	3	3
Black guillemot	0	2	0	26	28
Cormorants	0	1	2	4	7

Total seabirds		32	45	37	71	185
Demersal longline		L				
Species		2016	2017	2018	2019	Total
Northern fulmar		61	303	539	195	1098
Northern gannet		0	27	3	0	30
Seagull species			8	3	0	36
Total seabirds		86	338	545	195	1164
Demersal otter trawl						
Species	2016	2017	2018	2019		Total
Harbour seal	0	0	3	1		4
Unidentified dolphin	0	0	1	0		1
Total marine mammals	0	0	4	1		5
Northern gannet	0	0	0	3		3
Total seabirds	0	0	0	3		3

Most recent estimates of marine mammal and seabird bycatch can be found in the table below. The MFRI highlighted that these numbers are from a technical report that will be published in the spring. The estimates are stratified by area (four areas) and based on inspector records and MFRI survey data (gillnets). The estimate for common loon has extremely low precision, as it is based on one incident when 3 birds were caught. It is the only event of loon bycatch that we have observed, which suggests that bycatch is rarer than this estimate suggests. The same applies for other species that have estimates only based on 1-2 incidents.

Table 13. Estimates of annual bycatch of marine mammals and seabirds by gear type and area for the period 2016-2019. Numbers are shown raised by effort, but observed animals are shown in brackets. Source MFRI, January 2021.

Cod and Greenla	Cod and Greenland halibut gillnets					
Species/Area	NW	NE	SW	SE	Total	95% CI
Harbour por- poise	222 (25)	231 (28)	207 (40)	151 (26)	811 (119)	575-1065
Harbour seal	18 (2)	0 (0)	0 (0)	0 (0)	18 (2)	0-44
Grey seal	9 (1)	0 (0)	0 (0)	0 (0)	9 (1)	0-27
Harp seal	9 (1)	58 (7)	0 (0)	0 (0)	67 (8)	25-126
Ringed seal	9 (1)	0 (0)	0 (0)	0 (0)	9 (1)	0-27

White beaked dolphin	18 (2)	0 (0)	0 (0)	0 (0)	18 (2)	0-44
Total marine mammals	285 (32)	289 (35)	207 (40)	151 (26)	930 (133)	600-1332
Common guil- lemot	248 (28)	41 (5)	145 (28)	0 (0)	434 (61)	297-594
Northern ful- mar	0 (0)	8 (1)	104 (20)	6 (1)	118 (22)	67-187
Common loon	0 (0)	25 (3)	0 (0)	0 (0)	25 (3)	8-49
Brünnich's guillemot	9 (1)	0 (0)	10 (2)	0 (0)	19 (3)	0-52
Eider	0 (0)	16 (2)	0 (0)	0 (0)	16 (2)	0-41
Total seabirds	257 (29)	91 (11)	259 (50)	6 (1)	612 (98)	373-924
Longlines						
Species/Area	NW	NE	SW	SE	Total	95% CI
Northern gan- net	267 (12)	0 (0)	200 (13)	0 (0)	467 (25)	263-693
Northern ful- mar	2115 (95)	957 (57)	46 (3)	598 (10)	3716 (165)	2829-4636
Herring gull	111 (5)	0 (0)	0 (0)	0 (0)	111 (5)	44-200
Lesser black- backed gull	779 (35)	0 (0)	0 (0)	0 (0)	779 (35)	579-1002
Total seabirds	3272 (147)	957 (57)	246 (16)	598 (10)	5073 (230)	3715-6531
Demersal trawl						
Species/Area	NW	NE	SW	SE	Total	95% CI
Grey seal	17 (1)	0 (0)	0 (0)	0 (0)	17 (1)	0-50
Harp seal	17 (1)	0 (0)	0 (0)	0 (0)	17 (1)	0-50
Total marine mammals	34 (2)	0 (0)	0 (0)	0 (0)	34 (2)	0-100
Northern gan- net	0 (0)	0 (0)	21 (1)	0 (0)	21 (1)	0-62
Total seabirds	0 (0)	0 (0)	21 (1)	0 (0)	21 (1)	0-62

Annual estimates of harbour porpoise by-catch have decreased in recent years as gillnet effort has decreased, from a high of 7,300 animals in 2003 to about 1600 animals in 2009–2013 and down to about 750 animals in

2014-2015¹⁴⁵. Of the updated numbers provided in the tables above by the MFRI during the remote site visits in January 2020 we note that the estimated bycatch of harbour porpoise between 2016 and 2019 are comparable to those of 2014 and 2015. Furthermore, a harbour porpoise status update from NAMMCO is provided below.

Harbour Porpoises (*Phocoena phocoena*)

Harbour porpoises are classified as Least Concern in the IUCN Red List¹⁴⁶ (population trend unknown, last assessed in 2020). They are also classified as Least Concern in the Icelandic National Redlist (based on a 2016 assessment)¹⁴⁷. Annual estimates of harbour porpoise by-catch have decreased in recent years as gillnet effort has decreased (see table below), from a high of 7,300 animals in 2003 to about 1600 animals in 2009-2013¹⁴⁸ and down to about 750 animals in 2014-2015.

The latest Report of the NAMMCO Scientific Committee Working Group on Harbour Porpoise (19-22 March 2019)¹⁴⁹ reported the following about the Icelandic harbour porpoise population.

The assessment for Iceland made during the Tromsø WS was discussed. Although there are indications that the Icelandic population is part of a larger North Atlantic one, for pragmatic reasons a separate assessment was carried out. There was a significant effort in the 1990s to collect samples for analysis of biological parameters and payments are still being offered to fishermen for genetic samples from by-caught animals.

Analysis of all sampling efforts is planned to be finalised at the end of 2019. One absolute abundance estimate from a harbour porpoise survey in 2007 is available (although should be treated with caution since the aerial survey covered an unknown fraction of the area of distribution). Two relative abundance estimates from genetic close-kin analysis were also used in the assessment. The WG agreed it was not clear whether it was appropriate to use close-kin genetic analysis and that appropriate expertise to provide a sufficiently competent review of this as an approach for estimating abundance was lacking.

Direct hunting of harbour porpoises is not widespread in Iceland but there is significant by-catch, particularly in the gillnet fishery for lumpfish (primarily) and the cod gillnet fisheries. Efforts to reliably estimate the extent of this by-catch are ongoing. The WG reran the population model with some changes and agreed that although there was sufficient information available to run the same model for Iceland as used for Greenland, it would require more time.

After reviewing the assessment and noting the recent decline in by-catch, the WG agreed that there was no specific cause for concern for harbour porpoises in Iceland. However, they also concluded that the lack of time and expertise meant they were not in a position to provide management advice on sustainable removals.

Seals and white beaked dolphin

The updated bycatch data on seals and white beaked dolphin is similar to or less in numbers to the data from 2014-16 analysed in the Re-Assessment report. The yearly removals are considered to be small at 9-18 individuals from gillnets gear and 17 individuals (grey seals) from bottom trawl, and unlikely to have any effects to any of these species. The bycatch of harp seal was estimated at 67 individuals annually and 17 individuals in bottom trawls, also considered to be unlikely to negatively affect the population, considering that the species is classified as Least Concern on the IUCN Redlist (2015 assessment, population trend increasing and

¹⁴⁵ See Figure 55 of the February 2020 IRFM Icelandic Cod Re-Assessment Report available at https://www.responsiblefisheries.is/certification/certified-fisheries/cod

¹⁴⁶ https://www.iucnredlist.org/species/17027/50369903

¹⁴⁷ https://www.ni.is/node/27406

¹⁴⁸ Pálsson ÓK, Gunnlaugsson Th, and Ólafsdóttir D. 2015. By-catch of seabirds and marine mammals in Icelandic Fisheries. Marine Research no 178. https://www.hafogvatn.is/static/research/files/fjolrit-178pdf

¹⁴⁹ https://nammco.no/wp-content/uploads/2019/02/final-report hpwg-2019.pdf

estimated globally at 4,5 million mature individuals)¹⁵⁰. There is no updated information on these species' population abundance from the MFRI Advice website as of the spring of 2021, but we note the study highlighted below.

Punt et. al. 2020¹⁵¹ published a Management Strategy Evaluation(MSE) study applied, for illustrative purposes, to export fisheries in Iceland that impact harbor porpoises (*Phocoena phocoena*), harbor seals (*Phoca vitulina*), and grey seals (*Halichoerus grypus*). Several management strategies were evaluated. The cod fishery is the largest source of human-caused mortality of harbor porpoises in Iceland, but the porpoise population is assessed to be above maximum net productivity level (MNPL) currently and is predicted to continue to increase despite current levels of human-caused mortality. In contrast, the major source of mortality for the two seal species is bycatch in the lumpfish fishery. Harbor seals, in particular, are declining, and unless the impacts of the lumpfish (*Cyclopterus lumpus*) fishery are reduced, this downward trend is predicted to continue.

Seals hunting prohibition

At the end of December 2019, a new regulation no. 1100/2019 on the prohibition of seal hunting was published. The regulation applies to prohibition hunting for all seal species in Iceland. The regulation states that seal hunting is not permitted in Icelandic for all areas (in the sea, rivers and lakes) except in special circumstances that may be licensed by the Directorate of fisheries¹⁵².

Pingers testing

The MFRI has been conducting pinger/acoustic device testing in gillnet fisheries for several years now, with mixed results. The last device tested in 2019-2020 showed promise, and publication on the results and possible larger scale trials are planned in 2021 (MFRI, personal communication, 12 January 2021).

Seabirds

For seabirds, the highest estimated bycatch numbers between 2016 and 2019 are those of common guillemot (gillnet), Nothern fulmar, longline and gillnet), lesser black backed gull and northern gannet (both caught with gillnets.

Table 14. Estimates of annual bycatch removal of seabirds species.

Species	Cod gill- nets	Long- line	Otter trawl	Iceland Institute of Natural History (INH) Red List Classifi- cation	Population estimated in INH's 2018 Red List	Annual bycatch % removal of esti- mated population*
Northern fulmar (Fulmarus glaci- alis)	118	3716	0	Endangered	1.2 million pairs	0.14%
Common guil- lemot (<i>Uria aalge</i>)	434	0	0	Vulnerable	693,000 pairs	0.03%
Northern gannet (Morus bassanus)	0	467	21	Vulnerable	37,000 pairs	0.66%

¹⁵⁰ https://www.iucnredlist.org/species/41671/45231087#population

¹⁵¹ https://cdnsciencepub.com/doi/full/10.1139/cjfas-2019-0386

¹⁵² http://www.fiskistofa.is/media/arsskyrslur/Arsskyrsla Fiskistofu 2020.pdf

Brünnich's guil- lemot (Uria lomvia)	19	0	0	Endangered	327,000 pairs	0.003%
Herring gull (Larus argentatus)	0	111	0	Near Threatened	5,000-10,000 pairs	0.74%
Lesser black- backed gull (<i>Larus</i> fuscus)	0	779	0	Data Missing	42,000 pairs	0.93%
Common loon (Gavia immer)	25	0	0	Vulnerable	279 pairs ¹⁵³	4.48%
Common eider (Somateria mollis- sima)	16	0	0	Vulnerable	850,000 birds	0.001%

For all birds but common loon the removals are considered quite limited and unlikely to significantly hinder recovery of these seabirds.

Common Loon

Last assessed in 2018, this species is categorised as Least Concern in the IUCN Red List with a stable global population trend. Wetlands International (2016) estimated the population at 612,000-640,000 individuals. In Europe the breeding population is estimated at 700-1,300 pairs, which equates to 1,400-2,600 mature individuals (BirdLife International 2015). 154

We also note that the assessment from the Iceland Institute of Natural History (INH) Red List Classification states that the population of common loon in Iceland (currently estimated at 279 pairs) is presumed to be somewhat larger, as there are about 500 known nesting sites and the nesting is densest in Mýrar, the heaths up from Dalarna, in Húnavatnssýsla and Borgarfjörður, on Skaga, Norður-Slétta, near Mývatn and in Veiðivötn.

However, given that golden redfish made up an average of less than 0.3% of all the Icelandic gillnet catches in the past between 2016 and 2020, the direct contribution of common loon bycatch in the gillnet fisheries responsible for Golden redfish is negligible, even when considering the small *G. immer* population.

Updates on sharks and rays, Atlantic halibut and whale species

Subsequent from the fishery re-assessment in 2019-2020¹⁵⁵ analysis of ETP species we note that the MFRI provided the following update information relating to fisheries effects.

Sharks and rays

A total of five leafscale gulper sharks have been landed for the last 10 years, all caught in demersal trawl. They are occasionally caught in the trawl fisheries south of the country. Leafscale gulper sharks are usually only found in waters deeper than operated in the main Icelandic commercial fisheries. More leafscale gulper sharks than average have been caught in the MFRI annual autumn survey over the last 5 years or so, as shown below.

¹⁵³ Presumably the population is now somewhat larger, as there are about 500 known nesting sites and the nesting is densest in Mýrar, the heaths up from Dalarna, in Húnavatnssýsla and Borgarfjörður, on Skaga, Norður-Slétta, near Mývatn and in Veiðivötn. Source: https://www.ni.is/node/27141

¹⁵⁴ https://www.iucnredlist.org/species/22697842/132607418#population

¹⁵⁵ https://www.responsiblefisheries.is/media/1/form-9e-irf-icelandic-redfish-re-assessment-final-certification-report-july-2019.pdf

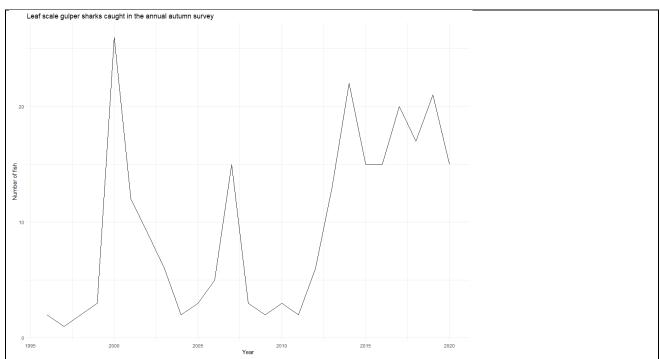


Figure 34. Leaf scale gulper shark caught in the annual autumn survey. Source: MFRI, January 2021.

No basking sharks have been reported or recorded in these fisheries over the last 10 years and the same can be said for surveys and inspector trips.

Grey skate (Dipturus flossada / batis)

Landed catch for the past 5 years has ranged between 127-203 tonnes annually. The population of *D. batis* in Icelandic waters seems to be increasing for the last 10 years or so, despite some bycatch in the longline and trawl, as shown in the figure below.

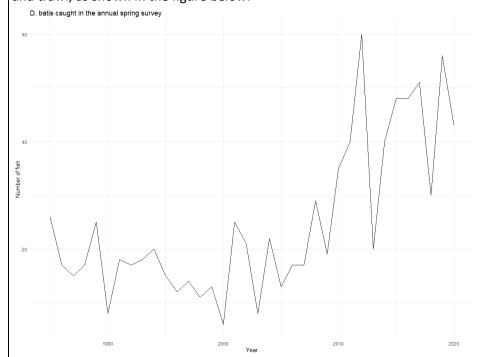


Figure 35. Grey skate caught in the annual spring survey. Source: MFRI, January 2021.

Dogfish, porbeagle and Greenland shark

Regulation 456/2017 states that there is a ban on fishing for Porbeagle sharks, Basking shark and spiny dogfish. Any incidental catches of these species are to be landed and sold on an approved auction market for marine products according to the provisions of Act no. 37/1992, on a special fee for illegal fishing, with subsequent amendments. 156 This is the same mechanism adopted (i.e. VS catches) for Atlantic halibut catches, for which directed fishing is banned. Catches of banned species are sold and 80% of the value goes to a MFRI research fund and only 20% to the fishermen. These VS catches measures are meant to facilitate the landing of every species, discourage potential targeting and avoid discarding.

For these species there is very limited information available and commercial catches are only of a few tonnes per year, per species. They are occasionally caught in both the commercial fishery and surveys, but not in enough quantity to discern any trends.

Atlantic halibut157

IS-SMB recruitment and biomass indices decreased rapidly between 1985 and 1990 and have remained low since. However, the biomass index is currently higher than in 2008-2014 when it was at a historically low level, as shown below. Catches have been extremely small in the past decade.

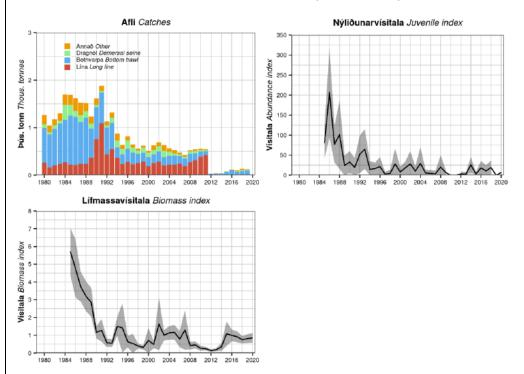


Figure 36. Catch by gear type, IS-SMB juvenile (≤30 cm) and biomass (≥40 cm) indices. Grey areas represent 95% CI.

Blue whales and Northern right whales

The MFRI reported that no Blue whales and Northern right whales have been observed or reported. Northern right whales are extremely rarely seen in Icelandic waters, with the last sighting reported in 2018, the first one in a long time.

Habitat effect of the fishery - updates

¹⁵⁶ https://www.reglugerd.is/reglugerdir/eftir-raduneytum/atvinnuvega--og-nyskopunarraduneyti/nr/0456-2017

¹⁵⁷ https://www.hafogvatn.is/static/extras/images/21-atlantichalibut-11206952.pdf

Trawl effort spatial extent

The ICES 2020 Icelandic ecosystem overview report¹⁵⁸ indicates that within the ecoregion, abrasion caused by bottom trawls has been shown to impact fragile three-dimensional biogenic habitats in particular (e.g. sponge aggregations, coral gardens, and coral reefs), with impacts happening mainly in deeper waters (> 200 m). Effects of bottom trawling on soft substrates in shallow waters have been shown to be minor. Other impacts involve overturning boulders, scouring the seabed, and direct removal of and/or damage to epifaunal organisms.

Using vessel monitoring system (VMS) and logbook data ICES estimates that mobile bottom trawls used by commercial fisheries in the 12 m+ vessel category have been deployed over approximately 132,485 km² of the ecoregion in 2018, corresponding to ca. 17.5 % of the ecoregion's spatial extent. A map of spatial distribution of bottom trawl effort is shown below.

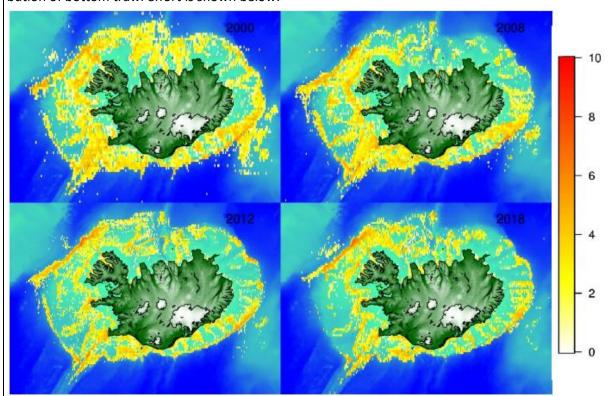


Figure 37. Spatial distribution of bottom-trawl effort (1000 kW hr) based on logbooks from trawl fishery targeting demersal fish, shrimp, and Norway lobster in 2000, 2008, 2012, and 2018.

Bottom trawling closures

Around Iceland, there are several permanent closures for bottom trawl gear, as well as many other seasonal closures for trawl and other gears. Closures act as protection from physical impacts of bottom trawl on habitats. The most recent closures are shown below.

¹⁵⁸ https://www.ices.dk/sites/pub/Publication%20Reports/Advice/2020/2020/EcosystemOverview IcelandicWaters 2020.pdf

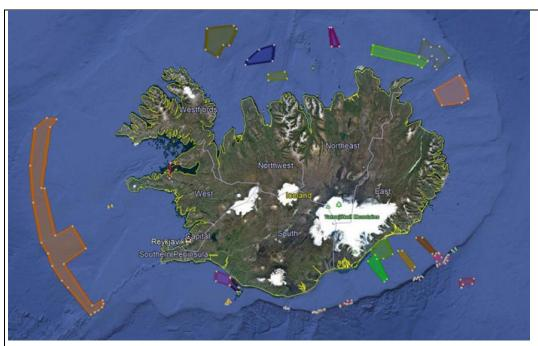


Figure 38. Permanent closures around Iceland. Source: 2020 ICES Icelandic Waters ecoregion – Fisheries overviews¹⁵⁹.

We also show the temporary closures for Nephrops trawl gear which catches a small percentage of redfish.

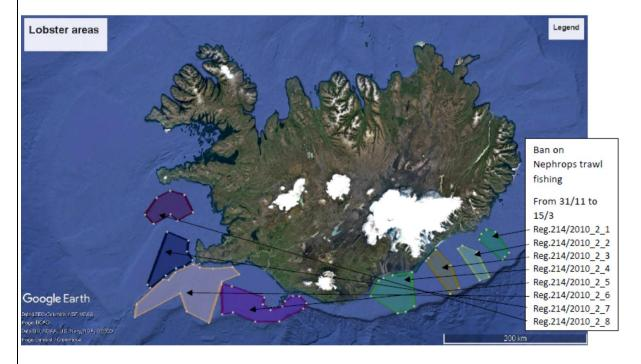


Figure 39. Temporary Nephrops fishing Closures in Icelandic waters as of November 2018.

Habitat mapping

The MFRI communicated that some habitat mapping activities were conducted in 2019 with underwater cameras and corals were registered (report will soon be available). No new closures have been implemented.

¹⁵⁹ https://www.ices.dk/sites/pub/Publication%20Reports/Advice/2020/2020/FisheriesOverview IcelandicWaters 2020.pdf

An overview report for the first years of the habitat mapping project (2009-2012) progress is found here: https://www.hafogvatn.is/static/research/files/1608027337-hv2020-31.pdf . Also, a report on benthic by-catch in the annual groundfish survey 2015-2018 was recently published 160. In this report the authors indicate that in 2015 the Marine and Freshwater Research Institute initiated the process of registering benthos bycatch in the annual autumn groundfish survey. The aim was to start long-term monitoring series of benthos around Iceland that could over time provide information on eventual changes in the benthic ecosystem, on biomass, species distribution and detect invasive species. The benthos is collected from the catch, identified, counted, weighted and registered. Basic information on the distribution, density and diversity of benthos in deep waters are sparse, therefore this information is very important for further research and for advisory activities relating to vulnerable species or ecosystems. Since this project started in Iceland, a total of 6,900-9,990 specimens of benthic animals have been identified annually to about 600 species. Furthermore, over 3000 photos have been taken of vast amount of these species.

The sampling and identification methods of benthos bycatch in the arctic region have been standardized as much as possible. Registering of benthic bycatch is a part of the annual ecosystem survey in the Barents Sea and these are recorded in some extent in other regions of the arctic. A joint effort to increase the recordings of benthos in the arctic was initiated in 2015. Benthic taxonomists in the arctic have participated in various surveys where the benthic bycatch has been recorded. Since 2015, the AVS fund in Iceland has supported the participation of foreign taxonomists in this process during the autumn groundfish survey. The results of these cruises are shown below.

¹⁶⁰ https://www.hafogvatn.is/static/research/files/hv2019-41.pdf

Table 15. Total number of specimens of benthic animals in each division and their number within each subgroup within the divisions in the cruises from 2016 to 2018.

Fylking	Botndýrahópur	A11-2016	A13-2017	A12-2018
Annelida	Liðormar	193	234	299
	Polychaeta	191	232	299
	Echiura	2	2	0
Arthropoda/Crustacea/	Liðdýr / Krabbadýr	436	1728	1701
	Cirripedia	1	50	19
	Amphipoda	98	128	75
	Decapoda	104	1169	1358
	Isopoda	29	111	35
	Pycnogonida	204	275	214
Tunicata	Möttuldýr	71	56	103
Cnidaria	Holdýr	1046	1463	2203
	Actiniaria	284	312	1196
	Antipatharia	3	2	1
	Scleractinia	15	5	13
Mollusca	Lindýr	401	381	368
	Aplachophora	1	0	6
	Bivalvia	77	99	95
	Gastropoda	237	88	194
	Cephalopoda	85	184	70
	Polyplachophora	1	10	1
	Scaphopoda	0	0	2
Platyhelminthes	Flatomar	1	0	0
Nemertea	Ranaormar	0	1	7
Porifera	Svampar	2273	3819	1467
	Desmospongiae	2198	3783	1406
	Hexactinellida	5	9	15
	Calcarea	0	0	1
	ógreint	70	27	45
Sipuncula	Sæbelgir	5	3	5
Priapulida	Bjúgormar	0	1	0
Turbellaria	Iðormar	2	0	0
	Zoantharia	16	145	6
	Alcyoancea	236	333	590
	Pennatulacea	461	612	313
	Hydrozoa	31	54	84
Echinodermata	Skrápdýr	2315	2182	2596
	Asteroidea	495	699	876
	Crinoidea	444	131	218
	Echinoidea	274	281	373
	Holothuroidea	79	111	283
	Ophiuroidea	723	960	846
Hemichordata	Kragaormar	1	0	0
Brachiopoda	Armfætlur	168	96	68
Bryozoa	Mosadýr	11	13	23

Furthermore, from 2016 to 2018, a total of 49 species of corals and fungi were registered that are considered fragile or indicators for fragile ecosystems (see next table). These were stone corals, coral trees, soft corals, sea feathers and sponges. Mixed methods have been used to obtain information on these species and their

distribution, from by-catches in fishing gear to special research with underwater cameras and type forecast models. The presence of a species does not necessarily mean that there is a fragile ecosystem. Density, quantity or biomass must be assessed and often further research is needed to confirm that there are certain ecosystems in a given area.

Table 16. Corals and fungi registered during the MFRI trawl survey between 2016 and 2018.

Viðkvæm vistkerfi - búsvæði	Tegundir skráðar í haustralli
Kaldsjávarkóralrif	Lophelia pertusa (Desmopyllum pertusum)
	Madreproa oculata
	Solenosmilia variabilis
Kóralgarðar	Svartkóralar
	Bathypathes sp.
	Stauropathes arctica
	Hornkóralar-kóraltré
	Acanthogorgia armata
	Acanella arbuscula
	Keratoisis sp.
	Paragorgia arborea Paramuricea sp.
	Radicipes sp.
	Mjúkir kóralar
	Anthomastus sp(p).
	- Heteropolypus sol *
	- Pseudoanthomastus sp.*
	Blómkálskóralar:
	Duva florida
	Drifa glomerata
	Pseudodrifa cf. groenlandicus**
	Gersemia spp.
	Blúndukórall/hydrokórall
	Stylasteridae spp.
	Steinkóralar
	Stephanocyanthus moseleyanus
	Stephanocyanthus nobilis**
	Flabellum alabastrum
	Javania cailleti
Djúpsvampabreiður	Gedoia barreeti
	Geodia macandrewi
	Geodia phlegrai **
	Geodia parva**
	Geodia hentscheli**
	Geodia atlantica
	Stryphynus sp.
	Steletta spp.
	Thenea spp.
	Mycalidae
	Rossellidae
	Pheronema carpenteri Phakellia sp.
	Axinellidae
	Polymastia spp.
Sæfjaðrabreiður	Anthoptilum murray
ae ija orabi e iour	Anthoptilum grandiflorum
	Pennatula phosphorea
	Pennatula grandis/inflata**
	Pennatula aculeata**
	Funiculina quadrangularis
	Haliptheris sp.
	Kophobelemnon sp.
	Protoptilidae sp(p).
	Umbellula encrinus
	Umbellula óþekkt tegund
	Virgulariidae sp(p).

^{*}these species are not on the list but a recent review of Anthomastus species shows that species analyses have been incorrect over time and therefore these species have been added to the list.

Records of sensitive benthic species were used in the project NovasArc – a Nordic project on vulnerable marine ecosystems and anthropogenic activities in arctic and sub - arctic waters (https://novasarc.hafog-vatn.is). In the NovasArc project, distribution forecast maps were prepared for sensitive species off the Faroe

^{**}species of the same genus that were not on the list but are found near Iceland

Islands, eastern Greenland, Iceland and Norway. The forecast maps indicate areas that could be suitable for these species based on available information on known distribution and environmental factors related to them (Buhl - Mortensen et al. 2019)¹⁶¹. These maps were also compared to the footprint of bottom fishing and the collision between them discussed. The project was a collaborative project of the Marine Research Institute with Havstovan in the Faroe Islands and the Institute of Marine Research in Bergen, supported by the Nordic Council of Ministers NORDEN.

The 2019 NovasArc report highlighted through a risk assessment method that within the Icelandic EEZ, overlap between the fishing effort and the optimal predicted habitat was high for several VMEs, including sublittoral sea pen communities (54.8% of their optimal habitat), hard bottom sponge aggregations (51.2%), stylasterid corals (50.5%), cold-water coral reefs (50.4%), soft bottom sponge aggregations (41.6%), and hard bottom gorgonians (42.3%). However, the authors also notes that historical trawl disturbance may have decrease the amount of suitable habitat for these benthic groups.

Also, a paper was published by Burgos et. al (2020) ¹⁶²based on the findings of the Novasarc work. The group that produced this publication has received an additional funding to develop this work further including managemental aspects in 2021.

Hydrothermal vents

The MFRI communicated that a proposal for closure of the hydrothermal vent area in Steinahóll has been submitted to the Ministry of fisheries but no action has yet been taken of their behalf.

Icelandic marine ecosystem updates

The ICES 2020 Icelandic ecosystem overview report¹⁶³ list the key signals within the environment and the ecosystem, which are re-produced here below:

- The variable location of the fronts between the colder and fresher waters of Arctic origin and the
 warmer and more saline waters of Atlantic origin result in variable local conditions, especially on
 the northern part of the shelf. During the last two decades, the Atlantic water mass has been dominating, in contrast to the Arctic domination in the previous three decades.
- Zooplankton biomass on the northern shelf has fluctuated in the past, cycling on a five- to ten-year periodicity, with a period of generally low biomass from the 1960s to the 1990s.
- From the mid-2000s, Atlantic mackerel Scomber scombrus extended its feeding grounds from the Norwegian Sea to Icelandic Waters ecoregion, while the summer feeding grounds of capelin Mallotus villosus moved westwards from the Icelandic Waters into Greenland waters. Norwegian springspawning herring Clupea harengus has, since the early 2000s, reappeared at its traditional feeding grounds east and north of Iceland. These major changes in migration patterns have been linked to prey availability, oceanographic conditions, and stock density.
- Increased temperature in the lower water column on the western and northern part of the Icelandic shelf has resulted in changes in spatial distribution for a number of demersal species. Species like haddock *Melanogrammus aeglefinus*, anglerfish *Lophius piscatorius*, ling *Molva molva*, tusk *Brosme brosme*, dab *Limanda limanda*, and witch *Glyptocephalus cynoglossus* that have previously had Icelandic waters as their northern boundary of distribution and have mainly been recorded in the warm waters south and west of Iceland, are now showing a northward clockwise trend in their distribution

¹⁶¹ http://norden.diva-portal.org/smash/get/diva2:1304079/FULLTEXT02.pdf

https://www.frontiersin.org/articles/10.3389/fmars.2020.00131/full

¹⁶³ https://www.ices.dk/sites/pub/Publication%20Reports/Advice/2020/2020/EcosystemOverview IcelandicWaters 2020.pdf

along the shelf, and in some cases a distributional shift. Warming waters has led to a decline in the stock abundance and distribution of many cold-water species, while the previously rare occurrence of warm-water species in the ecoregion has increased in recent years.

- The stocks of northern shrimp Pandalus borealis collapsed around the year 2000 and the driving factors are thought to be increased predation by gadoids, increasing temperature, and high fishing mortality.
- Improved management measures for most of the major stocks (cod, haddock, saithe, redfish *Sebastes sp.*, herring) have resulted in decreased fishing mortality, close to or at FMSY, and increased SSBs. This has furthermore resulted in decrease in effort and less pressure on the benthic habitats.
- A recruitment failure of sandeel (*Ammodytidae*) was recorded in 2005 and 2006, and, with the exception of the 2007 cohort, recruitment has been at a low level since then. Fish stomach content data suggest that the decline in the sandeel population may even have started as early as around year 2000.
- The abundance of minke whales *Balaenoptera acutorostrata* has decreased on the Icelandic shelf in recent years, following changes in prey distribution. Abundance of other species, in particular fin whales *Balaenoptera physalus* and humpback whales *Megaptera novaeangliae*, have increased over the last 20 to 30 years.
- In recent decades, the breeding success of many seabird species has been poor in south and west Iceland, accompanied by declines in their breeding population sizes. These trends may be influenced by changes in density, composition, and spatial distribution of their main fish prey (i.e. sandeel).

Foodweb considerations

The MRI has studied redfish and its place/relationship in the ecosystem. Extensive studies on the feeding ecology of a large number of demersal fish species, marine mammals and seabirds have shown that capelin is a key prey species in the Icelandic ecoregion ecosystems.

Fishbase reports¹⁶⁴ that golden redfish feed mostly on euphausiids (i.e. krill) in summer; herrings in autumn and winter; capelins, herrings, euphausiids and ctenophores (e.g. comb jellies) in spring. The diet of the smallest fish was dominated by zooplankton with the relative proportion of fish in the diet increasing with size. There are spatial and temporal variations in the diet of redfish¹⁶⁵. Golden redfish are epibenthic-pelagic and are preyed upon by larger fish including Atlantic cod, Atlantic halibut, harbour seals and whales.

Their trophic level is 4.0 ± 0.68 se; based on food items¹⁶⁶.

Aside from the Sturludottir *et. al.* 2018 ¹⁶⁷publication showing that Golden redfish appears to be reasonably well connected to other key fish species as both prey and predator but it does not appear to be a key prey species in the Icelandic marine ecosystem, there are no further updates on this topic.

¹⁶⁴ http://www.fishbase.se/summary/Sebastes-norvegicus.html

¹⁶⁵ https://academic.oup.com/icesims/article/63/9/1682/699283

¹⁶⁶ http://www.fishbase.se/Ecology/FishEcologySummary.php?StockCode=517&GenusName=Sebastes&SpeciesName=norvegicus

¹⁶⁷ https://www.sciencedirect.com/science/article/pii/S0165783618301620

Clause 3.2 - Specific Criteria

Clause 3.2.1 – Information gathering and advice

Supporting Clauses:	3.2.1.1, 3.2.1.2						
Important Note:	Clause 3.2.1.2 is new t	Clause 3.2.1.2 is new to IRFM Standard v2.0 and is scored separately in Appendix 2.					
Clause Guid- ance:	gears' selectivity and commonly caught in t	Information shall be available on fishing gear used in the fishery, including the fishing gears' selectivity and its potential impact on the ecosystem. Stocks of non-target species commonly caught in the fisheries for the stock under consideration may be monitored and their state assessed as appropriate.					
Evidence Rat- ing:	Low	Medium 🔲		High 🗹			
Non-con- formance:	Critical 🗌	Major 🗌	Minor 🗌	None 🗹			

SUMMARY EVIDENCE

Information is available on the legal specification of fishing gear in the Icelandic groundfish fishery. The primary aim of fishing gear regulations is size selectivity with a secondary aim being species selectivity. Gears are regulated in several ways to regulate both size and species selectivity. The MFRI provide advice for 40 fish stocks in Iceland as well as advice for harvest of marine mammal species (e.g. fin whale and common minke whale). Their most recent advice, which include routine monitoring and assessment efforts is available online.

EVIDENCE

Information is available on the legal specification of fishing gear in the Icelandic groundfish fishery. The primary aim of fishing gear regulations is size selectivity with a secondary aim being species selectivity. Gears are regulated in several ways to regulate both size and species selectivity.

Fish size regulations

The minimum reference size for Golden redfish is 33 cm. As discarding is prohibited it is mandatory to land all specimens below these lengths. The minimum reference lengths are used to trigger area closures when catches comprise of 20% or greater of fish below the reference size. Where an area closure has been triggered, it remains closed for a minimum of two weeks and is subject to periodic monitoring. No such closures have triggered for redfish in recent years.

Mesh size regulations.

The mesh size in the codend in the Icelandic trawl fishery was increased from 120 mm to 155 mm in 1977. Since 1998 the minimum codend mesh size allowed is 135 mm¹⁶⁸ ¹⁶⁹, provided that a so-called Polish cover (a net protecting the belly of the fishing net) is not used. In the Nephrops fishery, the use of two large (200 mm) mesh escape panels is mandatory (*Reg. 543/2002 on mesh sizes and trawls for fishing of demersal species, shrimp and nephrops*)¹⁷⁰.

¹⁶⁸ https://www.reglugerd.is/reglugerdir/allar/nr/543-2002

¹⁶⁹ https://www.icefish.is/news101/better-redfish-selectivity-with-four-panel-codend

¹⁷⁰ https://www.reglugerd.is/reglugerdir/allar/nr/543-2002

Mesh size and gear restrictions are mandated to protect both juvenile stocks (trawl mesh size 135 mm with separator panel) and spawners (gill net mesh size 8 inches/203 mm)¹⁷¹. Shrimp (Pandalus) fisheries are associated with by-catches of juvenile finfish species. To minimise such by-catch, the use of sorting grids is mandatory.

Additionally, longliners in Iceland use protective devices to shield baited hooks as gears are shot in order to prevent encounters with seabirds. Fishermen tend to use automatic gas guns and night settings (i.e. haul gear at night minimizing seabird interactions). Night setting of longlines is generally done in the winter period but to a lesser degree in the summer when sunlight can be present all day and night in certain areas of Iceland. Bird hunting and exploitation of wild bird is controlled under Regulation 456 issued in 1994¹⁷².

The MRI routinely conducts selectivity experiments to assess the performance of the main fishing gears and to assess ways in which selectivity might be improved.

T90 trawl net configuration

A study was conducted in the summer of 2017 on the selectivity of redfish, by a team from the Marine Research Institute and the Marine Institute of Memorial University of Newfoundland, joined by skipper Heimir Guðbjörnsson and HB Grandi's fresher trawler *Helga María* to assess the selectivity of a T90 codend on redfish catches. T90 is a regular net that has been turned 90° and along with lines on the codend ensures that the mesh stays open during trawling. The conclusion was that this codend showed a 7.3cm better effectiveness in separating golden redfish than the conventional redfish codend in 135mm diamond mesh. The study also showed that although more small redfish were released from the T90 codend, it was also shown to retain more of the over 33cm reference size redfish. More research was warranted in regards to other fish catches in that specific net configuration¹⁷³. The T90 net is being used by HB Grandi trawl vessels, and apparently by other trawl vessels in Iceland (Ingimundur Ingim, Fleet Manager, HB Grandi, per. comm.). Furthermore, common use of "T90 bottom trawls" (30% lesser net) with pelagic doors (not dragged on the bottom) in Icelandic vessels, has resulted in considerable fuel savings without sacrificing fishing efficiency¹⁷⁴.

Longline gear capture efficiency

A study by the Institute of Marine Research, Norway and the MFRI, on the effects of hook and bait sizes on size selectivity and capture efficiency in Icelandic longline fisheries was also published in 2017¹⁷⁵. The authors looked at the main species caught by longliners in Iceland, cod (*Gadus morhua*), haddock (*Melanogrammus aeglefinus*), tusk (*Brosme brosme*), ling (*Molva molva*) and wolffish (*Anarhichas lupus*). The study showed that increasing hook size lowered capture efficiency for all species, but had only a minor effect on size selectivity. It also demonstrated that hook size and bait size affect the profitability of longline fisheries, in that smaller hooks improve capture efficiency, while larger baits increase catches of large fish and reduce those of undersized fish.

Stocks of non-target species commonly caught in the golden redfish fisheries are monitored and their state assessed as appropriate.

 $[\]frac{171}{\text{http://www.ices.dk/sites/pub/publication%20reports/forms/marine.aspx?rootfolder=/sites/pub/publication+reports/expert+group+report/acom/2011/nwwg&folderctid=0x0120005daf18eb10daa049bbb066544d790785&view=%7B5c7a53f9-446e-486e-93af-841fc20c1773%7D}$

¹⁷² https://www.stjornartidindi.is/Advert.aspx?RecordID=8bd54700-a433-413f-83ed-48cd60438a4b

¹⁷³ https://www.icefish.is/news101/better-redfish-selectivity-with-four-panel-codend

¹⁷⁴ https://www.government.is/topics/business-and-industry/fisheries-in-iceland/fisheries-management/

¹⁷⁵ https://www.sciencedirect.com/science/article/abs/pii/S0165783617300541

A comprehensive list of species is assessed as associated species catch, bycatch and ETP species interacting with the fishery under assessment (including marine mammals and seabirds) in Clause 3.1. *Please refer to the previous clause for an assessment on their status.*

As of 2021, the MFRI provide advice for 45 fish stocks in Iceland¹⁷⁶ plus additional as advice on harvest and management of different marine mammals (e.g. whales harvest, seals management, bycatch of marine mammals and seabirds).

The status of species commonly bycaught or associated with the Golden redfish fishery has been assessed in clause 3.1.

Additional species/stocks monitored by the Directorate of Fisheries

The Directorate of Fisheries monitors catches of a larger suite of species (many of them non-target species) including starry ray/thorny skate, common skate, dogfish, Greenland shark, Porbeagle shark, Atlantic halibut, orange roughy, shagreen ray, etc... Records for over 50 species can be retrieved on their website.¹⁷⁷

1

¹⁷⁶ https://www.hafogvatn.is/en/harvesting-advice

¹⁷⁷ http://www.fiskistofa.is/veidar/aflastada/aflastodulisti/

Clause 3.2.2 – By-catch and discards

Supporting Clauses:	3.2.2.1, 3.2.2.2, 3.2.2.3, 3.2.2.4, 3.2.2.5				
Important	Clause 3.2.2.4 and Cla	use 3.2.2.5 are ne	ew to IRFM Standar	d v2.0 and are scored separately	
Note:	in <u>Appendix 2</u> .				
Clause Guid-	Discarding, including	discarding of cat	ches from non-targ	et commercial stocks, is prohib-	
ance:	ited. Where relevant, appropriate steps shall be taken to avoid, minimize or mitigate encounters with seabirds and marine mammals. Accordingly, non-target catches, including discards, of stocks other than the "stock under consideration" should not threaten these non-target stocks with serious risk of extinction; if serious risks of extinction arise, effective remedial action shall be taken.				
Evidence Rating:	Low 🗌	Medium 🔲		High 🗹	
Non-con- formance:	Critical	Major 🗌	Minor 🗌	None 🗸	

SUMMARY EVIDENCE

According to section 2 of Act no. 57/1996, concerning the treatment of commercial marine stocks, discard of catches (although with minor exceptions) is prohibited. Discarding violations are subject to penalty ranging from ISK 400K to 8M. Non-target catches, including discards, of stocks associated to the Golden redfish fishery do not threaten these non-target stocks with serious risk of extinction or comparable irreversible risks. Most of these stocks are actively managed by the MFRI. Key bycatch risks relate to seabird bycatch in longline gear and gillnets, and marine mammal bycatch in gillnets. There are technical measures/mechanisms in place in Icelandic longliners to mitigate adverse impacts on seabirds. These include the use of acoustic cannons, balloons towed at the end of the vessel to scare-off of diving birds, and night settings to minimise interactions with seabirds. There have been extensive trials with pingers in gillnet gear and research is continuing.

EVIDENCE

Discards

Since 1996, discarding in Icelandic fisheries is prohibited and subject to penalty¹⁷⁸ (400K to 8M ISK).

- ▶ According to section 2 of Act no. 57/1996, concerning the treatment of commercial marine stocks, discard of catches is prohibited
- Minor exceptions:
 - (1) Non-value catches (e.g starfish, jellyfish etc..)
 - (2) Heads and other refuse from working or processing

In a practical sense, if vessels do not have sufficient quota to cover the species they have caught they are required to attain quota through the quota transfer system. Consequently, if vessels do not have sufficient catch quotas for their probable catches they must suspend all fishing activities; this means that under the ITQ system, the discard policy primarily affects the composition of landings and not the aggregate volume¹⁷⁹.

One feature of this ban is that it has some inbuilt flexibility, as any 5% of demersal catches from a fishing trip (called VS catch), irrespective of fish species or size, may be excluded from quota restriction (which means that VS catches are additional to the TAC).

¹⁷⁸ Act concerning the Treatment of Commercial Marine Stocks No. 57-1996: https://www.althingi.is/altext/pdf/131/s/0982.pdf

¹⁷⁹ http://www.nwwac.org/ fileupload/Image/Iceland%20fisheries%20directorate%202007%20presentation%20re%20discards%20to%20EU%20delegation.ppt

Article 9 Regulation no. 698/2012 on fishing for commercial fishing year 2012/2013 states that:

"The master may decide that part of the catch is not calculated on the vessel's catch quota. This authorization is limited to 0.5% of pelagic catch and 5% of other catches by the relevant vessels during the fishing year and is subject to the following conditions:

- a. The catch is kept separately from the other catch of the ship and it is weighed and registered separately.
- b. The catch is sold at auction in an approved auction market for seafood, and its proceeds flow to the Fisheries Fund, cf. law no. 37/1992, with subsequent amendments.
- c. The license is divided into four three-month periods during the fishing year. Unused sources may not be transferred between the periods¹⁸⁰.

On sale of VS catches in public fish markets 20% of the revenue generated is paid to the vessel with the remaining 80% going to a designated research and development fund (the VS fund, under the auspices of the Ministry). A maximum of 20% return on VS catches means that there are limited incentives for fishermen to land such catches. However, having the VS catch provisions within the fisheries management system allows the flexibility for vessels to land small catches which are outside their specific quota, and preventing discard. VS catches of Golden redfish are shown in Table 11.

Associated catches and bycatch

Non-target catches, including discards, of stocks associated to the Golden redfish fishery do not threaten these non-target stocks with serious risk of extinction or comparable irreversible risks. Most of these stocks are actively managed by the MFRI.

Minimising seabirds interactions and bycatch in longline gear

The Directorate of Fisheries require longliners to take all reasonable measures to avoid seabirds taking bait or catch because it is an offence in Iceland to catch a seabird with hooks (Reg. 456, 1994).

There are technical measures/mechanisms in place in Icelandic longliners to mitigate adverse impacts on seabirds. These include the use of acoustic cannons, balloons towed at the end of the vessel to scare-off diving birds, and night settings to minimise interactions with seabirds. Setting longlines at night (between the end of nautical twilight and before nautical dawn) is effective at reducing incidental mortality of seabirds because the majority of vulnerable seabirds are diurnal foragers. The Directorate also highlighted, during the site visits, that laser lights are being used widely as a deterrent.

All of these measures are implemented voluntarily by industry. Currently, there are no regulations in Iceland that direct on the use of explicit bycatch reduction devices/methods within longline fisheries and these are used on a voluntary basis.

Marine mammals bycatch reduction devices trials

Acoustic porpoise deterrents (pingers) were tested for the first time in the Icelandic cod gillnet fishery in April of 2017, but their use showed no reduction in porpoise bycatch, as 7 porpoises got caught in nets with pingers, while 5 porpoises got caught in control nets nearby. Another type of porpoise deterrents (PALs) were tested in the cod gillnet fishery in April of 2018 and like the pingers, showed no reduction in porpoise bycatch as 12 porpoises were caught in nets with the devices, while 11 porpoises got caught in the control nets. Almost all the bycaught porpoises in the PAL sets (eleven out of twelve) were large adult males, while the gender ratio was six males and five females in the control sets. Interestingly, eight of the twelve porpoises caught in the PAL sets were found right by the PAL device, suggesting possible attraction of adult males towards the PAL devices. Further trials with pingers were done in April 2019¹⁸². The MFRI also highlighted

-

¹⁸⁰ http://www.fiskistofa.is/veidar/aflastada/vs-afli/vsafli.jsp

http://www.ices.dk/sites/pub/Publication%20Reports/Expert%20Group%20Report/HAPISG/2019/ICES%20WGBYC%20Report%202019.pdf

¹⁸² https://nammco.no/wp-content/uploads/2019/04/2018-iceland progress report final2.pdf

in 2021, during the remote audit, that they were trying different pinger frequencies and some of them of these appeared to be better than older one tried in previous years.

Regarding gillnet bycatch of seabirds, current annual takes (2016-2019) based on rough MFRI estimates appear to be very limited (i.e. 0.51% and lower) for species including northern fulmar, common guillemot, northern gannet, Atlantic puffin, razorbill, common eider, cormorants and great black backed gull, with the potential exception of common loon, where catch rates were estimated at less than 5%. This has been considered under clause 3.1.

Several of the species listed on the OSPAR list of threatened and declining species are known bycatch species in the Icelandic fishery. These species are leafscale gulper shark, basking shark, porbeagle, spiny dogfish, and common skate. Landings of these species are small or incidental.

Suitable steps are considered to avoid, minimize or mitigate encounters with endangered, threatened and protected species, as appropriate and relevant in the context of the unit of certification. Most of these steps include the ban on direct harvest. For a number of sharks and rays, other marine mammal and seabird species, the take is not considered to be significant and as such, specific steps to mitigate encounters with endangered, threatened and protected species may not strictly be necessary. Detailed information has been provided under clause 3.1, including information on seabirds and marine mammals listed in the Icelandic INH Red list¹⁸³. Please refer to that for further details, including non-conformance details.

Gear loss and marking

There are a number of initiatives and regulations in place to avoid the loss of fishing gear and subsequent ghost fishing of lost and abandoned gear. Where the Fishing Directorate finds and recovers lost or abandoned gear they recover the cost of recovery from the gears' owner. The Coastguard also reports any buoys it feels might represent lost or abandoned fishing gear to the Directorate. All regulations relating to fishing gear may be found in the various Articles of Fisheries Management 2020/2021 Laws and regulations¹⁸⁴. During the November 2018 site visits and the current remote audit in 2021, the directorate confirmed that gear loss (e.g. longlines, gillnets) and as such ghost fishing is not considered an issue in Iceland, in part because of the ITQ system, and that reporting lost gear is compulsory. Another important factor that contributes to low levels of lost fishing gear is the high price of that gear. This means that fishers are careful to avoid losing their gear. In the case of trawls the majority of vessels carry special grapples onboard that allow them to retrieve lost gear even when both towing warps have parted, which is a rare situation. The Icelandic ITQ system allows for a slower paced fishery than would be expected if there was only an overall TAC with all boats fishing against it. The system allows fishers to target their efforts in optimum weather conditions leading to decreased rates of lost fishing gear.

^{183 &}lt;u>https://en.ni.is/node/27837</u>

¹⁸⁴ https://vefbirting.prentmetoddi.is/raduneyti/stjorn fiskveida 2020-21/94/

Clause 3.2.3 – Habitat Considerations

Supporting Clauses:	3.2.3.1, 3.2.3.2, 3.2.3.	3.2, 3.2.3.3, 3.2.3.4				
Important Note:	No changes to Clauses	in IRFM Standard	d v2.0.			
Clause Guid- ance:	area are at risk and h impacts shall be limit action is taken to avo take into account and identified through sci	ighly vulnerable in range related in range related in minimise or mand protect through the thing is and formated in the fishing activition in the second in	to negative impact tive to the full span hitigate such impac n closures significan I methods. Known	r essential habitats in the fishing s of particular fishing gear, such tial range of the habitat or else ts. Management measures must nt continuous stony coral areas, thermal vents shall be protected as significant bottom impact dur-		
Evidence Rat- ing:	Low 🗌	Medium 🔲		High 🗹		
Non-con- formance:	Critical	Major 🗌	Minor 🗌	None 🗸		

SUMMARY EVIDENCE

Fishing with trawls is prohibited in large areas near the coast which serve as spawning and nursery areas. Large areas within the Icelandic EEZ are closed for fishing, either temporarily or permanently. These closures are aimed at protecting juveniles and spawning fish and protecting vulnerable marine ecosystems.

EVIDENCE

Large areas within the Icelandic EEZ are closed for fishing, either temporarily or permanently. There are many large closures for bottom trawl gear around Iceland (please see below). Collectively, these closures are aimed at protecting juveniles and spawning fish and protecting vulnerable marine ecosystems from gear interactions. The large, long and narrow trawl closures in the South West of Iceland were originally designed to protect golden redfish juveniles, and were originally set up in the early 1990s¹⁸⁵. The most recent closures are shown below.

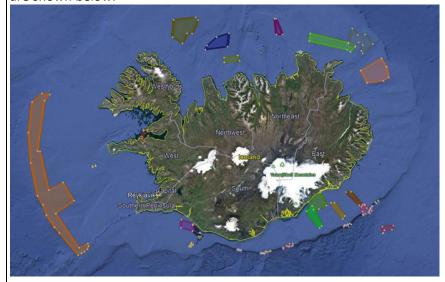


Figure 40. Permanent closures around Iceland. Source: 2020 ICES Icelandic Waters ecoregion – Fisheries overviews¹⁸⁶.

We also show the temporary closures for Nephrops trawl gear which catches a small percentage of redfish.

1

¹⁸⁵ https://www.hafogvatn.is/static/research/files/fjolrit-133pdf

https://www.ices.dk/sites/pub/Publication%20Reports/Advice/2020/2020/FisheriesOverview IcelandicWaters 2020.pdf

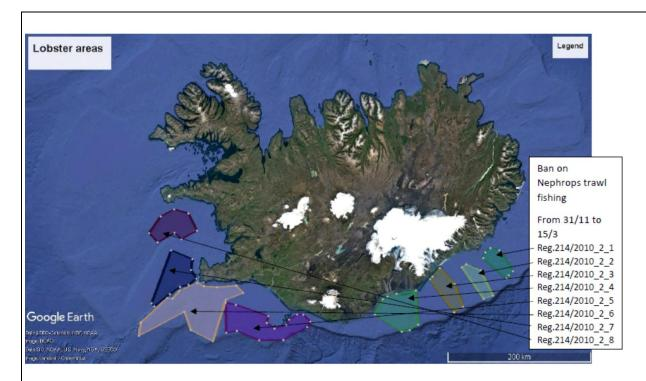


Figure 41. Temporary Nephrops fishing Closures in Icelandic waters as of November 2018.

Furthermore, the use of bottom trawl and pelagic trawl is not permitted inside a 12-mile limit measured from low-water line along the northern coast of Iceland. Similar restrictions are implemented elsewhere based on engine size and size of vessels¹⁸⁷.

Off Northwest and North coast of Iceland, fishing by bottom trawl, midwater trawl and Danish seine is not allowed within 12 miles from a line drawn across the mouth of fjords and bays. Off the East, South and West coast, bottom trawling is permitted according to vessel size and engine power, with larger vessels (over 42 m) not having access within 12 miles, but the smaller vessels (less than 29 m) in some areas up to 4 miles. These openings are both area - and time based¹⁸⁸. The ships are divided into 3 groups depending on their length and power. Group 1 are the largest ships. The green area represents the temporal allowance for fishing. In addition to closures that are permanent or regular, there is a system for protecting juveniles by closing areas temporarily on short notice. These are triggered when finding too much juveniles in catches. The short-term closure monitoring (and issuing of) was transferred to Fiskistofa in the fall of 2020. Regulation regarding the short-term closures was changed in 2020 (from 25% to 50% of juveniles in catches), and the threshold limit was increased for cod and haddock (but not for other species), which led to significant decrease in the number of closures. An updated table as provided by the MFRI is shown below.

Table 17. Short term closures in Iceland for the years 2018-2020.

Year	Species	Number of closures
2018	Cod	90
2018	Saithe	4
2018	Shrimp	2
2018	Haddock	1
2019	Cod	50
2019	Haddock	1

¹⁸⁷ https://www.government.is/news/article/?newsid=e747dac7-fb88-11e7-9423-005056bc4d74

¹⁸⁸ https://www.reglugerd.is/reglugerdir/eftir-raduneytum/domsmalaraduneyti/nr/1154

2020	Cod	9
2020	Haddock	1
2020	Greenland halibut	1

For 2020, two closures were triggered by bottom trawl gear, one by longline and 8 by handline gear.

NovasArc funding

A paper was published by Burgos et. al (2020) ¹⁸⁹based on the findings of the NovasArc work relating to habitat mapping in the Icelandic ecoregion. The group that produced this publication has received an additional funding to develop this work further including managemental aspects in 2021.

Hydrothermal vents

The MFRI communicated that a proposal for closure of the hydrothermal vent area in Steinahóll has been submitted to the Ministry of fisheries but no action has yet been taken of their behalf.

Cold water coral closures

No new coral closures were implemented in Iceland during 2020 aside from the existing 10 closures in the South East coast of Iceland (MFRI, pers, comm. 2021).

-

¹⁸⁹ https://www.frontiersin.org/articles/10.3389/fmars.2020.00131/full

Clause 3.2.4 – Foodweb Considerations

Supporting Clauses:	3.2.4.1					
Important Note:	Old Clause "3.2.4 Considerations" has been split into "3.2.4 Foodweb Considerations" and "3.2.5 Precautionary Considerations" in IRFM Standard v2.0 – Clause 3.2.4 Foodweb Considerations addressed separately here.					
Clause Guid- ance:	If the stock under consideration is a key prey species in the ecosystem, the harvesting policy and management measures shall be directed to avoid severe adverse impacts on dependent predators.					
Evidence Rat- ing:	Low 🗌	Mediu	ım 🗌	High 🗹		
Non-con- formance:	Critical	Major 🗌	Minor 🗌	None 🗸		

SUMMARY EVIDENCE

In the waters to the north and east of Iceland, available information suggests the existence of a simple bottom-up controlled food chain from phytoplankton through *Calanus spp.*, capelin and to cod. Less is known about the structure of the more complex southern part of the ecosystem. Golden redfish appears to be reasonably well connected to other key fish species as both prey and predator but it does not appear to be a key prey species in the Icelandic marine ecosystem, so it is not necessary that harvesting policy and management measures are specifically directed to avoid severe adverse impacts on dependent predators.

The MRI has studied redfish and its place/relationship in the ecosystem. Extensive studies on the feeding ecology of a large number of demersal fish species, marine mammals and seabirds have shown that capelin is a key prey species in the Icelandic ecoregion ecosystems.

Fishbase reports¹⁹⁰ that golden redfish feed mostly on euphausiids (i.e. krill) in summer; herrings in autumn and winter; capelins, herrings, euphausiids and ctenophores (e.g. comb jellies) in spring. The diet of the smallest fish was dominated by zooplankton with the relative proportion of fish in the diet increasing with size. There are spatial and temporal variations in the diet of redfish¹⁹¹. Golden redfish are epibenthic-pelagic and are preyed upon by larger fish including Atlantic cod, Atlantic halibut, harbour seals and whales.

Their trophic level is 4.0 ± 0.68 se; based on food items¹⁹².

Aside from the Sturludottir *et. al.* 2018 ¹⁹³ publication showing that Golden redfish appears to be reasonably well connected to other key fish species as both prey and predator but it does not appear to be a key prey species in the Icelandic marine ecosystem, there are no further updates on this topic.

-

¹⁹⁰ http://www.fishbase.se/summary/Sebastes-norvegicus.html

¹⁹¹ https://academic.oup.com/icesims/article/63/9/1682/699283

¹⁹² http://www.fishbase.se/Ecology/FishEcologySummary.php?StockCode=517&GenusName=Sebastes&SpeciesName=norvegicus

¹⁹³ https://www.sciencedirect.com/science/article/pii/S0165783618301620

Clause 3.2.5 – Precautionary Considerations

Clause 5.2.5 Freca	The state of the s	113			
Supporting Clauses:	3.2.5.1				
Important Note:	Old Clause "3.2.4 Considerations" has been split into "3.2.4 Foodweb Considerations" and "3.2.5 Precautionary Considerations" in IRFM Standard v2.0 – Clause 3.2.5 Precautionary Considerations addressed separately here. Clause 3.2.5.1: Text added (Bold) in IRFM Standard v2.0: "Management plans shall be developed and implemented in a timely fashion for avoiding, minimizing or mitigating any ecosystem issues properly identified. These shall be based on risk analysis and scientific advice, consistent with the precautionary approach, as being of serious concern in the fishery in question."				
	Clause 3.2.5.1 (minor change) – consistency with precautionary approach specifically addressed below.				
Clause Guidance:	Management plans shall be developed and implemented in a timely fashion for avoiding, minimizing or mitigating any ecosystem issues properly identified. These shall be based on risk analysis and scientific advice, consistent with the precautionary approach, as being of serious concern in the fishery in question.				
Evidence Rating:	Low 🗌	Mediu	m 🔲	High √	
Non-conform- ance:	Critical	Major 🗌	Minor 🗌	None 🗹	
SUMMARY EVIDENCE Measures to minimize or mitigate ecosystem issues identified include technical measures such as the use of night settings, trailing balloons, scare lines and weighted lines in longline fisheries, the trial of bycatch reduction devices in gillnet fisheries, the use of flying doors and rock hoppers on bottom trawlers, and real time, temporary and permanent areal closures, and, where appropriate, the specific consideration of predation in some stock assessments as is the case in the assessment of capelin which considers the codcapelin predator-prey relationship.					
EVIDENCE					
Icelandic government policy aims to protect vulnerable marine ecosystems from significant adverse impact from bottom contacting gear and legislation exists to provide for the prohibition of fishing activities with bottom-contacting gear in areas where vulnerable ecosystems occur. MFRI Advice includes a specific section on the ecosystem impacts of Icelandic fisheries ¹⁹⁴ . The document identifies the major regional pressures for the ecoregion (Figure below).					

¹⁹⁴ https://www.ices.dk/sites/pub/Publication%20Reports/Advice/2020/2020/EcosystemOverview IcelandicWaters 2020.pdf

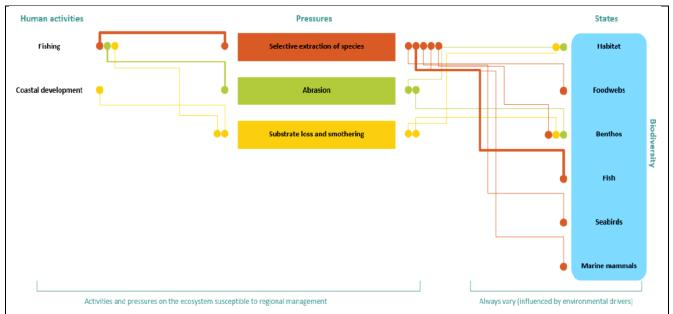


Figure 42. Icelandic Waters ecoregion overview with the major regional pressures, human activities, and state of the ecosystem components. The width of lines indicates the relative importance of individual links (the scaled strength of pressures should be understood as a relevant strength between the human activities listed and not as an assessment of the actual pressure on the ecosystem).

Measures to minimize or mitigate ecosystem issues identified include technical measures such as the use of night settings, trailing balloons, scare lines and weighted lines in longline fisheries, the trial of bycatch reduction devices in gillnet fisheries, the use of flying pelagic doors¹⁹⁵ and rock hoppers on bottom trawlers, and real time, temporary and permanent areal closures (see clause 3.2.3.1 for details), and, where appropriate, the specific consideration of predation in some stock assessments as is the case in the assessment of capelin which considers the cod-capelin predator-prey relationship.

In 2014, Iceland has adopted a Fisheries Management Plan for Icelandic golden redfish which summarizes the measure in place relevant to ecosystem effects¹⁹⁶.

The fisheries are managed by a catch quota system. The annual quota is allocated to individual vessels or vessel groups so that the sum of quotas for individual vessels and vessel groups equals the TAC according to the HCR. Within the system there are various measures to make the fisheries economically viable, together with measures to coordinate catch composition and the TAC and to reduce discard, which is prohibited by law. The use of bottom trawl and pelagic trawl is not permitted inside 12 nm along the northern coast of Iceland. Similar restrictions are implemented elsewhere based on engine size and size of vessels. In many areas special rules regarding fishing gear apply such as mandatory use of a sorting grid when fishing for shrimp to avoid juveniles and small fish or bycatch grids when fishing for pelagic species in certain areas. Overall, these management measures are designed to ensure the Icelandic marine ecosystem remains healthy and productive and to allow for the future conservation and sustainable harvest of fish stocks (see Redfish FMP for further details).

¹⁹⁵ https://www.government.is/topics/business-and-industry/fisheries-in-iceland/fisheries-management/

¹⁹⁶ https://www.government.is/news/article/?newsid=e747dac7-fb88-11e7-9423-005056bc4d74

8 Performance specific to agreed corrective action plans

During the 4th surveillance¹⁹⁷ and re-assessment¹⁹⁸ audit of this fishery in 2019 (of the first certification cycle), all clauses but one was found to be in full conformance. In this respect, one minor non-conformance was identified against clause 2.3.2.4 of the IRFM Standard (V2), relating to the appropriate recording of marine mammal and seabird bycatch data in fishing logbooks. Progress against the NCs for this 1st Surveillance is shown below. No new non-conformances were identified during the 1st Surveillance.

Non-conformance	1 (of 1)				
Clause:	2.3.2.4. Catch amounts by species and fishing area shall be estimated and continually recorded in				
	fishing logbooks on-board the fishing vessels				
Non-	Minor Non-conformance				
conformance					
level:					
Non-	Although required by legislation, there is evidence of extensive non-reporting/under-reporting of sea-				
conformance:	birds and marine mammals bycatch such that the Assessment Team cannot be confident that catch				
	amounts by species and fishing area (of marine mammals and seabirds) are estimated and continually recorded in fishing logbooks.				
Rationale:	The recording of marine mammals and seabirds by number and species is required by Icelandic regu-				
	lation ¹⁹⁹ . Despite the implementation of new mandatory logbook reporting procedures for seabird and marine mammal bycatch, available evidence suggests that far fewer incidences of seabird and marine mammal bycatch are reported via the electronic logbook system than would be expected given the levels reported by onboard observers. This suggests significant levels of under-reporting and/or non-reporting of seabird and marine mammal bycatch. Examples of available evidence to support this conclusion include the findings of Pallson <i>et al.</i> 2015 ²⁰⁰ and the March 2018 MFRI report titled: "Bycatch of Seabirds and Marine Mammals in lumpsucker gillnets 2014-2017".				
	Pallson <i>et al.</i> 2015 highlighted the fact that their bycatch estimates were based on limited data that needed to be increased and improved with a functioning reporting system for the fishery and better follow up.				
	The MFRI 2018 report found that although reported bycatch in E-logbooks by the fleet has increased (suggesting better compliance with reporting requirements) the overall bycatch rates are still much lower than observed in the trips by inspectors. Overall, the marine mammal and seabird bycatch rate during inspector trips was around four times higher than reported by the fleet in 2017 ²⁰¹ .				
	Furthermore according to a 2017 presentation to NAMMCO's Working group on bycatch of marine mammals; "logbooks have unfortunately proven unreliable" and "bycatch of birds and marine mammals is 18x higher when observer is present vs logbook records".				
	While much of the evidence related to non-compliance with reporting requirements may relate to the lumpsucker fishery, this fishery is still part of the management system under review and in addition there is insufficient evidence to show that compliance in the fisheries under assessment here is better.				

¹⁹⁷ https://www.responsiblefisheries.is/media/1/form-9h-irf-icelandic-golden-redfish-4th-surveillance-2018final.pdf

https://www.responsiblefisheries.is/media/1/form-9e-irf-icelandic-redfish-re-assessment-final-certification-report-july-2019.pdf

https://www.reglugerd.is/reglugerdir/eftir-raduneytum/sjavarutvegsraduneyti/nr/18967

²⁰⁰ https://www.hafogvatn.is/static/research/files/fjolrit-178.pdf

 $[\]frac{201}{\text{https://www.hafogvatn.is/static/files/skjol/techreport-bycatch-of-birds-and-marine-mammals-lumpsucker-en-final-draft.pdf}}$

Corrective Action Plan

In accordance with rules of the IRF Programme, the Client is required to submit a Corrective Action Plan (CAP) within 28 days.

The Client submitted the following CAP in February 2019



To whom it may concern

Atvinnuvega-og nýsköpunarráðuneytið

Ministry of Industries and Innovation

Skúlagötu 4 101 Reykjavík Iceland tel.:+ (354) 545 9700 postur@anr.is anr.is

Reykjavík February 15, 2019 Reference: ANR18030330/11.02.09

The Icelandic fisheries management system is based on responsible conservation and sustainable use of living marine resources and an integral part of the system is to manage ecosystem effects of fishing, including bycatches of commercial and non-commercial species. All management decisions are taken based on the best available science.

Effective control and enforcement is a pivotal element of a responsible fisheries management system. The Directorate of Fisheries monitors fisheries to ensure that rules are being followed. Real-time status of landings is delivered to a live database through a synchronized weight control system at all landing ports. The Directorate also carries out surveillance and inspections of the fishing operations, landing of catches and processing plants in close collaboration with the Icelandic Coast Guard, the Food and Veterinary Authority as well as accredited municipal harbor officials responsible for proper recording of the weight of the landed catch.

Icelandic law explicitly prohibits discards of commercial species, i.e. bycatches of unwanted species or undersized fish. There are certain flexibility options and incentives for compliance incorporated into the system, to make it function well in practice.

Incidental catch of non-commercial species such as seabirds and marine mammals is

Incidental catch of non-commercial species such as seabirds and marine mammals is monitored by mandatory recordings in electronic logbooks. These measures are meant to maintain the delicate balance between effective harvesting and good environmental health to support sustainable fisheries.

The Marine and Freshwater Institute in Iceland issues reports on incidental bycatches of non-commercial species. One issue that is currently being addressed as a result of the recommendations of these reports is the need for further measures to encourage the reporting of these catches in logbooks to prevent the transition from paper-logbooks to electronic reporting from resulting in lower levels of reporting. According to the reports from the MFRI, bycatch of marine mammals and seabirds are most frequent in gillnet fisheries.

The Minister of Fisheries recently received a response to his request to the Committee for consultation on responsible management of living marine resources regarding addressing

non-commercial bycatches. On the basis of the conclusions of this committee, work has commenced to improve data recording, data availability and reliability and explore certain management measures to reduce bycatch of these species.

The committee comprises individuals from main stakeholder organizations in the fishing industry as well as the Marine and Freshwater Research Institute and the Ministry of Fisheries.

The Ministry will be working with the MFRI, the Directorate and the fishing industry in the next months with the aim of acquiring accurate and more detailed information on frequency of non-commercial bycatches, by fishing-gear, area and time. This information is essential for the MFRI as basis for recommendation on management actions to address any significant adverse impacts of fisheries on these species in question and the ecosystem health in general. These actions could include time and area closures and fishing gear amendments.

On behalf of the Minister of Fisheries and Agriculture



Further to the corrective action letter provided, the client also clarified that the Committee has recommended the following to the Ministry of Industries and Innovation:

- 1) Improvement of information collection and monitoring activities to gather reliable seabird and marine mammal bycatch information from vessel e-logbooks (and directly addressing the non-conformance) through technology development (e.g. mobile app in development by the Directorate), a species identification training program for fishermen and observers, and a general improvement in the quality of bycatch data (i.e. narrower confidence limits) and depth of information recorded (e.g. catch information on area, time, depth etc.) to help design mitigation measures that will result in appropriate industry acceptance and buy in;
- 2) Measures to reduce bycatch (e.g. potential spatial/temporal closures at sensitive times such as around seal pupping or bird breeding season); and
- 3) US Marine Mammal Protection Act importing requirements collectively dealt with through improvements in the previous two points (i.e. information gathering and management measures).

Accordingly, the Ministry is now considering further action with a view to determine what arrangements are realistically achievable and by when, potentially resulting in the following corrective action timelines:

Year 1: Ongoing work to further refine the actions identified above in terms of specific deliverables with their accompanying timeline;

Year 2: Initiate deliverable x, y, z identified in Year 1;

	Year 3: Fully implement and report on progress; Year 4: Continued implementation and reporting.						
Assessment Team CAP response	The Assessment Team has accepted the Corrective Action Plan provided by the Client for the fishery under assessment.						
Progress at 1 st Surveillance (2021)	During the 2021 remote audit, Fiskistofa confirmed that starting in September 2020 smaller Icelandic vessels (including gillnetters that are responsible for most of the recognised by-catch of marine mammals and seabirds) are now required to log their catches in an app (essentially a e-logbook) which contains information on catch and bycatch, including that of marine mammals and seabirds. This follows regulation 298/2020 ²⁰² . The App was designed and trialled between 2018 and 2020. The App also called Afladagbókina or catch diary ²⁰³ ²⁰⁴ automatically records the location of the boat during fishing and the captains then records the catch, its condition and by-catch, in a very simple way. The app replaces paper logbooks in the small boat sector, with an electronic catch recording system. It is expected that this app will make the recording of bycatch easier for the fleet. Additionally, the MFRI has provided the latest (available) reported bycatch from the fishing fleet by gear. They report that (as somewhat expected) logbook records were generally much lower than the estimated bycatch. As an example, the total bycatch of reported harbour porpoises in the gillnet fishery over the 4 years was 171 porpoises while the total observed by inspectors and in the MFRI cod gillnet survey (3.7% of total effort) was 119 porpoises (yearly). Bycatch of marine mammals and seabirds by gear type in 2016-2019 as reported by the fishing fleet. Source MFRI, January 2021. Cod and Greenland halibut gillnets						
	Species	2016	2017	2018	2019	Total	
	Harbour porpoise	52	45	48	26	171	
	White beaked dolphin	1	0	0	1	2	
	Harbour seal	11	12	7	8	38	
	Grey seal	4	1	1	1	7	
	Harp seal	2	0	0	0	2	
	Ringed seal	0	0	0	1	1	
	Humpback whale	1	0	0	0	1	
	Northern bottlenose whale	0	0	1	0	1	
	Risso's dolphin	0	0	7	0	7	
	Total marine mammals	71	58	64	37	230	

https://www.reglugerd.is/reglugerdir/eftir-raduneytum/atvinnuvega--og-nyskopunarraduneyti/nr/21887
 http://www.fiskistofa.is/umfiskistofu/frettir/afladagbokin-smaforrit-fyrir-rafraena-skraningu-afla

²⁰⁴ https://www.mbl.is/200milur/frettir/2020/08/31/oll aflaskraning rafraen fra og med morgundeginum/

	Common guillemot		32	40	35	38	145	
	Northern fulmar		0	2	0	0	2	
	Brünnich's guillemot		0	0	0	3	3	
	Black guillemot		0	2	0	26	28	
	Cormorants		0	1	2	4	7	
	Total seabirds		32	45	37	71	185	
	Demersal longline							
	Species		2016	2017	2018	2019	Total	
	Northern fulmar		61	303	539	195	1098	
	Northern gannet		0	27	3	0	30	
	Seagull species		25	8	3	0	36	
	Total seabirds		86	338	545	195	1164	
	Demersal otter trawl							
	Species	2016	2017	2018	2019	То	tal	
	Harbour seal	0	0	3	1	4		
	Unidentified dolphin	0	0	1	0	1		-
	Total marine mammals	0	0	4	1	5		-
	Northern gannet	0	0	0	3	3		-
	Total seabirds	0	0	0	3	3		-
								J
	·						-	se data collection from the
	(small boat) fleet. Furth	er prog	gress Wi	п ве т	easure	u at ead	in subs	equent surveillance.
Assessment						-	-	sufficient to meet the origi-
Team	=	ear 1 a	nd 2. Tl	ne non-	conforn	nance r	emains	open and on track towards
Determination on	appropriate closure.							

Recommendations

have been carried out.

1st Surveillance (2021) Corrective

Evidence

The Assessment Team has also issued a number of formal Recommendations for the Client Group to consider.

Recommendation #1 (relating to clause 1.1.9.2). The Assessment Team recommends that the golden redfish FMP should specify that if SSB falls below Blim, additional management action should be taken, depending on the conditions prevailing, with the objective of bringing the stock back to more sustainable levels, above the Blim threshold, within an appropriate timeframe, given that the Icelandic government is in the position

The 2nd surveillance activities will review evidence that the corrective actions highlighted above

to take action as and if needed. This is aligned to and mirrors the ICES recommendation that a safety rule should be added (to the FMP) should SSB falls well below Blim (ICES 2014 Golden Redfish Special Request).

Recommendation #2 (relating to clause 1.5.4). The Assessment Team recommends that the Faroes catches of golden redfish be taken more formally into account through a formal catch sharing agreement, as it currently exist between Iceland and Greenland, or equivalent, and *evaluated* through simulations as part of the next golden redfish benchmark evaluation.

Recommendation #3 (relating to clause 1.5.8). The Assessment Team recommends that the issue of yearly TAC overshooting (due to flexibility measures and other allowances in Iceland) is formally addressed at, and accounted for at the next management plan revision, and that the harvest control rule is evaluated through simulation by addressing the implementation bias (resulting in TAC overshooting) in the order of magnitude experienced in recent years.

Recommendation #4 (relating to clause 3.1.1 and 3.1.2)

Several fisheries management plans (e.g. those for cod, haddock, saithe and redfish) state that it is the policy of the Icelandic government to protect vulnerable marine ecosystems (VMEs). VMEs of particular importance within Iceland include cold water coral communities and hydrothermal vent areas, but also deep sea sponge aggregations (a threatened and declining habitat, according to OSPAR²⁰⁵) and sea-pen fields²⁰⁶. Currently, there are explicit conservation measures for cold water corals and hydrothermal vents (i.e. area closures) but nothing explicit for either deep sea sponge aggregations or sea pen fields. The assessment team recommends that more formal conservation plans/measures are formulated for these VMEs.

It is noted that the issues highlighted in these recommendations will be reviewed in subsequent surveillance audits, and that some of these have the potential to develop into non-conformances if the issues persist or worsen.

²⁰⁵ http://www.ices.dk/sites/pub/Publication%20Reports/Advice/2017/2017/Ecosystem_overview-Icelandic_Waters_ecoregion.pdf
206 https://novasarc.hafogvatn.is/project/

9 Unclosed, new non-conformances and new corrective action plans

There are no new non-conformances or corrective actions assigned as part of this audit.

10 Future Surveillance Actions

Future surveillance actions are detailed below.

Table 18. Key future surveillance actions.

Clause No.	Surveillance Action
2.3.2.4	The 2 nd surveillance activities will review evidence that the corrective actions are being carried out in a timely manner. This will consist of up to date information on the im-
	plementation of the new App/catch diary deployed in September 2020 in the small boat sector, and bycatch data recorded in such system.

11 Client signed acceptance of the action plan

Not applicable, but see Section 8 for the existing action plans.

Recommendation and Determination

The assessment team recommends that the management system of the applicant fishery, the Icelandic Golden redfish (Sebastes norvegicus) commercial fishery under state management by the Icelandic Ministry of Industries and Innovation, fished directly by demersal trawl (principal gear), long-line, gill net, Danish seine net, and hook and line by small vessel gear, and indirectly with Nephrops trawls, shrimp trawls, pelagic trawls and purse seines within Iceland's 200 nautical miles Exclusive Economic Zone (EEZ), is granted continued certification.

Accordingly, continued certification is granted.

References

Reference	Web Link
ABCBIRDS. 2015. In-Depth Analyses of Seabird Bycatch in Individual Marine Stewardship Council Fisheries. American Bird Conservancy.	https://abcbirds.org/wp-content/up- loads/2015/05/ABC Analysis of MSC Certifica- tion on Seabird Bycatch Pt 2 Fishery Anal- yses.pdf
ACAP (2017) ACAP Review and Best Practice Advice for Reducing the Impact of Pelagic Longline Fisheries on Seabirds. In: ACAP - Tenth Meeting of the Advisory Committee. ACAP, Wellington, New Zealand.	https://acap.aq/en/bycatch-mitigation/mitigation-advice/3242-acap-2017-review-and-best-practice-advice-for-reducing-the-impact-of-pelagic-longline-fisheries-on-seabirds/file
Agnarsson, S., and Arnason, R. 2003. The Role of the Fishing Industry in the Icelandic Economy. A historical Examination. WR:03. Institute of Economic Studies.	http://www.ioes.hi.is/sites/hhi.hi.is/files/W-se-ries/2003/w0307.pdf
Agnarsson, S., Matthiasson, T., & Giry, F. (2016). Consolidation and distribution of quota holdings in the Icelandic fisheries. Marine Policy, 72, 263–270. doi:10.1016/j.marpol.2016.04.037	https://www.sciencedirect.com/science/arti- cle/pii/S0308597X16302238
Althingi. 1996. Act 1996 nr. 57 on the conduct of marine fish stocks. Accessed 21 March 2021.	http://www.althingi.is/lagas/148a/2015112.html
Althingi. 1996. Act 1996 nr. 57 on the conduct of marine fish stocks. Accessed 21 March 2021. Althingi. 2017. Act amending the Act on Access to	https://www.althingi.is/lagas/nuna/1996057.html
Marine Stocks and the Act on the Directorate of Fisheries (monitoring of weighing license holders). Accessed 21 March 2021.	https://www.althingi.is/altext/stjt/2017.048.html
Althingi. 2018. Act on fishing in Iceland's exclusive fishing zone 1997 no. May 26. Icelandic law, 20 January 2019. Issue 149a	https://www.althingi.is/lagas/nuna/1997079.html
Althingi. Act 2015 nr. 112 on Marine Research Institute, research and advisory body for sea and water. Accessed 21 March 2021.	https://www.althingi.is/lagas/nuna/2015112.html
Althingi. Act Concerning the Treatment of Commercial Marine Stocks (Act No. 57 1996). Ministry of Business and Innovation. Accessed 24 January 2021.	https://www.althingi.is/lagas/149a/1996057.html
Althingi. Act concerning the Treatment of Commercial Marine Stocks No. 57-1996.	https://www.althingi.is/altext/pdf/131/s/0982.pdf
Althingi. Act on a Special Fee for Illegal Marine Catch (1992 nr. 37). Ministry of Business and Innovation. Accessed 24 January 2021.	https://www.althingi.is/lagas/149a/1992037.html
Althingi. Act on the Directorate of Fisheries (1992 no. 36). Ministry of Business and Innovation. Accessed 21 March 2021.	https://www.althingi.is/lagas/149a/1992036.html
Anita Gilles, Thorvaldur Gunnlaugsson, Bjarni Mik- kelsen, Daniel G. Pike, Gísli A. Víkingsson. Harbour porpoise Phocoena summer abundance in	http://www.hafro.is/Bokasafn/Greinar/sc_18- AESP11.pdf

Isolandia and Farages waters, based an aerial sur	
Icelandic and Faroese waters, based on aerial sur-	
veys in 2007 and 2010. NAMMCO SC/18/AESP/11	
ASCOBANS. 2009. OSPAR Background Document	
<u> </u>	https://www.ascobans.org/en/document/ospar-
for Harbour porpoise Phocoena. Agreement on the	background-document-harbour-porpoise-pho-
Conservation of Small Cetaceans of the Baltic,	coena-phocoena
North East Atlantic, Irish and North Seas.	
BirdLife International 2018. Alca torda. The IUCN	https://www.iucnredlist.org/spe-
Red List of Threatened Species 2018:	cies/22694852/131932615#population
e.T22694852A131932615.	
BirdLife International 2018. Gavia immer. The IUCN	
Red List of Threatened Species 2018:	https://www.iucnredlist.org/spe-
e.T22697842A132607418. http://dx.doi.org/10.23	cies/22697842/132607418#conservation-actions
05/IUCN.UK.2018-	
2.RLTS.T22697842A132607418.en	
BirdLife International. 2018. Gavia immer. The	
IUCN Red List of Threatened Species 2018:	https://www.iucnredlist.org/spe-
e.T22697842A132607418.	cies/22697842/132607418#population
Bowen, D. 2016. Halichoerus grypus. The IUCN Red	
List of Threatened Species 2016:	https://www.iucnredlist.org/spe-
e.T9660A45226042. http://dx.doi.org/10.2305/IUC	cies/9660/45226042
N.UK.2016-1.RLTS.T9660A45226042.en	
Braulik, G., Minton , G., Amano, M. & Bjørge, A.	
2020. Phocoena. The IUCN Red List of Threatened	https://www.iucnredlist.org/spe-
Species 2020: e.T17027A50369903.	cies/17027/50369903
Buhl-Mortensen L., Burgos J. M., Steingrund	
P.,Buhl-Mortensen P., Ólafsdóttir S. H. and Rag-	
narsson S. A. 2019. Vulnerable marine ecosystems	
(VMEs) Coral and sponge VMEs in Arctic and sub-	
Arctic waters - Distribution and threats. TemaNord	
2019:519 ISSN 0908-6692	http://norden.diva-por-
http://dx.doi.org/10.6027/TN2019-519	tal.org/smash/get/diva2:1304079/FULLTEXT02.pdf
Burgos JM, Buhl-Mortensen L, Buhl-Mortensen P,	tal.org/sinash/get/diva2.13040/3/10LETEXT02.pdf
Ólafsdóttir SH, Steingrund P, Ragnarsson SÁ and	
Skagseth Ø (2020) Predicting the Distribution of In-	
dicator Taxa of Vulnerable Marine Ecosystems in	
the Arctic and Sub-arctic Waters of the Nordic	
Seas. Front. Mar. Sci. 7:131. doi:	https://www.frontiersin.org/arti-
10.3389/fmars.2020.00131	cles/10.3389/fmars.2020.00131/full
Collette, B., Fernandes, P. & Heessen, H. 2015. An-	CIES/ 10.3303/ IIIIai 3.2020.00131/ IUII
arhichas minor. The IUCN Red List of Threatened	https://www.iucnredlist.org/spe-
	cies/18263655/44739959#population
Species 2015: e.T18263655A44739959.	harman Harman and a constitution of the consti
ECOLEX. 2019. Fisheries Management Act, 1990.	https://www.ecolex.org/details/legislation/fisher-
Accessed 24 January 2021.	ies-management-act-1990-lex-faoc003455/
Ellis, J., Farrell, E., Jung, A., McCully, S., Sims, D. &	https://www.iucnredlist.org/spe-
Soldo, A. 2015. Lamna nasus. The IUCN Red List of	cies/11200/48916453#geographic-range
Threatened Species 2015: e.T11200A48916453.	s.co, alloo, roolo roongeograpine range
FAO. 2019. Sebastus marinus. Fisheries and Aqua-	
culture Department. Food and Agricultural Organi-	http://www.fao.org/fishery/species/3324/en
zation of the United Nations.	

	-
Fisheries Management 2018/2019 Laws and regulations. Sjórn fiskveiða 2018/2019 Lög og reglugerðir.	http://vefbirting.oddi.is/raduneyti/fiskveidar2018/
Fiskistofa 2017. Annual Report, 2017, maritime surveillance chapter.	http://www.fiskistofa.is/umfiskistofu/arsskyrsla- 2013/eftirlit-a-sjo/
Fiskistofa 2020. Ice percentage in May to August. Accessed 24 March 2021.	http://www.fiskistofa.is/umfiskistofu/frettir/hlut-fall-kaelimidils-mai-til-agust
Fiskistofa. 2005. Reglugerð Nr. 30/2005 on spawning closures. Accessed 21 March 2021.	http://www.fiskistofa.is/media/veidis- vaedi/Hrygningarstopp 2.pdf
Fiskistofa. 2019. Catch composition for bottom trawling and longline fishing vessels to detect discards. Accessed 24 March 2021	http://www.fiskistofa.is/umfiskistofu/fret- tir/aflasamsetning-a-botnvorpu-og-dragnotarvei- dum
Fiskistofa. 2020 Fiskistofa Annual Report, 2020. Maritime surveillance chapter. Directorate of Fisheries	http://www.fiskistofa.is/media/arsskyrslur/Ars- skyrsla_Fiskistofu_2020.pdf
Fiskistofa. 2020. About Fisheries Management. Accessed 21 March 2020.	http://www.fiskistofa.is/fiskveidistjorn/stjornfis- kveida/#Krokaaflamarksbatar
Fiskistofa. 2020. About the Directorate of Fisheries. Accessed 21 March 2020.	http://www.fiskistofa.is/umfiskistofu/
Fiskistofa. 2020. About the Directorate. Accessed 14 January 2020.	http://www.fiskistofa.is/english/about-the-directorate/
Fiskistofa. 2020. Catch composition in cod nets and bottom trawls to detect discards. Accessed 24 March 2021	http://www.fiskistofa.is/umfiskistofu/fret- tir/aflasamsetning-i-thorskanetum-og-botnvorpu
Fiskistofa. 2020. Catch logbook - App for electronic catch registration. Accessed 24 March 2021.	http://www.fiskistofa.is/umfiskistofu/fret- tir/afladagbokin-smaforrit-fyrir-rafraena-skran- ingu-afla
Fiskistofa. 2021. About Fisheries Management. Accessed 21 March 2021.	http://www.fiskistofa.is/fiskveidistjorn/stjornfis- kveida/#Sveigjanleiki i aflamarkskerfinu
Fiskistofa. 2021. Allocation of catch quotas for the fishing year 2020/2021. Accessed 21 March 2021.	http://www.fiskistofa.is/veidar/aflaheimildir/uth- lutadaflamark/
Fiskistofa. 2021. Catch and quota status by fish species. Accessed 14 January 2021.	http://www.fiskistofa.is/english/quotas-and- catches/quota-status-and-catches-of-species-by- vessel/
Fiskistofa. 2021. Catches of all species. Accessed 14 January 2021.	http://www.fiskistofa.is/veidar/aflaupplys-ingar/afliallartegundir/
Fiskistofa. 2021. Closures. Accessed 21 March 2021.	http://www.fiskistofa.is/fiskveidistjorn/veidibann
Fiskistofa. 2021. Cod equivalents. Accessed 14 January 2021.	http://www.fiskistofa.is/fiskveidistjorn/stjornfiskveida/thorskigildisstudlar/
Fiskistofa. 2021. Fisheries Control Division. Accessed 21 March 2021.	http://www.fiskistofa.is/um- fiskistofu/starfsemi/veidieftirlitssvid/
Fiskistofa. 2021. Fisheries Management. Accessed 21 March 2021.	http://www.fiskistofa.is/fiskveidistjorn/
Fiskistofa. 2021. Gutting factor. Accessed 14 January 2021.	http://www.fiskistofa.is/fiskveidistjorn/stjornfis- kveida/slaegingarstudlar/
Fiskistofa. 2021. Overview of VS catches by species. Accessed 14 January 2021.	http://www.fiskistofa.is/veidar/aflastada/vs-afli/vsafli.jsp

Fiskistofa. 2021. Regulatory Closures. Accessed 21	http://www.fiskistofa.is/fiskvei-
March 2021.	distjorn/veidibann/reglugerdarlokanir/
Fiskistofa. 2021. Transfer of fishing rights. Accessed	http://www.fiskistofa.is/eydublod/flutningurvei-
14 January 2021.	diheimilda/
Fiskistofa. The Icelandic Directorate of Fisheries -	http://www.fiskistofa.is/media/ut-
Responsibilities and main tasks.	gefid efni/DOF.pdf
Fordham, S., Fowler, S.L., Coelho, R.P., Goldman, K.	No. 10 Part Part
& Francis, M.P. 2016. Squalus acanthias . The IUCN	
Red List of Threatened Species 2016:	https://www.iucnredlist.org/spe-
e.T91209505A2898271.	cies/91209505/2898271
https://dx.doi.org/10.2305/IUCN.UK.2016-	<u> </u>
1.RLTS.T91209505A2898271.en.	
1.112.1312.03303/12.0302/1.011.	https://www.responsiblefisheries.is/me-
Global Trust. 2019. IRFM Icelandic redfish fishery	dia/1/form-9e-irf-icelandic-redfish-re-assessment-
re- assessment and certification report.	final-certification-report-july-2019.pdf
Government of Iceland. 2014. Fisheries Manage-	https://www.government.is/news/arti-
ment Plan – Golden Redfish. Ministry of Industries	cle/?newsid=e747dac7-fb88-11e7-9423-
and Innovation.	005056bc4d74
	3333000107.1
Government of Iceland. 2019. New agreement with	https://www.stjornarradid.is/efst-a-baugi/fret-
Greenland on the allocation of a golden redfish. Ac-	tir/stok-frett/2015/09/18/Nyr-samningur-vid-
cessed 24 January 2021.	Graenland-um-skiptingu-a-gullkarfa/
Government of Iceland. 2021. Fisheries in Iceland.	https://www.government.is/topics/business-and-
Accessed 14 January 2021.	industry/fisheries-in-iceland/
Government of Iceland. 2021. Fisheries Manage-	https://www.government.is/topics/business-and-
ment. Accessed 21 March 2021.	industry/fisheries-in-iceland/fisheries-manage-
ment. Accessed 21 March 2021.	ment/
Government of Iceland. 2021. Management Strat-	https://www.government.is/news/arti-
egy and Harvest Control Rules. Accessed 21 Janu-	cle/?newsid=cf30e5ad-584f-11e8-9429-
ary 2021.	<u>005056bc4d74</u>
Government of Iceland. 2021. Ministry of Indus-	https://www.government.is/ministries/ministry-
tries and Innovation. Accessed 14 January 2021.	of-industries-and-innovation/
Grant, S.M., and Hiscock, W. 2014. Post-capture	
survival of Atlantic Wolfish (Anarhichas lupus) cap-	
tured by bottom otter trawl: Can live release pro-	
grams contribute to the recovery of species at risk?	https://www.sciencedirect.com/science/arti-
Fish. Res. 151: 169-176.	cle/abs/pii/S0165783613002816
Guðjón M. Sigurðsson, Höskuldur Björnsson,	·
Áslaug Eir Hólmgeirsdóttir, Sævar Guðmundsson	
og Viðar Ólason. Discards of cod and haddock in	
demersal Icelandic fisheries	https://www.hafogvatn.is/static/re-
2016-2018. HV. 2020-41.	search/files/1608029972-hv2020-41.pdf
Hampidian 2019 Pottor Coloativity with favor and	http://www.hampidian.is/nows/nows.artisla/last
Hampidjan. 2018. Better Selectivity with four-panel	http://www.hampidjan.is/news/news-article/bet-
T90 codend. Accessed 28 January 2021.	ter-selectivity-with-four-panel-t90-codend1
Hampidjan. 2019. Clear advantages of flying doors.	http://www.hampidjan.is/news/news-arti-
HAMPIÐJAN GROUP	cle/clear-advantages-of-flying-doors
ICEFISH. 2021. Better redfish selectivity with four	https://www.icefish.is/news101/better-redfish-se-
panel codend. Accessed 28 January 2021.	lectivity-with-four-panel-codend
I DUITEL COURTIN. ACCESSEU ZO JULIUNI V ZUZI.	iccurry-with-rour-paner-touchu

Iceland Application for Membership to the EU: Chapter 13 the Coast Guard. Powerpoint Presenta- tion.	https://slideplayer.com/slide/4644333/
ICES. 2005. AREA A ICELAND GREENLAND Ecosystem Overview. International Council for the Exploration of the Sea.	http://www.ices.dk/sites/pub/Publication%20Re- ports/Advice/2005/may/Ice- land%20and%20East%20Greenland.pdf
ICES. 2013. Evaluation of Harvest Control Rule for golden redfish. Marine Research Institute	http://www.ices.dk/sites/pub/CM%20Doccu- ments/CM-2013/Theme%20Session%20H%20con- tributions/H2913.pdf
ICES. 2013. Overview on ecosystem, fisheries and their management in Icelandic waters: ICES NWWG REPORT 2013. International Council for the Exploration of the Sea.	http://www.ices.dk/sites/pub/Publication%20Reports/Expert%20Group%20Report/acom/2013/NWWG/Sec%2007%20Overview%20on%20Ecosystem,%20fisheries%20and%20their%20management%20in%20Icelandic%20waters.pdf
ICES. 2013. Report of the Workshop on Guidelines for Management Strategy Evaluations (WKGMSE), 21 - 23 January 2013, ICES HQ, Copenhagen, Denmark.	http://www.ices.dk/sites/pub/Publication%20Reports/Expert%20Group%20Report/acom/2013/WKGMSE/Report%20of%20the%20Workshop%20on%20Guidelines%20for%20Management%20Strategy%20Evaluations.pdf
ICES. 2014. Iceland, Faroe Islands, and Greenland request to ICES on evaluation of a proposed long-term management plan and harvest control rule for golden redfish (Sebastes marinus). International Council for the Exploration of the Sea.	http://www.ices.dk/sites/pub/Publication%20Re- ports/Advice/2014/Special%20Requests/Ice- land Faroe Islands Greenland Evalua- tion of Itmp for golden redfish.pdf
ICES. 2015. Report of the Benchmark Workshop on Icelandic Stocks (WKICE), 26–30 January 2015, Copenhagen, Denmark. ICES CM 2015/ACOM:31. 325 pp.	http://www.ices.dk/sites/pub/Publication%20Reports/Expert%20Group%20Report/acom/2015/WKICE%202015/wkice_2015_final.pdf
ICES. 2017. ICES fisheries management reference points for category 1 and 2 stocks. International Council for the Exploration of the Sea.	http://ices.dk/sites/pub/Publication%20Re- ports/Guidelines%20and%20Poli- cies/12.04.03.01 Reference points for cate- gory 1 and 2.pdf
ICES. 2020. 2020 Icelandic Waters ecoregion – Ecosystem overview. International Council for the Exploration of the Sea.	https://www.ices.dk/sites/pub/Publication%20Re- ports/Advice/2020/2020/EcosystemOverview_Ice- landicWaters_2020.pdf
ICES. 2020. North Western Working Group (NWWG). ICES Scientific Reports. 2:51. 670 pp. https://doi.org/10.17895/ices.pub.6051.	https://www.ices.dk/sites/pub/Publication%20Reports/Expert%20Group%20Report/Fisheries%20Resources%20Steering%20Group/2020/NWWG/01%20NWWG%20Report%202020.pdf
ICES. 2020. Working Group on Bycatch of Protected Species (WGBYC). ICES Scientific Reports. 2:81. 209 pp. http://doi.org/10.17895/ices.pub.7471	https://www.ices.dk/sites/pub/Publication%20Re- ports/Expert%20Group%20Re- port/HAPISG/2020/WGBYC 2020.pdf
ICETRA. 2021. Ships and cargoes. Icelandic Transport Authority. ICG. 2021. Icelandic Coast Guard. Accessed 24 Jan-	https://www.icetra.is/maritime/ships-and-cargoes/ http://www.lhg.is/english/
uary 2021.	

ICG. 2021. The Icelandic Coast Guard "Always Pre-	http://www.lhg.is/media/LHG80/Landhelgis-
pared". Icelandic Coast Guard	gasla_Islands_enska2pdf
Ingólfsson, Ó. A., Einarsson, H. A., & Løkkeborg, S. (2017). The effects of hook and bait sizes on size selectivity and capture efficiency in Icelandic longline fisheries. Fisheries Research, 191, 10–16. doi:10.1016/j.fishres.2017.02.017	https://www.sciencedirect.com/science/article/abs/pii/S0165783617300541
Jaworski A., Ragnarsson S., A. Feeding habits of demersal fish in Icelandic waters: a multivariate approach. ICES Journal of Marine Science, Volume 63, Issue 9, 1 January 2006, pp 1682–1694, https://doi.org/10.1016/j.icesjms.2006.07.003	https://academic.oup.com/icesjms/arti- cle/63/9/1682/699283
MFRI. 2016. Measurements of cod and haddock discharges 2014-2015. HV 2016-003. Marine and Freshwater Research Institute.	https://www.hafogvatn.is/is/midlun/utgafa/hafog-vatnarannsoknir/maelingar-a-brottkastithorsks-og-ysu-2014-2015
MFRI. 2017. 2017 Harbour seal advice. Marine and Freshwater Research Institute.	https://www.hafogvatn.is/static/extras/im- ages/Landselur277.pdf
MFRI. 2017. Aerial census of the Icelandic harbour seal (Phoca vitulina) population in 2016: Population estimate, trends and current status. Marine and Freshwater Research Institute.	https://www.hafogvatn.is/static/re-search/files/hv2017-009pdf
MFRI. 2018. Working Document to ICES Working Group on Widely Distributed Stocks (WGWIDE, No. 05), Havstovan, Tórshavn, Faroe Islands, 28. August – 3. September 2018 Cruise report from the International Ecosystem Summer Survey in the Nordic Seas (IESSNS) 30th of June – 6 th of August 2018.	https://www.hafog- vatn.is/static/files/skjol/wd05 iessns survey re- port 2018.pdf
MFRI. 2019. By-catch of birds and marine mammals in the Icelandic lumpfish fishery in 2014-2018. Marine and Freshwater Research Institute.	https://www.hafogvatn.is/static/extras/im-ages/hrognkelsi_20191128223.pdf
MFRI. 2020. 2020 Anglerfish advice. Marine and Freshwater Research Institute.	https://www.hafogvatn.is/static/extras/images/14-anglerfish1206912.pdf
MFRI. 2020. 2020 Anglerfish technical report. Marine and Freshwater Research Institute.	https://www.hafogvatn.is/static/extras/im- ages/14-anglerfish_tr1206913.pdf
MFRI. 2020. 2020 Atlantic wolffish advice. Marine and Freshwater Research Institute.	https://www.hafogvatn.is/static/extras/images/09-atlanticwolffish1206916.pdf
MFRI. 2020. 2020 Blue Ling advice. Marine and Freshwater Research Institute.	https://www.hafogvatn.is/static/extras/images/07-blueling1206845.pdf
MFRI. 2020. 2020 Blue whiting advice. Marine and Freshwater Research Institute.	https://www.hafogvatn.is/static/extras/images/kolmunni_20201214680.pdf
MFRI. 2020. 2020 Cod advice. Marine and Freshwater Research Institute.	https://www.hafogvatn.is/static/extras/im- ages/01-cod1206996.pdf
MFRI. 2020. 2020 Cod technical report. Marine and Freshwater Research Institute.	https://www.hafogvatn.is/static/extras/im- ages/01-cod_tr1206999.pdf
MFRI. 2020. 2020 Dab advice. Marine and Freshwater Research Institute.	https://www.hafogvatn.is/static/extras/images/27-dab1206896.pdf
MFRI. 2020. 2020 Demersal beaked redfish advice. Marine and Freshwater Research Institute.	https://www.hafogvatn.is/static/extras/im- ages/61-demersalsmentella1206848.pdf

	I
MFRI. 2020. 2020 Golden redfish advice. Marine	https://www.hafogvatn.is/static/extras/im-
and Freshwater Research Institute.	ages/05-goldenredfish-11206958.pdf
MFRI. 2020. 2020 Golden redfish technical report.	https://www.hafogvatn.is/static/extras/im-
Marine and Freshwater Research Institute.	ages/05-goldenredfish_tr1206856.pdf
MFRI. 2020. 2020 Greater silver smelt advice. Ma-	https://www.hafogvatn.is/static/extras/im-
rine and Freshwater Research Institute.	ages/19-greatersilversmelt1206861.pdf
MFRI. 2020. 2020 Greenland halibut advice. Ma-	https://www.hafogvatn.is/static/extras/im-
rine and Freshwater Research Institute.	ages/22-greenlandhalibut1206853.pdf
MFRI. 2020. 2020 Herring advice. Marine and	https://www.hafogvatn.is/static/extras/im-
Freshwater Research Institute.	ages/04-whiting1206892.pdf
MFRI. 2020. 2020 Herring technical report. Marine and Freshwater Research Institute.	https://www.hafogvatn.is/static/extras/images/sild2020-tr1206968.pdf
MFRI. 2020. 2020 Lemon sole advice. Marine and	https://www.hafogvatn.is/static/extras/im-
Freshwater Research Institute.	ages/24-lemonsole1206924.pdf
MFRI. 2020. 2020 Mackerel advice. Marine and	https://www.hafogvatn.is/static/extras/im-
Freshwater Research Institute.	ages/makrill 20201214678.pdf
MFRI. 2020. 2020 Megrim technical report. Ma-	https://www.hafogvatn.is/static/extras/im-
rine and Freshwater Research Institute.	ages/26-megrim_tr1206921.pdf
MFRI. 2020. 2020 Megrim advice. Marine and	https://www.hafogvatn.is/static/extras/im-
Freshwater Research Institute.	ages/26-megrim-11206948.pdf
MFRI. 2020. 2020 Plaice advice. Marine and Fresh-	https://www.hafogvatn.is/static/extras/im-
water Research Institute.	ages/23-plaice1206904.pdf
MFRI. 2020. 2020 Saithe advice. Marine and Fresh-	https://www.hafogvatn.is/static/extras/im-
water Research Institute.	ages/03-saithe-11206960.pdf
MFRI. 2020. 2020 Saithe technical report. Marine and Freshwater Research Institute.	https://www.hafogvatn.is/static/extras/images/03-saithe_tr1206933.pdf
MFRI. 2020. 2020 Spotted wolffish advice. Marine	https://www.hafogvatn.is/static/extras/im-
and Freshwater Research Institute.	ages/13-spottedwolffish1206865.pdf
MFRI. 2020. 2020 Spotted wolffish technical re-	https://www.hafogvatn.is/static/extras/im-
port. Marine and Freshwater Research Institute.	ages/13-spottedwolffish_tr1206866.pdf
MFRI. 2020. 2020 Starry Ray advice. Marine and	https://www.hafogvatn.is/static/extras/im-
Freshwater Research Institute.	ages/12-starryray1206928.pdf
MFRI. 2020. 2020 Tusk advice. Marine and Fresh-	https://www.hafogvatn.is/static/extras/im-
water Research Institute.	ages/08-tusk1206956.pdf
MFRI. 2020. 2020 Tusk technical report. Marine	https://www.hafogvatn.is/static/extras/im-
and Freshwater Research Institute.	ages/08-tusk tr1206870.pdf
MFRI. 2020. 2020 Whiting advice. Marine and	https://www.hafogvatn.is/static/extras/im-
Freshwater Research Institute.	ages/04-whiting1206892.pdf
MFRI. 2020. 2020 Witch advice. Marine and Fresh-	https://www.hafogvatn.is/static/extras/im-
water Research Institute.	ages/25-witch-11206950.pdf
MFRI. 2020. 2020 Atlantic halibut advice. Marine and Freshwater Research Institute.	https://www.hafogvatn.is/static/extras/im-
	ages/21-atlantichalibut-11206952.pdf
MFRI. 2020. 2020 Haddock advice. Marine and	https://www.hafogvatn.is/static/extras/im-
Freshwater Research Institute.	ages/02-haddock1206937.pdf
MFRI. 2020. 2020 Haddock technical report. Ma-	https://www.hafogvatn.is/static/extras/im-
rine and Freshwater Research Institute.	ages/02-haddock_tr1206935.pdf

MFRI. 2020. 2020 Ling advice. Marine and Fresh-	https://www.hafogvatn.is/static/extras/im-
water Research Institute.	ages/06-ling1206876.pdf
MFRI. 2020. 2020 Ling technical report. Marine and Freshwater Research Institute.	https://www.hafogvatn.is/static/extras/images/06-ling_tr1206877.pdf
MFRI. 2021. 2021 Capelin advice. Marine and Freshwater Research Institute.	https://www.hafogvatn.is/static/extras/images/lodna4febr20211236376.pdf
MFRI. 2021. Marine and Freshwater Research Institute. Accessed 08 January 2021.	https://www.hafogvatn.is/en/about/mfri
MFRI. 2021. MFRI Organisational Chart. Marine and Freshwater Research Institute. Accessed 24 January 2021.	https://www.hafogvatn.is/static/files/enska/skipu- rit_hafrannsoknastofnun_enska.pdf
MII. 2020. Regulation 1256/2020 on (2nd) amendment to Regulation no. 468/2013, on the utilization of catch and by-products (spotted wolffish live release). Ministry of Industry and Innovation	https://www.reglugerd.is/reglugerdir/eftir- raduneytum/atvinnuvegaog-nyskopunar- raduneyti/nr/22242
MII. 2020. Regulation 298/2020 on registration and electronic submission of catch information (via App). Ministry of Industry and Innovation	https://www.reglugerd.is/reglugerdir/eftir- raduneytum/atvinnuvegaog-nyskopunar- raduneyti/nr/21887
MII. 2020. Regulation 726/2020 on commercial fishing in the fishing year 2020/2021. Ministry of Industry and Innovation.	https://www.reglugerd.is/reglugerdir/eftir- raduneytum/atvinnuvegaog-nyskopunar- raduneyti/nr/0726-2020
MRI. 2010. Manuals for the Icelandic bottom trawl surveys in spring and autumn. Hafrannsóknir nr. 156. Marine Research Institute.	http://www.hafro.is/Bokasafn/Timarit/fjolrit- 156.pdf
MRI. 2019. LANDSELUR – HARBOUR SEAL Phoca vi-	https://www.hafogvatn.is/static/extras/im-
tulina advice. Marine Research Institute.	ages/utselur_20191125514.pdf
MRI. 2019. ÚTSELUR – GREY SEAL Halichoerus	https://www.hafogvatn.is/static/extras/im-
grypus advice. Marine Research Institute.	ages/landselur_191145061.pdf
NAFO. 2021. Northwest Atlantic Fishery Organisation. Accessed 14 January 2021.	https://www.nafo.int/About-us/History
NAMMCO (2019). Report of the NAMMCO Scientific Committee Working Group on Harbour Porpoise, 19-22 March, Copenhagen, Denmark.	https://nammco.no/wp-content/up- loads/2019/02/final-report_hpwg-2019.pdf
NAMMCO 2017. Report of the 24th Scientific Committee meeting, 14-17 November 2017	https://nammco.no/wp-content/up- loads/2018/01/08-nammco-26-scientific-commit- tee-report.pdf
National Audit Office. 2018. Monitoring of the Directorate of Fisheries. Report to Parliament. Icelandic National Audit Office, December 2018.	https://rikisendurskodun.is/wp-content/up-loads/2019/01/Eftirlit-Fiskistofu-Stjornsys-luuttekt.pdf
NEAFC. 2021. North East Atlantic Fisheries Commission. Accessed 14 January 2021.	https://www.neafc.org/about
NI. 2019. List of Mammals. Icelandic Natural Organisation. Accessed 24 January 2021.	https://www.ni.is/midlun/utgafa/valistar/spen- dyr/valisti-spendyra
NII. 2018. Himbrimi (Gavia immer). Iceland Institute of Natural History (INH) Red List Classification. Insitute of Natural Science of Iceland.	https://www.ni.is/node/27141

NII. 2018. Hnísa (Phocoena phocoena). Iceland In-	
stitute of Natural History (INH) Red List Classifica-	
tion. Insitute of Natural Science of Iceland.	https://www.ni.is/node/27406
NOVASARC. 2013. Nordic Project On Vulnerable	
Marine Ecosystems And Anthropogenic Activities	https://novasarc.hafogvatn.is/docs/NovasArc_re-
In Arctic And Sub-Arctic Waters. Second workshop	port workshop 4.pdf
in 2017 20 – 24 November in Torshavn, Færøyene.	
NOVASARC. 2019. Nordic Project On Vulnerable	
Marine Ecosystems And Anthropogenic Activities	
In Arctic And Sub-Arctic Waters. Accessed 04 Janu-	https://novasarc.hafogvatn.is/project/
ary 2021.	
Ólafsdóttir S. H and Guðmundsson G. 2019. Vöktun	
botndýra á djúpslóð umhverfis Ísland	
Rannsóknir á meðafla við stofnmælingar botnfiska	
að hausti	
frá 2015 til 2018 / Monitoring of benthic animals in	
the deep sea around Iceland Research on by-catch	
in demersal fish stocks in the autumn from 2015 to	https://www.hafogvatn.is/static/re-
2018. Marine and Freshwater Research Institute.	search/files/hv2019-41.pdf
Ólafsdóttir S. H., Burgos J. M., Ragnarsson S. A.,	<u>search/mes/mvz013-41.pdr</u>
Karlsson H. Kóralsvæði við Ísland. 2020. Rannsóknir	
2009-2012 lýsing – útbreiðsla – verndun / Coral	
•	
area around Iceland. Research 2009-2012 descrip-	hatter of the country in the state in the st
tion - distribution - protection. Marine and Fresh	https://www.hafogvatn.is/static/re-
water Research Insitute.	<u>search/files/1608027337-hv2020-31.pdf</u>
Ólafur K. Pálsson, Höskuldur Björnsson, Ari Arason,	
Eyþór Björnsson, Guðmundur Jóhannesson and	https://www.hafogvatn.is/static/re-
Þórhallur Ottesen. Discards in demersal Icelandic	search/files/fjolrit-142pdf
fisheries 2007. Marine Research Institute, report	
series no. 142.	
Ólafur K. Pálsson, Höskuldur Björnsson, Ari Arason,	
Eyþór Björnsson, Guðmundur Jóhannesson and	https://www.hafogvatn.is/static/re-
Þórhallur Ottesen. Discards in demersal Icelandic	search/files/fjolrit-142pdf
fisheries 2007. Marine Research Institute, report	
series no. 142.	
Ólafur K. Pálsson, Þorvaldur Gunnlaugsson and	
Droplaug Ólafsdóttir. 2015. By-catch of sea birds	https://www.hafogvatn.is/static/re-
and marine mammals in Icelandic fisheries. Marine	search/files/fjolrit-178pdf
and Freshwater Research Institute.	
Polar Fishing Gear. 2019. Bottom trawl doors. Polar	http://polardoors.com/trawl-doors/bottom-trawl-
Fishing Gear, Grandagardur 16 / IS-101 Reykjavik /	doors/
Iceland. Accessed 21 March 2021.	
Punt, A. E., Siple, M., Sigurðsson, G. M., Víkingsson,	
G., Francis, T. B., Granquist, S. M., Hammond, P. S.,	
Heinemann, D., Long, K. J., Moore, J. E., Sepúlveda,	
M., Reeves, R. R., Wade, P. R., Williams, R., &	https://cdnsciencepub.com/doi/full/10.1139/cjfas-
Zerbini, A. N. (2020). Evaluating management strat-	2019-0386
egies for marine mammal populations: An example	2013 0300
for multiple species and multiple fishing sectors in	
Iceland. Canadian Journal of Fisheries and Aquatic	
Sciences, 77(8), 1316-1331.	
7	1

Ragnarsson, S. (2003). Spatial distribution of otter trawl effort in Icelandic waters: comparison of measures of effort and implications for benthic community effects of trawling activities. ICES Journal of Marine Science, 60(6), 1200–1215. doi:10.1016/s1054-3139(03)00143-7	https://academic.oup.com/icesjms/arti- cle/60/6/1200/652072
Reglugerd. 2002. Regulation No. 543, July 22, 2002, on mesh sizes and equipment for catching bottomfish, shrimp and lobster. The Ministry of Industry and Innovation. Accessed 21 March 2021.	https://www.reglugerd.is/reglugerdir/allar/nr/543- 2002
Reglugerd. 2006. Regulation 115/2006 on cod fishing. The Ministry of Industry and Innovation. Accessed 21 March 2019.	https://www.reglugerd.is/reglugerdir/allar/nr/115- 2006
Reglugerd. 2014. Regulation amending Regulation no. No. 557, June 6, 2007, on catch books, with subsequent amendments no. 126/2014. The Ministry of Industry and Innovation.	https://www.reglugerd.is/reglugerdir/eftir-raduneytum/sjavarutvegsraduneyti/nr/18967
Reglugerd. 2016. Regulation 745/2016 on weighing and registration of marine catch. The Ministry of Industry and Innovation. Accessed 21 March 2021.	https://www.reglugerd.is/reglugerdir/eftir- raduneytum/atvinnuvegaog-nyskopunar- raduneyti/nr/0745-2016
Reglugerd. 2018. Ban on fishing for spiny dogfish, Porbeagle sharks and Basking shark no. 456/2017. Ministry of Fisheries and Agriculture.	https://www.reglugerd.is/reglugerdir/eftir- raduneytum/atvinnuvegaog-nyskopunar- raduneyti/nr/0456-2017
Reglugerd. 2018. Regulation on halibut hunting no. 470/2012. Ministry of Fisheries and Agriculture.	https://www.reglugerd.is/reglugerdir/eftir- raduneytum/atvinnuvegaog-nyskopunar- raduneyti/nr/18302
Reglugerd. 2019. Regulation amending the Regulation on the practices of the Registry of Vehicles, no. 79 January 30, 1997. Ministry of Justice.	https://www.reglugerd.is/reglugerdir/eftir-raduneytum/domsmalaraduneyti/nr/1154
Reglugerd. 2019. Regulation on commercial fishing in the fishing year 2019/2020. Ministry of Industry and Innovation. Accessed 24 January 2021.	https://www.reglugerd.is/reglugerdir/eftir- raduneytum/atvinnuvegaog-nyskopunar- raduneyti/nr/21565
Reglugerd. 2019. Regulation on mesh sizes and equipment no. 543/2002. Ministry of Justice. Accessed 24 January 2021.	https://www.reglugerd.is/reglugerdir/allar/nr/543- 2002
Results of a working group for auditing a regulatory framework for the use of fishing gear, fishing grounds and protection areas in Icelandic waters - final report to the Minister of Fisheries and Agriculture. 2018	https://www.stjornarradid.is/lisalib/get-file.aspx?itemid=0b53db18-ba77-11e8-942c-005056bc530c
Stjornartidind. 2019. Regulation 1070/2015. Ministry of Justice. Accessed 21 March 2021.	http://www.reglugerd.is/reglugerdir/eftir-raduney- tum/atvinnuvegaog-nyskopunar- raduneyti/nr/19883
Stjornartidind. 2019. Regulation No. 923/2010 on monkfish fishing. Ministry of Justice. Accessed 21 March 2021.	https://www.stjornartidindi.is/Advert.aspx?RecordID=437308e0-8ad1-4009-98cb-10266317ed3e
Stjornartidind. 2019. Regulation on weighing and registration of marine catch No. 745/2016. Ministry of Justice.	https://www.stjornartidindi.is/Advert.aspx?RecordID=884be309-64a5-4367-9e4d-f5e7216b6f40

Stjornartidindi. 2016. Regulation on logbooks No. 746/2016. Accessed 21 March 2021.	https://www.stjornartidindi.is/Advert.aspx?RecordID=42a16a67-60a7-4ae7-ad7c-0f53fc254654
Stjornartidindi. 2018. Regulation 674/2018. Accessed 24 January 2021.	https://www.stjornartidindi.is/Advert.aspx?RecordID=4819cdde-0a89-4f80-b21a-46bb071dd15f
Sturludottir, E., Desjardins, C., Elvarsson, B., Fulton, E. A., Gorton, R., Logemann, K., and Stefansson, G. 2018. End-to-end model of Icelandic waters using the Atlantis framework: Exploring system dynamics and model reliability. Fisheries Research, 207: 9–24.	https://www.sciencedirect.com/science/article/pii/S0165783618301620
Thyboron. 2019. Semipelagic trawldoors. Thyborøn Skibssmedie A/S, Denmark. Accessed 24 January 2021.	http://thyboron-trawldoor.dk/products/semi- pelagic-trawldoors/
UN. 2018. Chronological lists of ratifications of, accessions and successions to the Convention and the related Agreements. United Nations.	https://www.un.org/Depts/los/refer- ence files/chronological lists of ratifications.htm
UNU. 2009. A MODEL OF TRACEABILITY OF FISH PRODUCTS FOR THE DOMESTIC MARKET IN CHINA BASED ON TRACEABILITY STUDIES IN ICELAND AND CHINA. Mechanical Engineering Institute, Dalian Fisheries University	http://www.unuftp.is/static/fellows/docu- ment/pan09prf.pdf
UST. 2001. Regulation on hydrothermal vents nr. 249/2001.	https://www.ust.is/library/Skrar/Einstak- lingar/Fridlyst-svaedi/Auglysingar/hverastrytur_ey- jafirdi 249 2001.pdf
UST. 2007. Regulation on hydrothermal vents nr. 510/2007.	https://www.ust.is/library/Skrar/Einstak- lingar/Fridlyst-svaedi/Auglysingar/Hverastry- tur Arnarnesnofum kort.pdf
Vefbirting. 2020. Icelandic fisheries all regulations 2020-2021 season. Accessed 20th Febraury 2021.	https://vefbirting.prentme- toddi.is/raduneyti/stjorn_fiskveida_2020-21/66/
Vonin. 2019. Storm - Semi Pelagic Trawl Door. Vónin // Bakkavegur 66 // FO-530 Fuglafjørður // Faroe Islands	https://www.vonin.com/en/fishing/trawl-doors/semi-pelagic-trawl-doors/storm-semi-pelagic-trawl-door/

Appendix 1.

Based on the technical expertise required to carry out the above fishery assessment, Global Trust is pleased to confirm the Surveillance Assessment team members for the fishery as follows.

Vito Romito (Lead Assessor)

Vito has 10 years of expertise in fisheries certification and is an ISO14001 Certified Lead Auditor and MSC FCR v.2.0 and FCP v.2.1 approved Fisheries Team Leader for SAI Global with extensive experience in ecosystems effects of fisheries. Vito received a BSc (Honours) in Ecology and a MSc in Tropical Coastal Management from Newcastle University (U.K.), in between which he worked for a year in Tanzania, carrying out comparative biodiversity assessments of pristine and dynamited coral reef ecosystems around the Mafia Island Marine Park. For five years he worked at Global Trust Certification/ later SAI Global as Lead Assessor for all the fishery assessments in Alaska, Iceland and Louisiana. Vito has also carried out several IFFO forage fisheries assessments in Chile, Peru, Europe and other various pre-assessments in Atlantic and Pacific Canada. To date, Vito has headed and conducted dozens of assessments involving 40+ different species including salmonid, groundfish, pelagic, flatfish, crustacean and cephalopod species in Europe, North and South America, and SE Asia. For three years, as a senior fisheries consultant and then manager with RS Standards Ltd., he was involved in the development and testing of a Data Deficient Fisheries framework and v.2.0 fisheries standard for the ASMI Alaska RFM Scheme, and IFFO RS Improver/FIP projects related to South East Asia multispecies bottom trawl fisheries. Vito re-joined the SAI Global (now NSF International/Global Trust Certification) Fisheries Team in 2018 and has since been involved in MSC and RFM fisheries assessments in Canada, New England, Iceland, Alaska and Louisiana, the Baltic Sea, Ireland and Italy.

Dankert Skagen, (Assessor)

Dankert has recently retired from the Institute of Marine Research (IMR), Bergen, where he worked for 22 years. His responsibilities included stock assessment, multispecies work, in particular in the North Sea, work connected to the introduction of the precautionary approach in fisheries and recently, on development of harvest control rules and management strategies. He was leader of the IMR research program for population dynamics and multispecies investigations in 1996-97 and for the development of new assessment tools for North-East arctic cod in 1998-99 and the assessment package TASACS in 2007-08. In addition, he has developed several programs for simulating harvest control rules that are commonly used in fisheries management today. Within ICES, he has participated in a wide range of working groups and been chairman of several of them, including the Study Group of Management Strategies. He was chairman of the Resource Management Committee for 3 years and member of ACFM for 7 years.

Appendix 2 – New Clauses in ICE RFM Standard v2.0

15.1. Clause 1.1.	5				
Clause 1.1.5 Transparency in the fisheries management and related decision-making process shall be ensured.					
Evidence Rat- ing:	Low 🗌	Mediun	n 🗌	High 🔽	
Non-Conform- ance:	Critical 🗌	Major 🔲	Minor 🗌	None 🗹	
_	NCE angements and decision-ma	king processes are	e organized in su	ch a way so as to	ensure
EVIDENCE Icelandic fisheries management arrangements and decision-making processes are organized in a very transparent manner. The roles, functions and responsibilities of the Ministry of Fisheries and Agriculture, Directorate of Fisheries, Coastguard and MFRI are all set out clearly on their respective websites. Additionally, Iceland's small population ensures short chains of communication that in turn ensure that key issues affecting the fishing community are well understood by all affected parties. The Minister is required by legislation to consult the MFRI before the setting of TAC. There is a consultation forum of utilised fish stock that has the aim of discussing current strategy and harvesting based on MRI's advice and propose necessary changes. Scientific evaluations, including stock assessment and scientific advice are published online on ICES and MFRI ²⁰⁷ websites once they are ready. There are regular meetings between fishery managers and industry representatives, at the individual level, committees, seminars and conferences where all aspects of fisheries management are discussed. Industry are well represented by a number of industry bodies such NASBO ²⁰⁸ and Fisheries Iceland ²⁰⁹ .				in Directionally, affectionally, saffectislation hat has hanges. CES and industry isheries	
Information on the catch quota of each vessel for each fish species, including quota transfers between vessels, and remaining quota for the season for each vessel is recorded in the official central database. The publicly accessible nature of information relating to ownership of quota ensures transparency and accountability within the management system. Finally, where disputes arise that necessitate legal intervention these are reviewed in public through the Icelandic civil law legal system, including its district and supreme courts, and all findings are published on the internet. It is the determination of the Assessment Team that management arrangements and decision making					
processes are organized in such a way that transparency is ensured; therefore the Icelandic Golden redfish fisheries are in full compliance with Clause 1.1.5 of Revision 2.0 of the IRFF Responsible Fisheries Management Standard.					
Non-Conformance Number (if relevant) NA					

207

https://www.hafogvatn.is/en/harvesting-advice

208

http://smabatar.is/sida/7.shtml

209

http://www.sfs.is/

using different vessels gear and fishing methods. Where conflict arises appropriate venues and means shall be available for conflict resolution. Evidence Rating: Non-Conform- Critical Major Minor None	15.2 Clause 1.1.	6			
Non-Conformance: SUMMARY EVIDENCE Fisheries are regulated in such a way as to avoid the risk of conflict among fishers using different vessels gear and fishing methods. Where conflict arises appropriate legal venues and means are available for conflict resolution. EVIDENCE Vessels fishing using longline gear use lights and AIS transmitters on their buoys. These serve to make the location of set longlines more visible to other fleet sectors such as bottom trawlers thereby reducing gear conflict. There also strict rules on the marking of gillnets, pots and traps (see supporting evidence for Clause 2.3.2.17). Other measures such as spatial separation of fishing activities including the exclusion of bottom trawlers from fishing within 12nm of the coast further reduce the changes of conflicts between fleet sector arising. Iceland's small population and relatively small fishing community ensures short chains of communication that ensure conflicts can generally be resolved before they arise. There are regular meetings between fisher managers and industry representatives where all aspects of fisheries are discussed. The Icelandic civil law legal system has strong foundations and long tradition. Its district courts and the supreme court deals with all disputes that arise within the system. Disputes are reviewed in public and all findings are published on the internet. It is the determination of the Assessment Team that fisheries are regulated in such a way as to avoid the risk of conflict among fishers using different vessels gear and fishing methods and that where conflicts duarise appropriate venues and means are available for conflict resolution; therefore the Icelandic Golden	using different vessels gear and fishing methods. Where conflict arises appropriate				
ance: SUMMARY EVIDENCE Fisheries are regulated in such a way as to avoid the risk of conflict among fishers using different vessels gear and fishing methods. Where conflict arises appropriate legal venues and means are available fo conflict resolution. EVIDENCE Vessels fishing using longline gear use lights and AIS transmitters on their buoys. These serve to make the location of set longlines more visible to other fleet sectors such as bottom trawlers thereby reducing gear conflict. There also strict rules on the marking of gillnets, pots and traps (see supporting evidence for Clauss 2.3.2.17). Other measures such as spatial separation of fishing activities including the exclusion of bottom trawlers from fishing within 12nm of the coast further reduce the changes of conflicts between fleet sector arising. Iceland's small population and relatively small fishing community ensures short chains of communication that ensure conflicts can generally be resolved before they arise. There are regular meetings between fisher managers and industry representatives where all aspects of fisheries are discussed. The Icelandic civil law legal system has strong foundations and long tradition. Its district courts and the supreme court deals with all disputes that arise within the system. Disputes are reviewed in public and all findings are published on the internet. It is the determination of the Assessment Team that fisheries are regulated in such a way as to avoid the risk of conflict among fishers using different vessels gear and fishing methods and that where conflicts darise appropriate venues and means are available for conflict resolution; therefore the Icelandic Golden		Low 🗌	Mediur	n 🗌	High 🔽
Fisheries are regulated in such a way as to avoid the risk of conflict among fishers using different vessels gear and fishing methods. Where conflict arises appropriate legal venues and means are available for conflict resolution. EVIDENCE Vessels fishing using longline gear use lights and AIS transmitters on their buoys. These serve to make the location of set longlines more visible to other fleet sectors such as bottom trawlers thereby reducing gear conflict. There also strict rules on the marking of gillnets, pots and traps (see supporting evidence for Clause 2.3.2.17). Other measures such as spatial separation of fishing activities including the exclusion of bottom trawlers from fishing within 12nm of the coast further reduce the changes of conflicts between fleet sector arising. Iceland's small population and relatively small fishing community ensures short chains of communication that ensure conflicts can generally be resolved before they arise. There are regular meetings between fisher managers and industry representatives where all aspects of fisheries are discussed. The Icelandic civil law legal system has strong foundations and long tradition. Its district courts and the supreme court deals with all disputes that arise within the system. Disputes are reviewed in public and all findings are published on the internet. It is the determination of the Assessment Team that fisheries are regulated in such a way as to avoid the risk of conflict among fishers using different vessels gear and fishing methods and that where conflicts do arise appropriate venues and means are available for conflict resolution; therefore the Icelandic Golden		Critical 🗌	Major 🗌	Minor 🗌	None 🗹
Vessels fishing using longline gear use lights and AIS transmitters on their buoys. These serve to make the location of set longlines more visible to other fleet sectors such as bottom trawlers thereby reducing gea conflict. There also strict rules on the marking of gillnets, pots and traps (see supporting evidence for Clause 2.3.2.17). Other measures such as spatial separation of fishing activities including the exclusion of bottom trawlers from fishing within 12nm of the coast further reduce the changes of conflicts between fleet sector arising. Iceland's small population and relatively small fishing community ensures short chains of communication that ensure conflicts can generally be resolved before they arise. There are regular meetings between fisher managers and industry representatives where all aspects of fisheries are discussed. The Icelandic civil law legal system has strong foundations and long tradition. Its district courts and the supreme court deals with all disputes that arise within the system. Disputes are reviewed in public and all findings are published on the internet. It is the determination of the Assessment Team that fisheries are regulated in such a way as to avoid the risk of conflict among fishers using different vessels gear and fishing methods and that where conflicts dearise appropriate venues and means are available for conflict resolution; therefore the Icelandic Golden	Fisheries are regu gear and fishing	llated in such a way as to avented in such a way as to avented are methods. Where conflict ar		_	
that ensure conflicts can generally be resolved before they arise. There are regular meetings between fisher managers and industry representatives where all aspects of fisheries are discussed. The Icelandic civil law legal system has strong foundations and long tradition. Its district courts and the su preme court deals with all disputes that arise within the system. Disputes are reviewed in public and all findings are published on the internet. It is the determination of the Assessment Team that fisheries are regulated in such a way as to avoid the risk of conflict among fishers using different vessels gear and fishing methods and that where conflicts dearise appropriate venues and means are available for conflict resolution; therefore the Icelandic Golden	Vessels fishing using longline gear use lights and AIS transmitters on their buoys. These serve to make the location of set longlines more visible to other fleet sectors such as bottom trawlers thereby reducing gear conflict. There also strict rules on the marking of gillnets, pots and traps (see supporting evidence for Clause 2.3.2.17). Other measures such as spatial separation of fishing activities including the exclusion of bottom trawlers from fishing within 12nm of the coast further reduce the changes of conflicts between fleet sectors arising.				
preme court deals with all disputes that arise within the system. Disputes are reviewed in public and all findings are published on the internet. It is the determination of the Assessment Team that fisheries are regulated in such a way as to avoid the risk of conflict among fishers using different vessels gear and fishing methods and that where conflicts do arise appropriate venues and means are available for conflict resolution; therefore the Icelandic Golden	Iceland's small population and relatively small fishing community ensures short chains of communication that ensure conflicts can generally be resolved before they arise. There are regular meetings between fishery managers and industry representatives where all aspects of fisheries are discussed.				
risk of conflict among fishers using different vessels gear and fishing methods and that where conflicts do arise appropriate venues and means are available for conflict resolution; therefore the Icelandic Golden	The Icelandic civil law legal system has strong foundations and long tradition. Its district courts and the supreme court deals with all disputes that arise within the system. Disputes are reviewed in public and all findings are published on the internet.				
Management Standard.					

Non-Conformance Number (if relevant)

NA

15.3 Clause 2.1.	2			
Clause 2.1.2	Laws and regulations cond publicly available and effect	_	~	ment measures shall be
Evidence Rat- ing:	Low 🔲	Mediun	n 🗌	High 🔽
Non-Conform- ance:	Critical 🗌	Major 🗌	Minor	None 🗹
Directorate of Fis	NCE ions concerning conservatio heries and Ministry of Indus online law gazette and via r	stries and Innovat		•
rectorate of Fishe	ons concerning conservation cries ²¹⁰ and Ministry of Indust le in a booklet form by the Ide ²¹² and via radio.	ries and Innovatio	n ²¹¹ websites. Th	e latest 2020 fishing laws
Furthermore, Icelandic Acts, laws and regulations are readily accessible at the official gazette https://www.stjornartidindi.is/ or at https://www.reglugerd.is/ (for Regulations). Further information on access to Icelandic Acts and Regulations is available here ²¹³ .				
Additionally all advice to managers relating to the status of commercial stocks which underpins decisions on TACs and other regulations is available ²¹⁴ . Harvest control rules are scrutinised on request by an independent scientific body (ICES) with reports being published online.				
It is the determination of the Assessment Team that laws and regulations concerning conservation and management measures are publicly available and effectively disseminated; therefore the Icelandic Golden redfish fisheries are in full compliance with Clause 2.1.2 of Revision 2.0 of the IRFF Responsible Fisheries Management Standard.				

Non-Conformance Number (if relevant)

NA

http://www.fiskistofa.is/fiskveidistjorn/stjornfiskveida/
 https://www.government.is/ministries/ministry-of-industries-and-innovation/

https://vefbirting.prentmetoddi.is/raduneyti/stjorn_fiskveida_2020-21/94/

https://www.stjornarradid.is/gogn/log-og-reglugerdir/

https://www.hafogvatn.is/en/harvesting-advice

15.4 Clause 2.3.2.17

Clause 2.3.2.17	In cases of passive fishing gear left unattended at sea, there shall be regulation that requires fishing gear to be marked so that the owner can be identified, where relevant. ²¹⁵			
Evidence Rat- ing:	Low	Mediur	n 🗌	High 🔽
Non-Conform- ance:	Critical 🗌	Major 🔲	Minor 🗌	None 🗹

SUMMARY EVIDENCE

According to IRFF Standard Revision 2.0: "This clause is applicable to gillnets, traps and pots." In cases of gillnets, traps and pots left unattended at sea, there are regulations requiring that they are marked so that the owner can be identified.

EVIDENCE

This clause is only very minimally relevant to the redfish fishery. In Iceland there are specific gear marking regulations for anchored bottom set nets targeting cod (and for which very small bycatch of redfish may occasionally occur). These provisions are contained in Regulation No. 115 of 13 February 2006²¹⁶. Article 4 states that all anchors for set nets must be marked with the district registration and number of the boat. Buoys must be fixed at both ends of the nets and buoys must be marked clearly with district registrations and the number of the boat. Article 5 states that the buoy attached at the west end of the nets must be marked with a net-ring (a floating ring approximately 20 cm in diameter). If nets are set in an area where bottom trawling also occurs the west end buoy must be marked with one white blinking light.

Other regulations with specific requirements for gear marking include:

- 202/2016, Lumpfish-fishing (Articles 7 and 11)²¹⁷
- 1012/2013, on fishing whelk in traps (Paragraph 5)²¹⁸
- 1070/2015 the fishing of crabs in the inner Faxaflói (Paragraph 4)²¹⁹
- 923/2010, Monkfish-fishing (Paragraph 4)²²⁰
- 449/2013 Regulation of equipment and nets fishing for trout (Paragraph 6)²²¹

Note: Acts/Laws and Regulations referenced herein may be accessed (in Icelandic) by searching by Act/Law/Regulation No./Year (e.g. 116/2006) at the official gazette https://www.stjornartidindi.is/ (Acts/Laws and Regulations) or at http://www.althingi.is/lagasafn/ (for Acts/Laws) or https://www.reglugerd.is/ (for Regulations). The latest regulation for 2020-2021 are available at https://vefbirting.prentme-toddi.is/raduneyti/stjorn_fiskveida_2020-21/94/.

It is the determination of the Assessment Team that in cases of gillnets, traps and pots left unattended at sea, there are regulations requiring that they are marked so that the owner can be identified; therefore the Icelandic Golden redfish fisheries are in full compliance with Clause 2.3.2.17 of Revision 2.0 of the IRFF Responsible Fisheries Management Standard.

²¹⁵ This clause is applicable to gillnets, traps and pots.

²¹⁶ http://www.reglugerd.is/reglugerdir/allar/nr/115-2006

http://www.reglugerd.is/reglugerdir/eftir-raduneytum/atvinnuvega--og-nyskopunarraduneyti/nr/20032

²¹⁸https://www.stjornartidindi.is/Advert.aspx?RecordID=024102ac-de04-45ce-99e3-5e83af6d6aae

²¹⁹ http://www.reglugerd.is/reglugerdir/eftir-raduneytum/atvinnuvega--og-nyskopunarraduneyti/nr/19883

²²⁰ https://www.stjornartidindi.is/Advert.aspx?RecordID=437308e0-8ad1-4009-98cb-10266317ed3e

²²¹ http://www.reglugerd.is/reglugerdir/allar/nr/449-2013

Non-Conformance Number (if relevant)	NA
--------------------------------------	----

15.5 Clause 3.2.1.2

Clause 3.2.1.2	Information shall be avail threatened and protected the unit of certification.	· · · · · · · · · · · · · · · · · · ·		
Evidence Rating:	Low 🗌	Mediur	n 🗌	High 🗹
Non-Conformance:	Critical	Major 🗌	Minor 🗌	None 🗹

SUMMARY EVIDENCE

The IRFF Standard Revision 2.0 defines endangered, threatened and protected species (ETPs) as: "Species recognised by Icelandic legislation and/or binding international agreements to which the Icelandic authorities are party. Binding international agreements as applicable in Icelandic jurisdiction."

Other species which might be considered vulnerable such as marine mammal and seabird species are assessed under Clause 3.1.

Information is available on the potential effect of the Golden redfish fishery on species designated as ETPs. The current status of most ETPs species is assessed routinely and presented in the MRI advice reports.

EVIDENCE

In the context of the IRFF Standard Revision 2.0 endangered, threatened and protected species (ETPs) are those species recognised by Icelandic legislation and/or binding international agreements to which the Icelandic authorities are party and binding international agreements as applicable in Icelandic jurisdiction.

As discussed previously, discarding of fish species is prohibited and there is a statutory requirement for skippers to record both the capture of fish and non-fish species such as seabirds and marine mammals. The e-logbook system as well as paper logbooks for smaller vessels include provisions for such information to be recorded. Observations are also recorded by Directorate fishery inspectors aboard fishing vessels and during bottom trawl, gillnet and longline surveys undertaken by the MFRI.

Vulnerable and ETP species Interactions

According to the Convention for the Protection of the Marine Environment of the North-East Atlantic or OSPAR Convention, as reported in the 2020 ICES Ecosystem report of the Icelandic Ecoregion²²² there are a number of threatened and declining species in Iceland. Interactions with ETP and vulnerable species are generally limited, updates of which have been reported in clause 3.1.

It is the determination of the Assessment Team that sufficient information is available to allow the potential effects of the Golden redfish fishery on species designated as ETPs to be determined; therefore the Icelandic Golden redfish fisheries are in full compliance with Clause 3.2.1.2 of Revision 2.0 of the IRFF Responsible Fisheries Management Standard.

Non-Conformance Number (if relevant)	NA

Form 9h Issue 1 August 2018

²²²https://www.ices.dk/sites/pub/Publication%20Reports/Advice/2020/2020/EcosystemOverview IcelandicWaters 2020.pdf

FAO-Based IRFM Programme	Icelandic Golden Redfish 1 st Surveillance Report (2021)

15.6 Clause 3.2.2.4				
Clause 3.2.2.4 Suitable steps shall be considered to avoid, minimize or mitigate encounters with endangered, threatened and protected species, as appropriate and relevant in the context of the unit of certification.				
Evidence Rating:	Low 🗌	Mediur	n 🗌	High 🔽
Non-Conformance:	Critical 🗌	Major 🔲	Minor	None 🗹
SUMMARY EVIDENCE The IRFF Standard Revision 2.0 defines endangered, threatened and protected species (ETPs) as: "Species recognised by Icelandic legislation and/or binding international agreements to which the Icelandic authorities are party. Binding international agreements as applicable in Icelandic jurisdiction." Suitable steps are considered to avoid, minimize or mitigate encounters with ETP species, as appropriate and relevant in the context of the Icelandic Golden redfish commercial fisheries. Examples of mitigation measures include the ban on directed fishing for Atlantic halibut, spiny dogfish, Porbeagle sharks and Basking shark and the creation of permanently closed areas to protect known occurrences of vulnerable cold water corals (Lophelia pertusa).				
Interactions with ETP and vulnerable species are generally limited, these have been assessed and reported in detail in the previous clause as well as clause 3.1. Recording of all marine mammals and seabirds in Elogbooks (by species and numbers) interactions/catches is a legal requirement since 2014 (Reg. 126/2014) ²²³ . A smartphone app has been developed and deployed in September 2020 by the Directorate of Fisheries, which aims to prioritise and make both reporting and identification of bycatch easier for small boat operators (e.g. gillnetters) in the fishery.				
Measures to minimize or mitigate ETP species interactions include the use of night settings, trailing balloons, scare lines and weighted lines in longline fisheries, recent trials of bycatch reduction devices in gillnet fisheries (e.g. banana pingers), the use of T90 nets, flying doors and rock hoppers on bottom trawlers to avoid habitat damage and impact on sensitive benthic biota such as corals, and real time, temporary and permanent areal closures (see clause 3.2.3 for details).				
Suitable steps are considered to avoid, minimize or mitigate encounters with ETP species, as appropriate and relevant in the context of the Icelandic Golden redfish commercial fisheries. For example, mitigation measures include the ban on directed fishing for Atlantic halibut, spiny dogfish, Porbeagle sharks and Basking shark and the creation of permanently closed areas to protect known occurrences of vulnerable cold water corals (<i>Lophelia pertusa</i>) ²²⁴ .				
the Icelandic Golden red mitigate encounters wit	of the Assessment Team t dfish commercial fisheries h ETP species; therefore the of Revision 2.0 of the IRFF	s, suitable steps a he Icelandic Gold	are considered t en redfish fisher	to avoid, minimize or ries are in full compli-

223 https://www.reglugerd.is/reglugerdir/eftir-raduneytum/sjavarutvegsraduneyti/nr/18967

Non-Conformance Number (if relevant)

Form 9h Issue 1 August 2018

NA

https://www.sciencedirect.com/science/article/pii/S0141113617303938

FAO-Based IRFM Programme	Icelandic Golden Redfish 1st Surveillance Report (2021)