

Iceland Responsible Fisheries Foundation (IRFF)

Iceland Responsible Fisheries Certification Programme



Icelandic Ling Commercial Fishery

2nd Surveillance Assessment Report

Certification Body (CB):	Global Trust Certification	
Assessment team:	Vito Romito, Lead Assessor Dankert Skagen, Assessor	
Fishery client:	Samtök fyrirtækja í sjávarútvegi (SFS) (Fisheries Iceland), The National Association of Small Boat Owners, Iceland (NASBO)	
Assessment Type:	Surveillance Assessment 2	
Report Code:	ICE/LIN/001.2/2021	
Report Date:	21 December 2021	

Global Trust Certification

Quayside Business Park, Mill Street, Dundalk, Co. Louth, Ireland. **T:** + 353 42 932 0912

E: ClientServicesie@nsf.org

Form 9h Issue 2 June 2021 Page 1 of 103



Foreword

The Iceland Responsible Fisheries (IRF) Certification Programme is based on articles and substantive criteria from the United Nations Food & Agriculture Organization (FAO) reference documents, FAO Code of Conduct for Responsible Fisheries (CCRF(1995)) as well as the FAO Guidelines for the Ecolabelling of Fish and Fishery Products from Marine Capture Fisheries (2005/2009).

A full description of the standard-setting arrangements, normative references and processes can be obtained from the Iceland Responsible Fisheries Foundation owns and operates the brand of Iceland Responsible Fisheries including the certification programme.

Form 9h Issue 2 June 2021 Page 2 of 103



1 Contents

Forew	vord	2
1	Contents	3
1.1	List of Figures	5
1.2	List of Tables	6
2	Glossary	7
3	Executive Summary	8
3.1	Assessment Team Details	8
3.2	Details of applicable IRF Documents	
4	Fishery Applicant Details	
5	Units of Certification	10
6	Assessment Process	
6.1	Surveillance Meetings	
7	Summary Findings	
7.1	Relevant changes to Legislation/Regulations and the Management Regime	
7.2	Stock status update	
7.3	Landings update	
7.4	Enforcement and Compliance update	
	7.4.1 Enforcement by Fiskistofa	
	7.4.2 Enforcement by the Icelandic Coast Guard	
7.5	Bycatch, habitat and ecosystem update	
	Associated species catch and bycatch to the fishery	
	Endangered, Threatened and Protected (ETP) and vulnerable species interactions	
	Context to the ling fishery. Some of the updates below are only partially relevant to the ling fishery becaus	_
	(cod) gillnets are responsible for the majority of issues relating to seabird and marine mammal bycatch, li from gillnet gear in the past 5 years have generally been limited, at around 6% of total	
	7.5.1.1 Habitat	
	7.5.1.2 Foodweb considerations	
7.6	Update on consistency to the fundamental clauses of the RFM Fishery Standard	
	ion 1. Fisheries Management	
5000	7.6.1 Clause 1.1 Fisheries Management System and Plan for Stock Assessment, Research, Advice ar	
	Controls 61	14 1141 7656
	7.6.2 Clause 1.2 Research and Assessment	62
	7.6.3 Clause 1.3 Stock under Consideration, Harvesting Policy and the Precautionary Approach	
	7.6.4 Clause 1.4 External Scientific Review	
	7.6.5 Clause 1.5 Advice and Decisions on TAC	65
Sect	ion 2. Compliance and Monitoring	
	7.6.6 Clause 2.1 Implementation, Compliance, Monitoring, Surveillance and Control	67
	7.6.7 Clause 2.2 Concordance between actual Catch and allowable Catch	71
	7.6.8 Clause 2.3 Monitoring and Control	73
Sect	ion 3. Ecosystem considerations	78
	7.6.9 Clause 3.1 Guiding Principle	78
	Associated species catch and bycatch to the fishery	78
	Endangered, Threatened and Protected (ETP) and vulnerable species interactions	
	Foodweb considerations	
	7.6.10 Clause 3.2 Specific Criteria	
8	Update on compliance and progress with non-conformances and agreed action plans	
	8.1.1 Update on Recommendations	
9	Recommendations for continued certification	
9.1	Certification Recommendation	
9.2	Certification Committee Determination	95



10	References	96
11	Appendices	103
11.1	. Appendix 1 – Assessment Team Bios	103
	11.1.1 Assassment Team Rios	102



1.1 List of Figures Figure 1 Screenshot of an o

Figure 1. Screenshot of an example of the map in Hafsjá. The colored fields are various closures. One (with ye	
outline in the West) has been marked, and the label at the bottom gives details of that regulation. The small	
are location of catches (all gears in this example).	
Figure 2. Geographical distribution (tonnes/square mile) of the Icelandic longline ling fishery since 200 reported in logbooks by the Icelandic fleet	22
Figure 3. Number of ling length measured and otoliths aged by gear and year Data from MFRI assessment re	
Figure 4. Location of samples and distribution of catches of ling	
Figure 5. Stations in the Spring groundfish survey. Colors indicate how the stations were decided	24
Figure 6. Area distribution (absolute and relative) of catches of ling in the spring survey.	
Figure 7. Historical retrospective results	
Figure 8. Main results in 2021 assessment.	
Figure 9. Spawning stock biomass recruitment relationship for ling in 5a. Uncertainty in recruitment and S	
indicated with 95% quantile intervals. The yellow vertical bar represents the distribution of Bloss. According	
the benchmark assessment in 2017	
Figure 10. Catches of ling by area.	
Figure 11. History of stock and exploitation according to the assessment in 2021	
Figure 12. Net transfer of quota to and from ling in the Icelandic ITQ system by fishing year. Between sp	
(upper): Positive values indicate a transfer of other species to ling, but negative values indicate a transfer of	
quota to other species. Between years (lower): Transfer of quota from given quota year to the next quota	_
	33
Figure 13. Overall number of ICG inspection from 1988 to 2021. Source: provided by the ICG during the rei	mote
audit, November 2021	
Figure 14. Air surveillance by four different Icelandic assets from 2016 to 2021. Samtals is the total. So	urce:
provided by the ICG during the remote audit, November 2021.	
Figure 15. Overview of ICG infringement reports in 2016-2021. Source: provided by the ICG during the rel	
audit, November 2021	
Figure 16. Icelandic cod harvest rate and biomass.	
Figure 17. Icelandic haddock harvest rate and biomass	
Figure 18. Icelandic saithe harvest rate and biomass.	
Figure 19. Icelandic golden redfish harvest rate and biomass	
Figure 20. Catches, and IS-SMH juvenile (≤30 cm) and biomass indices. Grey areas represent 95% Cl. Red horizontal control of the control of	
lines indicate average biomass indices for 2016–2018 and for 2019–2020 used in the advice calculations	
Figure 21. Greenland halibut harvest rate and biomass.	
Figure 22. Atlantic wolffish harvest rate and biomass.	
Figure 23. Greater silver smelt harvest rate and biomass	
Figure 24. Plaice harvest rate and biomass.	
Figure 25. Norway lobster harvest rate and biomass.	
Figure 26. Lemon sole harvest rate and biomass.	
Figure 29. Turk harvest rate and biomass.	
Figure 28. Tusk harvest rate and biomass	
Figure 30. Megrim. Total biomass indices (upper left) and harvestable biomass indices 40 cm) (upper, ri	
biomass indices of larger ind. 53 cm) (lower left) and juvenile abundance indices (≤20 cm) lower right from	
spring survey (blue) from 1985 and autumn survey (red) from 1996, along with the standard deviation	
Figure 31. Leaf scale gulper shark caught in the annual autumn survey, from 1995 to 2021	

Form 9h Issue 2 June 2021 Page 5 of 103



Figure 32. D. batis caught in the annual spring survey, from 1985 to 2021.	. 52
Figure 33. Dogfish caught in the annual spring survey, 1985 to 2021.	53
Figure 34. Greenland shark caught in the annual spring survey.	53
Figure 35. Spatial distribution of bottom-trawl effort (1000 kW hr) based on logbooks from trawl fishery target	ing
demersal fish, shrimp, and Norway lobster in 2000, 2008, 2012, and 2018.	. 55
Figure 36. MFRI overview of seabed mapping in Icelandic waters between 2000 and 2020. Sour	
https://www.hafogvatn.is/en/research/seabed-mapping	
Figure 37. Benthos recorded in the autumn Icelandic autumn groundfish survey in 2020. Number (kg) per tow	
Figure 38. Long term closures and selected fishing distribution around Iceland between 2009-2019	
Figure 39. Regulatory long-term closures in Iceland, all gear types. Red closures tend to be bottom trawl a	
sometime all gear closures. Yellow/orange boxes with internal lines near the coast (East, West and North We	
are longline closures. Open yellow/orange boxes south and southeast of Iceland are lobster trawl restricted are	
For details on each closure including dates and gear restrictions please click on each red box in the Atlas/	
website managed by Fiskistofa at http://atlas.lmi.is/mapview/?application=haf	
Figure 40. Bottom trawl effort in Iceland. Red areas indicate highest effort, yellow areas indicate medium effort.	
while blue dots indicate lower effort. Source: Atlas/GIS website managed by Fiskistofa	
http://atlas.lmi.is/mapview/?application=haf	
Figure 41. Main results of 2021 assessment, including historic retrospective deviations	
Figure 42. Overall number of ICG inspection from 1988 to 2021. Source: provided by the ICG during the rem	
audit, November 2021	
Figure 43. Air surveillance by four different Icelandic assets from 2016 to 2021. Samtals is the total. Sour	
provided by the ICG during the remote audit, November 2021	
Figure 44. Overview of ICG infringement reports in 2016-2021. Source: provided by the ICG during the rem	
audit, November 2021	
Figure 45. Spatial distribution of bottom-trawl effort (1000 kW hr) based on logbooks from trawl fishery target	
demersal fish, shrimp, and Norway lobster in 2000, 2008, 2012, and 2018.	
Figure 46. Benthos recorded in the autumn Icelandic autumn groundfish survey in 2020. Number (kg) per tow	
Figure 47. Long term closures and selected fishing distribution around Iceland between 2009-2019	83
1.2 List of Tables	
Table 1. Relevant GULF RFM program documents including applicable versions	8
Table 2. Applicant details.	9
Table 3. Unit of Certification (UoC).	10
Table 4. Summary of assessment meetings, 1st week of November 2021	. 11
Table 5. Reference points for Ling	28
Table 6. Recommended TAC, quotas and reported catches for Icelandic ling	32
Table 7. Short term closures in Iceland for the years 2018-2021.	36
Table 8. Directorate inspector days on fishing vessels (Source: Directorate of Fisheries, November 2021 rem	ote
audit)	37
Table 9. Fiskistofa suspected violations in 2020. Source: Fiskistofa 2020 Annual Report.	37
Table 10. Fiskistofa penalties and follow up for suspected violations in 2020. Source: Fiskistofa 2020 Ann	ual
Report	
Table 11. Status of bycatch and associated species in the common ling target and non-target fisheries	
Table 12. Precautionary and management reference points	
Table 13. Short term closures in Iceland for the years 2018-2021.	
Table 14. TACs and actual catches, according to MFRI (source: MFRI, 2021 advice)	. 73

Form 9h Issue 2 June 2021 Page 6 of 103



Glossary

AIS Automatic Identification System

B₄₊ Biomass of 4 years and older fish

B_{lim} The biomass limit reference point below which there is a high risk that recruitment will be impaired and that the stock could collapse

B_{loss} The biomass below which there is no historical record of recruitment

B_{MSY} SSB that is associated with Maximum Sustainable Yield (MSY)

B_{pa} Precautionary reference point designed to have a low probability of being below B_{lim}

EEZ Exclusive Economic Zone

EU European Union

ETP Endangered, Threatened and Protected species*
FAO United Nations Food and Agriculture Organization

Fishing mortality which in the long term will result in an average stock size at Blim

F_{max} Fishing mortality rate that maximizes equilibrium yield per recruit

F_{MGT} Management elected fishing mortality target/limit; usually specified in FMP

FMP Fishery Management Plan

F_{MSY} Fishing mortality which in the long term will result in an average stock size at B_{MSY}

F_{pa} Precautionary reference point for fishing mortality to avoid true fishing mortality being above F_{lim}

HCR Harvest Control rule

ICES International Council for the Exploration of the Sea

ICG Icelandic Coast Guard

ITQ Individual Transferable Quota

IUU Illegal, Unreported and Unregulated fishing

IWC International Whaling Commission

kt kilo tonnes

MCS Monitoring, Control and Surveillance
MII Ministry of Industries and Innovation

MFRI Marine and Freshwater Research Institute (formerly MRI)

MRI Marine Research Institute (now MFRI)

 $MSY \ B_{trigger} \ ICES \ MSY \ framework \ parameter \ that \ triggers \ advice \ on \ a \ reduced \ fishing \ mortality \ relative \ to \ F_{MSY}$

MSY Maximum Sustainable Yield; the largest average catch or yield that can continuously be taken from a stock under existing environmental conditions

NAFO Northwest Atlantic Fisheries Organisation

NAMMCO North Atlantic Marine Mammal Commission

NEAFC North East Atlantic Fisheries Commission

NPA National Program Action

NWWG North-Western Working Group (within ICES)

SSB Spawning stock biomass; total weight of all sexually mature fish in the stock

SSB_{MGT} Management elected SSB target/limit; usually specified in FMP

SSB_{trigger} SSB level that acts as a trigger when the stock fall below a certain level

TAC Total Allowable Catch

UN United Nations

VMEs Vulnerable Marine Ecosystems

VMS Vessel Monitoring System

Form 9h Issue 2 June 2021 Page 7 of 103

^{*}Species recognised by Icelandic legislation and/or binding international agreements to which the Icelandic authorities are party. Binding international agreements as applicable in Icelandic jurisdiction.



2 Executive Summary

This 2nd IRF surveillance audit was conducted in late 2021 by a team of two auditors, Vito Romito and Dankert Skagen, MD, whose experience, qualification and responsibilities has been detailed below in Section 3.1. These auditors also took part in the previous surveillance audit for this fishery. The site visits for the current surveillance were held remotely, due to Covid-19 travel restrictions. Video calls with the Client, industry, management, science and enforcement representatives were held on the 1st week of November 2021, to gather information on the fisheries under assessment, in addition to the desktop review part of the audit, and to discuss progress relative to any open non-conformances. This fishery audit was combined with the other 6 fisheries certified under the IRF program.

The fishery under assessment continues to remain in compliance with the IRF Standard Revision 2.0. Corrective actions and progress to close the active non-conformances are deemed to be on track. No new non-conformance has been identified during the 2nd surveillance activities. The Assessment Team recommends for the existing certification to be maintained.

2.1 Assessment Team Details

Vito Romito, Lead Assessor

NSF International/Global Trust Certification Ltd. Quayside Business Centre, Dundalk, Co. Louth, Ireland.

T: +353 (0)42 9320912 E-mail: vromito@nsf.org

Dankert Skagen, MD, Assessor

Fisheries Science Consultant Fjellveien 96, 5019 Bergen, Norway

Website: www.dwsk.net

The Assessment Team for this assessment was as follows; further details are provided in Appendix 1):

- Vito Romito Lead Assessor, responsible for Section 2 (Compliance and Monitoring) and Section 3 (Ecosystem Considerations).
- Dankert Skagen Assessor, responsible for Section 1 Fisheries Management (which includes requirements on harvest control rule and policy, stock assessment and status, advice and decisions on TAC).

2.2 Details of applicable IRF Documents

This assessment was conducted according to the relevant program documents outlined in Table 1 below.

Table 1. Relevant GULF RFM program documents including applicable versions.

Document title	Version number, Issue Date	Usage
IRF Responsible Fisheries Management Standard Revision 2.0	Revision 2.0, June 2016	Standard
IRF Certification Requirements Revision 1.2	Version 1.2, October 2018	Process

Form 9h Issue 2 June 2021 Page 8 of 103



3 Fishery Applicant Details

Table 2. Applicant details.			
Applicant Contact Information			
Organisation/Company Name: Samtök		Samtök fyrirtækja í sjávarútvegi (SFS) (Fisheries Iceland)	
Date:		November 2020	
Address:	Building:		
	Street:	Borgartún 35	
	City:	Reykjavík	
	Country:	Iceland	
	Postal Code:		
Phone:		(354) 591 0300	
Web:		www.sfs.is	
Contact pers	on:	Heiðrún Lind Marteinsdóttir	
Position:		CEO	
E-mail Addre	ess	heidrun@sfs.is	
Applicant Co	ntact Information		
Organisation	/Company Name:	The National Association of Small Boat Owners, Iceland (NASBO)	
Date:		November 2020	
Address:	Building:		
	Street:	Hverfisgötu 105	
	City:	101 Reykjavik	
	Country:	Iceland	
Postal Code:		IS-101	
Phone:		(354) 552 7922	
Web:		www.smabatar.is	
Contact person:		Örn Pálsson	
Position:		Managing Director	
E-mail Address		orn@smabatar.is	

Form 9h Issue 2 June 2021 Page 9 of 103



4 Units of Certification

The Unit of Certification (i.e., what is covered by the fishery certificate) is as described in Table 3 below.

Table 3. Unit	Table 3. Unit of Certification (UoC).		
Common name		Common ling (Langa)	
Species:	(ENG and ISL):		
	Latin name:	Molva molva	
Geographical A	Area(s)	Iceland 200-mile EEZ within FAO Fishing Area 27	
Stock(s)		Ling in ICES Division 5.a (Iceland grounds)	
Management	System	Ministry of Industries and Innovation (Iceland)	
		Longline;	
		Demersal trawl;	
		Nephrops trawl;	
Fishing gear(s)	/method(s)	Gillnet;	
		Danish seine;	
		Hook-and-line by small vessels;	
		Gears from other Icelandic fisheries legally landing ling*	
Client Group		Samtök fyrirtækja í sjávarútvegi (SFS) (Fisheries Iceland), The National	
Client Group		Association of Small Boat Owners, Iceland (NASBO)	

Form 9h Issue 2 June 2021 Page 10 of 103



5 Assessment Process

This Assessment constitutes a summary evaluation of the applicant fisheries' continuing conformance (or not) to the relevant IRF Fisheries Standard and Scheme Requirements.

Surveillance audits are required to consider all sections of the IRF Standard, although this may take the form of a summary of relevant and new information that demonstrates the level of conformity to the criteria.

IRF surveillance audits are required to include:

- Compliance and progress of the fishery, specific to agreed corrective action plans against non-conformances raised in the initial certification or subsequent surveillance reports.
 - o Sufficient detail on progress and evidence of close out shall be presented in surveillance reports.
- Changes in the management regime and processes that may affect the outcome of certification.
- New information on the status of stocks from recent survey, assessment and other information of a scientific basis that may affect the outcome of certification.
- Continued compliance with the IRF Standard.

Where areas of new non-conformity arise, these shall be managed in accordance with the Certification Requirements for assigning non-conformances.

5.1 Surveillance Meetings

The table below provides information about the remote site visit meetings held on the 1st week of November 2021 for the combined audit of the Icelandic cod, haddock, saithe, Golden redfish, common ling, tusk and summer spawning herring commercial fisheries.

Table 4. Summary of assessment meetings, 1 st week of November 2021.		
Meeting Date and Location	Personnel	Areas of discussion/agenda points
Date: 01st of November 2021 Location: Remote, Video Call	The Client (opening meeting): Kristján Þórarinsson, Fisheries Iceland; Finnur Gardarsson, IRF Foundation. GT Assessment Team: Vito Romito Dankert Skagen	 Brief review or key highlights of the 2020/2021 fishing season for cod, haddock, saithe, golden redfish, ling, tusk and ISS herring. Any key issues or updates from an industry perspective? Issues with/changes resulting from Covid pandemic? Any significant changes in the management system, key laws or regulations in the past 12 months? Cod 2021 benchmark / SSB downward and F upward revision. Any updates from the day to day operations of the large and small fleet sectors? Plans for revisiting/updating Fishery Management Plans? Non-Conforming Areas and Corrective Actions Corrective Action relating to Non-Conformance 1: Although required by legislation, there is evidence of extensive non-reporting/under-reporting of seabirds and marine mammals bycatch such that the Assessment Team cannot be confident that catch amounts by species and fishing area (of marine mammals and seabirds) are estimated and continually recorded in fishing logbooks. Regarding NC 1, what are the updates, new information or developments addressing the issue? Corrective Action relating to Non-Conformance 2: There is insufficient evidence that adverse impacts of the cod, haddock and saithe fisheries on the following ecosystem components: Spotted wolffish, and; Common loon are being considered and appropriately assessed and effectively addressed, consistent with the precautionary approach.

Form 9h Issue 2 June 2021 Page 11 of 103



- Regarding NC 2, what are the key developments regarding a) spotted wolffish (e.g. relating to research activities and/or live releases in the fishery)? In the last audit a potential recovery plan was discussed, as well as age reading and survival experiments in Icelandic waters. What are the updates? Has spotted wolffish been released in the past season? Catches in 2020/2021 were 1,300 t against a TAC of 314 t. Can we confirm if the excess catch (over the TAC) has been released alive and where is that recorded (the Fiskistofa website only reports total catch https://www.fiskistofa.is/veidar/aflaupplysingar/afliallartegundir/) As for b) the common loon element, what are the updates for the species? Is there any new data on this species abundance or bycatch in gillnet and longline gear? Any recent updates relating to the smartphone app deployed to facilitate recording of marine mammal and seabirds' bycatch in smaller vessels? Any thoughts on this system? Feedback from the small vessel sector about implementation? Is it helping collect bycatch information? Updates on the use of use bycatch mitigation measures on longline fisheries (e.g. tori lines, night settings, acoustic devices) for gillnetters (e.g. pingers trials, actual deployment, other) and for trawlers (escape panels, excluder devices, bobbins, rock hoppers) or equivalent practices? To what extent are such bycatch reduction devices / practices used in these fisheries? Updates? Any other changes or updates of mention for the 7 fisheries in question that may relate to day to day operations and industry activities, management, research, assessment and advice, or mitigation of ecosystem effects of fisheries we should discuss? Enforcement Laws and Regulations. In the past 12 months, have there been any significant amendments or changes to Icelandic fisheries laws / regulations with a Björgólfur H. Ingason, bearing on enforcement activities? Has the level of resources and monitoring effort remained similar/changed in past 1-2 years? Have there been changes over the 2020/2021 season in the systems or patrolling vessels/assets used for enforcement (i.e. new vessels or other)? Asgrimsson, Chief of How many airborne fisheries patrol hours have been conducted over the last fishing Operations, Icelandic Any other updates regarding enforcement assets (e.g. drones)? Use other electronic reporting systems? Boardings rate and type/ number of violations recorded (most recent year/season)? What are the most commonly occurring violations? Is enforcement data available by gear type or fishery (i.e. for cod, haddock, saithe, golden redfish, ling, tusk, herring under assessment)? Foreign vessels boarded? Could you please provide us with tables/figures for this information as done in past years? How many prosecutions and reprimands made against skippers did these activities (overall enforcement activities) result in? Could you please provide us with
- GT Assessment Team: Vito Romito Dankert Skagen

Icelandic Coast

Chief controller,

Icelandic Coast

Guard:

Guard:

Asgrimur L.

Coast Guard.

Date:

2021

call

Location:

2nd November

Remote, Video

- tables/figures for this information as done in past years?
- Are there many violations of fishermen fishing over their TAC?
- Enforcement of, and levels of compliance with, logbook reporting of interactions/bycatch between seabirds and marine mammal (especially in gillnets, longlines and trawl gear)? Is the new app in use in small vessels effective for catch recording? Updates and changes in the past 1-2 years? Any prosecutions for failing to report bycatch?
- Spotted wolffish can now be released after capture as per new 2020 regulation. Are fishermen reporting released vs retained spotted wolffish separately in the logbooks?
- Have there been any major changes in overall violation/compliance rate in the past 2-3 years?
- What is checked when vessels are boarded (gear specs, catch composition, logbook vs actual catches, other)?
- Reporting requirements and or issues with lost fishing gear (e.g. longline, gillnets)?

Form 9h Issue 2 June 2021 Page 12 of 103



	 Any changes to the range of monetary and operational penalties for infractions to fisheries regulations? Are there any repeating offenders in Icelandic waters? Any instances of serious IUU fishing by Icelandic or foreign vessels in the past 2-3 years?
Date: 2 nd November 2021	 Any instances of serious IUU fishing by Icelandic or foreign vessels in the past 2-3

Form 9h Issue 2 June 2021 Page 13 of 103



- Act No. 57/1996 empowers the Fisheries Directorate to monitor all weighing by a weighing license holder for a period of up to six weeks in cases where monitoring of the weighing license holder by the Directorate detects a significant deviation of the percentage of ice in the vessel's catch in a particular fish species, compared to the average ice percentage for that vessel, has this measured been applied in 2020/21? Are there examples of this?
- Non-Conforming areas and Corrective Actions
- Corrective Action relating to Non-Conformance 1 (applicable to all certified fisheries): Although required by legislation, there is evidence of extensive non-reporting/under-reporting of seabirds and marine mammals bycatch such that the Assessment Team cannot be confident that catch amounts by species and fishing area (of marine mammals and seabirds) are estimated and continually recorded in fishing logbooks. Regarding NC 1, are there updates, new information or developments addressing the issue?
- Any recent updates relating to the smartphone app deployed to facilitate recording of marine mammal and seabirds' bycatch in smaller vessels? Any thoughts on this system? Feedback from fishermen? Is it helping collect bycatch information? Has the compliance of fishermen recording of such interactions improved? Do you see more reports of such non-fish species?
- Corrective Action relating to Non-Conformance 2: There is insufficient evidence that adverse impacts of the cod, haddock and saithe fisheries on the following ecosystem components:
 - Spotted wolffish, and;
 - Common loon

are being considered and appropriately assessed and effectively addressed, consistent with the precautionary approach.

Regarding Spotted wolffish: Has spotted wolffish been released in the past season? Catches in 2020/2021 were 1,300 t against a TAC of 314 t. Can we confirm if the excess catch (over the TAC) has been released alive and where is that recorded (the Fiskistofa website only reports total catch but we don't see

https://www.fiskistofa.is/veidar/aflaupplysingar/afliallartegundir/)

- According to section 2 of Act no. 57/1996, concerning the treatment of commercial marine stocks, discard of catches is prohibited. However, minor exceptions include: a) Non-value catches and b) Heads and other refuse from working or processing. What species or species groups are considered non value catches?
- Collaboration between the Coast Guard and Fiskistofa relating to fisheries monitoring and enforcement activities. Updates for the past 12-18 months?
- Updates on the use of use bycatch mitigation measures on longline fisheries (e.g. tori lines, night settings, acoustic devices) for gillnetters (e.g. pingers trials, actual deployment, other) and for trawlers (escape panels, excluder devices, bobbins, rock hoppers) or equivalent practices? To what extent are such bycatch reduction devices / practices used in these fisheries? Updates?
- Any other changes or updates of mention for the 7 fisheries in question that may relate to day to day operations and monitoring activities, from a Fiskistofa perspective that we should discuss?
- AOB

Form 9h Issue 2 June 2021 Page 14 of 103



Date: 04th November 2021 Marine and Freshwater Research Institute (MFRI):

Location: Remote, Video call Gudmundur Thordarson, Head of Demersal Division, MFRI;

Bjarki Elvarsson, Senior Scientist, MFRI.

GT Assessment Team: Vito Romito Dankert Skagen

- Cod 2021 benchmark / SSB downward and F upward revision.
- Cod: News about stock diversity and metapopulation ideas?
- Cod: Revision of assessment method etc. Points you want to highlight? More revisions to come?
- Cod: Is the catch stabilizer still used if SSB < SSBtrigger? According to the evaluation report (WKICECOD) it is not, but in all official statements it always applies.
- Benchmarks and revisions of management plans. What are the plans now 'after' the pandemic? Herring and redfish in particular.
- Tusk: Retro problem further understanding?
- Ling. The historical retro in both the ICES and MFRI advise shows a quite large downward adjustment of biomass and upwards revision of mortality. The analytic retro looks much nicer. How come?
- Sathe: Why has the fishing area shifted (SW NW)? Fleet behavior or stock change?
- Herring: How confident are you that there is a strong year class coming in?
- Herring: Have you sufficient understanding of the retro-problems in the past to be able to take action if that becomes a problem again.
- Redfish: Recruitment failure thoughts about why?
- Discards new studies? Plans for alternative approaches??
- Transfer of quotas between years and between species: Are there thoughts about how to balance practicality with precautionary approach? Better ways to protect vulnerable species? Plans to amend the rules?
- Non Conformances (NCs): 2 NCs were identified in previous IRF Full Assessments or carried over from the 4th Surveillance cycle in 2018.
- Non Conformance 1: Although required by legislation, there is evidence of extensive non-reporting/under-reporting of seabirds and marine mammals bycatch such that the Assessment Team cannot be confident that catch amounts by species and fishing area (of marine mammals and seabirds) are estimated and continually recorded in fishing logbooks.
- Regarding NC 1, what are the updates and developments addressing the issue for 2021?
- Any recent updates relating to the smartphone app deployed to facilitate recording of marine mammal and seabirds' bycatch in smaller vessels? Any thoughts on this system?
 Feedback from fishermen? Is it helping collect bycatch information?
- Non Conformance 2: There is insufficient evidence that adverse impacts of the cod, haddock and saithe fisheries on the following ecosystem components:
 Spotted wolffish, and;

Common loon

are being considered and appropriately assessed and effectively addressed, consistent with the precautionary approach.

- Regarding NC 2, what are the key developments regarding spotted wolffish (e.g. relating to research activities and/or live releases in the fishery)? In the last audit a potential recovery plan was discussed, as well as age reading and survival experiments in Icelandic waters. What are the updates? Has spotted wolffish been released in the past season? Catches in 2020/2021 were 1,300 t against a TAC of 314 t. Can we confirm if the excess catch (over the TAC) has been released alive and where is there a record of it (the Fiskistofa website only reports total catch https://www.fiskistofa.is/veidar/aflaupplysingar/afliallartegundir/)?
- Furthermore, are there any updates relating to common loon in terms of population research or bycatch information?
- Recent known interactions between the fisheries under assessment and the following: basking sharks and leafscale gulper sharks?
- Can the assessment team be provided with total catch in numbers of Grey skate (*Dipturus flossada / batis*) for the latest available MFRI survey? Any additional updates on the state of this endangered species / complex?
- What survey abundance or status updates can be provided regarding vulnerable/ETP species: 1) dogfish, 2) Greenland shark and 3) porbeagle shark?
- Have there been any recent interactions with Blue whales and Northern right whales for the fisheries under assessment?

Form 9h Issue 2 June 2021 Page 15 of 103



Date: Osth Off November 2021 The Client (closing meeting): Kristján Pórarinsson, Fisheries Iceland;	 Updates on the use of use bycatch mitigation measures on longline fisheries (e.g. tori lines, night settings, acoustic devices) for gillnetters (e.g. pingers trials, actual deployment, other) and for trawlers (escape panels, excluder devices, bobbins, rock hoppers) or equivalent practices? To what extent are such bycatch reduction devices / practices used in these fisheries? Harbour porpoise updates in Iceland (e.g. surveys), status and management? Do you have updated bycatch information in Icelandic fisheries (e.g. cod gillnets, lumpfish nets, other gear) of harbour porpoise, harbour seals, grey seals, harp, ringed, hooded and bearded seals for 2020-2021? (we already have data you provided at the previous audit for 2016-2019) Do you have updated bycatch information in Icelandic fisheries (e.g. cod gillnets, lumpfish nets, longliners, purse seiners) relating to seabird bycatch for 2020-2021? (we already have data you provided at the previous audit for 2016-2019) Any updated MFRI or other reports on the by-catch of seabirds and marine mammals in Icelandic fisheries (not specifically relating to lumpfish)? Coral areas. Any research updates or new closures (proposed or implemented) in the past 12-18 months? Bycatch of deep water sponges are recorded during bi-annual groundfish surveys allowing managers to estimate the distribution of mass sponge occurrences. Any research updates? Any updates on new closures in the past 12-18 months? Mapping the distribution of benthic assemblages and habitats which are considered to be sensitive to trawling disturbances. Such information was deemed important in order to predict which species and habitats are at risk of being damaged by fishing activities and for the protection of important marine habitats in the future. Since the publication of the Vulnerable Marine Ecosystem NovasArc report in 2019 have there been additional research activities or plans to reflect and address t
--	--

Form 9h Issue 2 June 2021 Page 16 of 103



6 Summary Findings

6.1 Relevant changes to Legislation/Regulations and the Management Regime

Fisheries legislation

Iceland has an established Marine Policy and a structured management system¹ covering all commercial species, including ling². There is a principal Act (*last amendment No 116/2006*)³ and a number of supporting Acts and Regulations for the management of the fishery.⁴ Article 1 in the principal act states the overall objective for Icelandic fisheries management: The exploitable marine stocks of the Icelandic fishing banks are the common property of the Icelandic nation. The objective of this Act is to promote their conservation and efficient utilisation, thereby ensuring stable employment and settlement throughout Iceland.

Institutions

There are a number of inter-related government agencies within the system under the direction of the Ministry of Industries and Innovation which has ultimate responsibility. The Ministry of Industries and Innovation⁵ in Iceland is the principal management organization responsible for Icelandic fisheries and has the ultimate responsibility for fisheries management. They act according to law issued by the parliament (Alþingi), and according to advice from the Marine and Freshwater Research Institute (MFRI). The executive body is the Fisheries Directorate (Fiskistofa)⁶, which is responsible for the implementation of Fishery Regulations on behalf of the Ministry. Key functions of the Directorate of Fisheries include: Implementation of regulations, collection and collation of fishery catch data, managing and policing the Icelandic ITQ system and supporting research, survey work and Coastguard surveillance activities. The Icelandic Coast Guard⁷ is responsible for control at sea, both of the catches and the quality of the vessels. It performs sea and air patrols and monitoring of fishing within the Icelandic zone. It also operates the Icelandic Maritime Traffic Service within its operations centre which has a key role in ensuring safety at sea, but can also take action if the behaviour of a fishing vessels is unusual. The Marine and Freshwater Research Institute (MFRI)⁸ conducts a wide range of marine research and provides the Ministry with scientific advice. MFRI has wide international cooperation in all major fields of marine science, as indicated by its publication record⁹.

TAC and ITQ system

Limiting the total annual catch of ling is achieved primarily by an annual TAC. The TAC is set by the Ministry taking advice from MFRI, which is responsible for collecting and analysing scientific data on the stock. Management also includes for a for consultation with stakeholders.

The MFRI advice is based on calculations done within the framework of ICES (The International Council for Exploration of the Sea) by the ICES Deep Sea Working Group (WGDEEP), according to standards approved by ICES

Form 9h Issue 2 June 2021 Page 17 of 103

¹ http://www.fiskistofa.is/english/fisheries-management/

² https://www.government.is/topics/business-and-industry/fisheries-in-iceland/

and

https://www.government.is/topics/business-and-industry/fisheries-in-iceland/fisheries-management/

³ https://www.althingi.is/lagas/nuna/2006116.html

⁴ https://simplebooklet.com/stjrnfiskveia20212022lgogreglugerir

⁵ http://eng.atvinnuvegaraduneyti.is/

⁶ http://www.fiskistofa.is/english

⁷ http://www.lhg.is/english

⁸ https://www.hafogvatn.is

⁹ https://www.hafogvatn.is/is/midlun/utgafa/ritaskra



in regular benchmark assessments¹⁰. ICES provides advice, which normally, but not necessarily is followed by MFRI and subsequently by the Ministry. The ministry also seeks advice from ICES on management plans.

In 2020, because of the ongoing Covid 19 epidemic, the advice was made by MFRI according to the management plan, based on an assessment performed by MFRI following ICES standards, without involving ICES. In 2021, the normal procedure was resumed.

There is a management plan in place for most commercial stocks in Iceland, including ling, with a general objective stated as: The management strategy for Icelandic fish stocks, in general, is to maintain the exploitation rate at the level which is consistent with the Precautionary Approach and that generates maximum sustainable yield (MSY) in the long term. When harvest rules have been established in a management plan, as for ling, the Ministry recognizes an obligation to set the TAC accordingly. The current management plan for ling was introduced in 2017 after having been examined and approved by ICES. 12, The plan is publicly available 13.

The total annual TAC is distributed on vessels as individual transferable quotas (ITQ), managed by the Directorate. The ITQ system has evolved gradually in Icelandic fisheries management and was fully implemented in 1990. The legal basis for the ITQ system is the principal fisheries management act (116/2006)¹⁴. The main elements are:

- 1 Each vessel is assigned a quota share (%) in each stock, initially based primarily on catch history over a reference period.
- The annual allowable catch for each vessel from each stock is obtained by multiplying the TAC of the year and the vessel's quota share (as a proportion).

Quotas can be transferred between vessels; this applies both to quota shares and annual catch allotments. For most stocks, including ling, quotas can also be transferred between years and between species, within limits. Quota transfer is intended to promote rationalisation and thus increase profitability in the industry as well as reducing the incentive for discarding, but there has been concern that it can be used to legalize over-exploitation of vulnerable but valuable species. An overview of the system is provided in Agnarson & al, 2016¹⁵. A recent study of the transfer system in Iceland¹⁶ describes the performance of this system in detail and conclude that 'The trend toward individual quota and discard bans presents a challenge for mixed fisheries: how to avoid widespread underutilization of quota due to choking effects of individual species for which quota is exhausted. Iceland's demersal fishery has met this challenge using the most elaborate set of balancing mechanisms in the world......The absence of persistent overfishing of individual stocks is attributed to limits that have been tightened over time and are very strict for the primary target species. These results highlight the potential for balancing mechanisms to facilitate sustainable exploitation of distinct interconnected resources and the importance of adapting implementation to local circumstances.'

Control of landings

All fish that is caught (with very few exceptions) has to be landed and the landings have to take place in authorized

Form 9h Issue 2 June 2021 Page 18 of 103

^{10 &}lt;a href="https://www.ices.dk/sites/pub/Publication%20Reports/Expert%20Group%20Report/acom/2017/WKICEMSE/wkicemse">https://www.ices.dk/sites/pub/Publication%20Reports/Expert%20Group%20Report/acom/2017/WKICEMSE/wkicemse 2017.p

¹¹ https://www.government.is/topics/business-and-industry/fisheries-in-iceland/

¹² http://www.ices.dk/sites/pub/Publication%20Reports/Advice/2017/Special_requests/Iceland.2017.09.pdf

^{13 &}lt;a href="https://www.government.is/topics/business-and-industry/fisheries-in-iceland/">https://www.government.is/topics/business-and-industry/fisheries-in-iceland/

https://www.althingi.is/lagas/nuna/2006116.html

^{15 &}lt;a href="https://www.sciencedirect.com/science/article/pii/S0308597X16302238">https://www.sciencedirect.com/science/article/pii/S0308597X16302238

¹⁶ Oostdijk & al: www.pnas.org/cgi/doi/10.1073/pnas.2008001117



ports and weighed by authorized weighers¹⁷. These landings are reported to the Directorate and are the primary source of catch data. All landings have to be accounted against a quota. If the vessel does not have a quota for a landing, it has to buy one, and there is an efficient market for buying and selling quotas. To reduce the incentive for high-grading, undersized fish that is caught has to be sold. Only part of the catch is subtracted from the quota. The fisher gets a strongly reduced price and the surplus goes to a fund to promote scientific work of the MFRI.

General fishing permits are of two types, a general fishing permit with a catch quota and a general fishing permit with a hook-and-line catch quota. In addition, parts of the total TAC is set aside for special purposes (for example Strandveidar¹⁸, Bygdakvoti¹⁹), mostly to support local communities and small scale fisheries.

Log books are compulsory, and recently, only electronic logbooks (or mobile phone apps) are accepted²⁰. The fishing year in Iceland runs from 1st September - 31st August.

Protective measures

These include area closures (temporary and permanent) and gear restrictions. There is an extensive system of area closures that are to a large extent, but not exclusively, designed to avoid exploitation of cod at the spawning grounds in the spawning season and to avoid catching juvenile fish. Closures can be permanent or temporary. Permanent closures are according to regulations by the Ministry and can be valid for parts of the year or the whole year. They are intended to protect spawning grounds, nursery areas, vulnerable habitats etc. and most of them have been in place for many years (Figure 1). The latest revision was in 2019²¹. The Directorate has recently launched a map solution (Hafsjá) to inform about all closures (permanent and short term) as well as other information (Figure 1)²².

-

and

^{17 &}lt;a href="https://www.reglugerd.is/reglugerdir/eftir-raduneytum/sjavarutvegsraduneyti/nr/20213">https://www.reglugerd.is/reglugerdir/eftir-raduneytum/sjavarutvegsraduneyti/nr/20213

^{18 &}lt;a href="https://www.fiskistofa.is/fiskveidistjorn/umfiskveidistjornunarkerfid/strandveidar/">https://www.fiskistofa.is/fiskveidistjorn/umfiskveidistjornunarkerfid/strandveidar/

¹⁹ https://www.fiskistofa.is/veidar/aflaheimildir/byggdakvoti/

^{20 &}lt;a href="https://www.fiskistofa.is/fiskveidistjorn/afladagbaekur/">https://www.fiskistofa.is/fiskveidistjorn/afladagbaekur/

^{21 &}lt;a href="https://www.reglugerd.is/reglugerdir/eftir-raduneytum/atvinnuvega--og-nyskopunarraduneyti/nr/21660">https://www.reglugerd.is/reglugerdir/eftir-raduneytum/atvinnuvega--og-nyskopunarraduneyti/nr/21660

https://www.reglugerd.is/reglugerdir/eftir-raduneytum/atvinnuvega--og-nyskopunarraduneyti/nr/21661 http://atlas.lmi.is/mapview/?application=haf



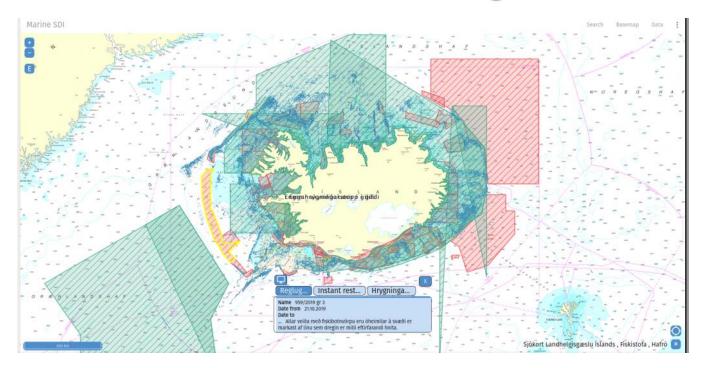


Figure 1. Screenshot of an example of the map in Hafsjá. The colored fields are various closures. One (with yellow outline in the West) has been marked, and the label at the bottom gives details of that regulation. The small dots are location of catches (all gears in this example).

Temporary closures are as a rule triggered by reports from the Coast Guard, Directorate or others of too much undersized fish. Recently in 2020, the Directorate has taken over the administration of these closures from the MFRI. Such closures are introduced on short notice (hours) and are valid for 3 weeks. They are published on the website of the Directorate, and shown in the Hafsjá map.

There are mesh size regulations in place to protect juveniles; the standard mesh size in trawl is 135 mm²³. If undersized fish are caught, they have to be landed. Special rules apply for payment to encourage landing, but discourage catching of undersized fish.

Discards are prohibited in Iceland.²⁴ Discards are not included in the assessment and are considered to be small. To some extent they are monitored, mostly for cod and haddock. Studies by MRI indicate that discards of ling (and of tusk) are very small (<1% by number, <0.5% by weight)²⁵.

International relations

Policies incorporate a number of International Agreements and declarations ²⁶, including; UN Convention of the Law of the Sea, Agenda 21 of the Rio Declaration, FAO Code of Conduct for Responsible Fisheries and the

Form 9h Issue 2 June 2021 Page 20 of 103

²³ Mesh size regulations: https://www.reglugerd.is/reglugerdir/eftir-raduneytum/atvinnuvega--og-nyskopunarraduneyti/nr/4032

²⁴ https://www.althingi.is/lagas/nuna/1996057.html

²⁵ Thordarson, G. (2011) Estimates of tusk and ling discards in the Icelandic longline fishery. WGDEEP-2011:WD02: http://www.ices.dk/sites/pub/Publication%20Reports/Expert%20Group%20Report/acom/2011/WGDEEP/wgdeep Annex02 WorkingDocuments 2011.pdf; pages 10-18

^{26 &}lt;a href="https://www.government.is/topics/business-and-industry/fisheries-in-iceland/international-policy/">https://www.government.is/topics/business-and-industry/fisheries-in-iceland/international-policy/



International Plan of Action to prevent, deter and eliminate Illegal, Unregulated and Unreported Fishing. Iceland has broad international scientific cooperation through organisations such as the Northeast Atlantic Fisheries Commission (NEAFC)²⁷, the Northwest Atlantic Fisheries Organization (NAFO)²⁸, and the North Atlantic Marine Mammal Commission (NAMMCO)²⁹. Icelandic scientists have been involved in many international projects arranged by these organizations and in co-operative projects with research institutes and universities.

6.2 Stock status update

Stock identity

The assessment unit as defined by ICES covers ICES Division 5a, which for practical purposes is similar to the Icelandic economic zone. Ling is spread over far wider areas. The stock structure is poorly known, but substantial migrations between the main areas of occurrence is regarded as quite unlikely³⁰. More recent genetic studies support the perception of Icelandic ling as a separate management unit³¹.

Ling reaches sexual maturity at the age of 5-8 years and 60-80 cm total length. It spawns in May and June mostly along the edges of the south, southwest and west of the Icelandic continental shelf. The fishery occurs all around Iceland, but mostly in the West and South-West, where also the abundance in the survey is the highest.

Assessment method

The assessment is done with the Gadget software³², which has a combined age-length disaggregated forward projecting population model that is fitted to observations by the maximum likelihood approach. As such, it is versatile with respect to which data to use, but the data must be sufficient both in content and in quality to reliably estimate the key model parameters that characterize the time course of stock abundance and mortality. The method was approved for ling by ICES at a combined benchmark and management plan evaluation in 2017³³, which implies that the data were regarded as sufficient for the method. Nevertheless, as described below, the assessment in absolute numbers is rather unstable. A detailed description of the method and the data that go into the assessment is found in the ICES Stock Annex for Ling (*Molva molva*) in Icelandic waters³⁴.

Assessment data

The main data that go into the assessment are catch statistics, including catch in numbers by length, age-length keys, life history data from the fisheries, and stock abundance measurement by length class from a bottom trawl survey in the spring. The commercial landings are modelled by fleet, starting in 1982, with a selection pattern described by a logistic function and the total catch in tonnes specified for each quarter. The survey (1985 onwards) is modelled as one fleet with constant effort and a non-parametric selection pattern that is estimated for each

```
27 <a href="http://www.neafc.org/">http://www.neafc.org/</a>
```

33

Form 9h Issue 2 June 2021 Page 21 of 103

^{28 &}lt;a href="http://www.nafo.int/">http://www.nafo.int/

^{29 &}lt;a href="http://www.nammco.no/">http://www.nammco.no/

 $^{{\}bf 30_http://www.ices.dk/sites/pub/Publication\%20Reports/Expert\%20Group\%20Report/acom/2007/WGDEEP/Sec-04- \\ \underline{\%20Stock\%20Identity.pdf}$

³¹ Blanco Gonzalez, E., Knutsen, H., Jorde, P. E., Glover, K. A., and Bergstad, O. A. (2015). Genetic analyses of ling (Molva molva) in the Northeast Atlantic reveal patterns relevant to stock assessments and management advice. – ICES Journal of Marine Science, 72: 635 – 641.

^{32 &}lt;a href="https://gadget-framework.github.io/gadget2/">https://gadget-framework.github.io/gadget2/

http://www.ices.dk/sites/pub/Publication%20Reports/Expert%20Group%20Report/acom/2017/WKICEMSE/wkicemse 2017.pd

³⁴ http://www.ices.dk/sites/pub/Publication%20Reports/Stock%20Annexes/2017/lin.27.5a SA.pdf



length group (one 10 cm length group). A fixed natural mortality (0.15) is assumed.

Catch data. The data collection routines, sampling and surveys have remained unaltered for many years, and there are no changes this year. The fishery for ling is conducted mostly with long line (65%), mostly at depths less than 300 m and trawl (20%), mostly at depths less than 500 meters. The area of distribution of the fishery (Figure 2) largely reflects the distribution of the stock as seen in the spring survey (Figure 5). All catches of ling (as well as all other commercial fish) have to be landed in authorized ports and weighed by authorized weighers. These landings are reported to the Directorate and are the primary source of catch data.

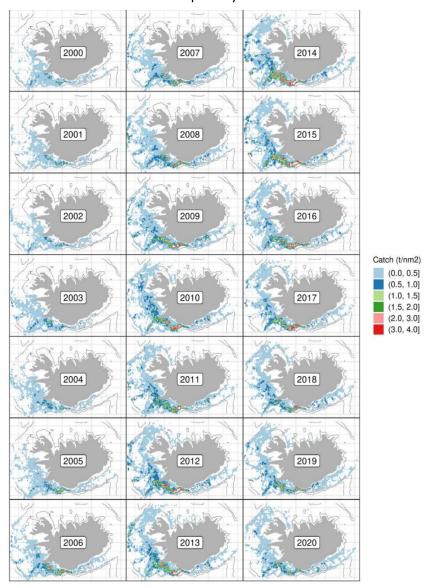


Figure 2. Geographical distribution (tonnes/square mile) of the Icelandic longline ling fishery since 2000 as reported in logbooks by the Icelandic fleet.

Form 9h Issue 2 June 2021 Page 22 of 103

^{35 &}lt;a href="https://www.reglugerd.is/reglugerdir/eftir-raduneytum/sjavarutvegsraduneyti/nr/20213">https://www.reglugerd.is/reglugerdir/eftir-raduneytum/sjavarutvegsraduneyti/nr/20213



Biological samples from the catch are taken at sea by the fishermen or in the harbours by people from MFRI and/or inspectors from the Directorate of Fisheries. The samples are analysed by MFRI. The general process of the sampling strategy is to take one sample of ling, each consisting of 150 fish, for every 180 t landed. Otoliths are extracted from 50 fish which are also length measured and weighed gutted. Figure 3 shows the number of length measured and aged (otoliths) individuals and Figure 4 shows the positions of the samples together with the area distributions of the catches. In most cases ling are landed gutted so it not possible to determine sex and maturity, but if a sample is ungutted, sex and maturity is recorded. The number measured and aged has gone down, but according to MFRI³⁶, the sampling is considered sufficient for the purpose. The information from the samples is used along with the total landings data to estimate catch-in-weight, catch-at-age-in numbers, weight-at-age-in-the-catch, and length composition in the catch.

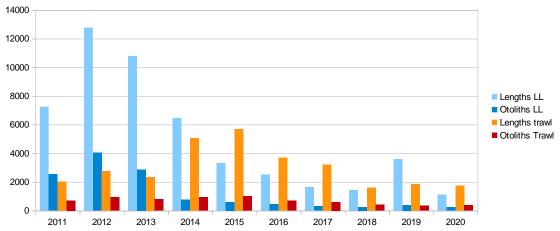


Figure 3. Number of ling length measured and otoliths aged by gear and year Data from MFRI assessment report.

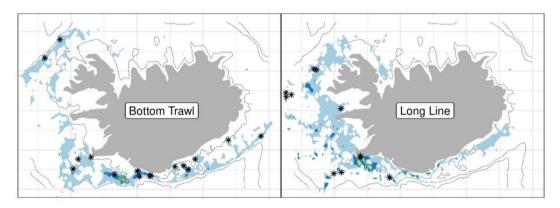


Figure 4. Location of samples and distribution of catches of ling.

Discards. In Iceland, discards are prohibited.³⁷ Ling discards are not included in the assessment but are considered to be negligible. Studies by MRI indicate that discards of ling (and of tusk) are very small (<1% by number, <0.5% by weight)³⁸.

Form 9h Issue 2 June 2021 Page 23 of 103

^{36 &}lt;a href="https://www.hafogvatn.is/static/extras/images/17-ling">https://www.hafogvatn.is/static/extras/images/17-ling tr1259440.pdf;

³⁷ Act concerning the Treatment of Commercial Marine Stocks No. 57, 3 June 1996: https://www.althingi.is/lagas/nuna/1996057.html

Thordarson, G. (2011) Estimates of tusk and ling discards in the Icelandic longline fishery. WGDEEP-2011:WD02: http://www.ices.dk/sites/pub/Publication%20Reports/Expert%20Group%20Report/acom/2011/WGDEEP/wgdeep_Annex02_WorkingDoc.



Survey data

There is a spring groundfish survey and an autumn groundfish survey, both covering the whole Icelandic EEZ (Figure 5). These surveys are more extensive than most surveys that are used around the world for routine assessments (530 stations in the spring survey, 380 stations in the autumn survey) There are only minor changes from year to year in the coverage. An extensive survey manual is available³⁹.

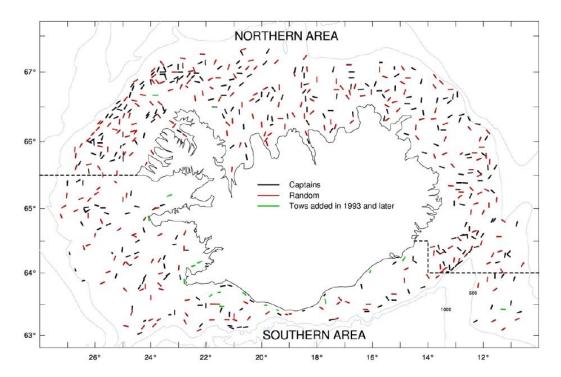


Figure 5. Stations in the Spring groundfish survey. Colors indicate how the stations were decided.

The surveys are used for the stock assessments of most demersal species. For ling, only the spring survey is used, as that covers the small ling better.

As shown in Figure 6 the abundance in the survey has increased since about 2005, while the relative area distribution is relatively stable.

uments 2011.pdf; pages 10-18

39 https://www.hafogvatn.is/static/research/files/fjolrit-156.pdf

Form 9h Issue 2 June 2021 Page 24 of 103



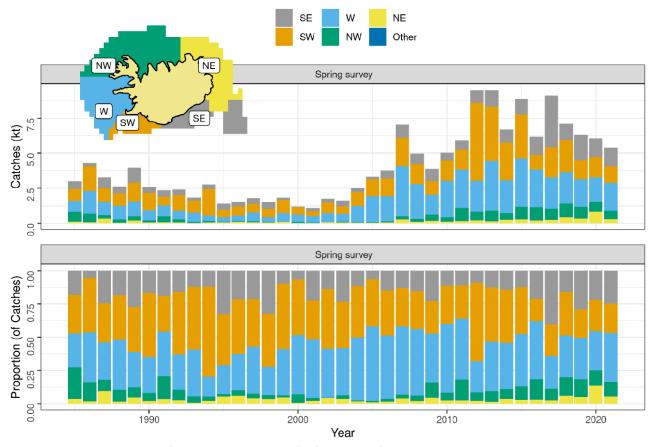


Figure 6. Area distribution (absolute and relative) of catches of ling in the spring survey.

Assessment performance

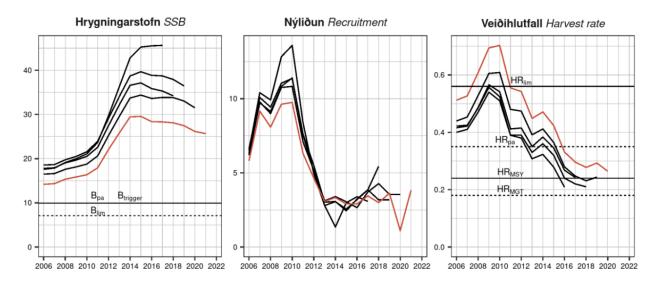
The data outlined above are considered relevant and sufficient for assessing the stock using the Gadget method. The Gadget method is sufficiently versatile to make proper use of the data that are available. The quality of the data is generally good, although fitting the model to some of the length distributions may be problematic and the time span is short, so noise in the data can have a substantial effect, also on the estimated for the whole time range. The assessment this year estimates a markedly lower biomass and higher exploitation that previously (Figure 7). MFRI notes⁴⁰ that the assessment of ling in Division 5.a is highly uncertain because time series of the composition data are short. Therefore, the assessment of historical levels can shift as more data becomes available. With this increase in available data, the perception of the spawning stock biomass level has shifted downwards, causing an upward revision in harvest rate. ICES notes⁴¹ that the advice may change substantially between years due to the short time-series of data, which results in changes in perception.

Form 9h Issue 2 June 2021 Page 25 of 103

^{40 &}lt;a href="https://www.hafogvatn.is/static/extras/images/17-ling1259442.pdf">https://www.hafogvatn.is/static/extras/images/17-ling1259442.pdf

^{41 &}lt;a href="https://www.ices.dk/sites/pub/Publication%20Reports/Advice/2021/2021/lin.27.5a.pdf">https://www.ices.dk/sites/pub/Publication%20Reports/Advice/2021/2021/lin.27.5a.pdf





Langa. Samanburður á stofnmati áranna 2017–2021 (rauð lína: 2021).

Ling. Current assessment (red line) compared with previous estimates (2017–2020).

Figure 7. Historical retrospective results.

Assessment results

The main results from the 2021 MFRI stock assessment are summarized in Figure 8. There was a marked increase in recruitment in the first decade of the century, which was followed by a marked increase in biomass. Despite the year-to-year inconsistencies in the results, the stock is clearly near its historical highest, far above its trigger reference point. The harvest rate has been reduced over several years, but is still slightly above the target value in the management plan.

Form 9h Issue 2 June 2021 Page 26 of 103



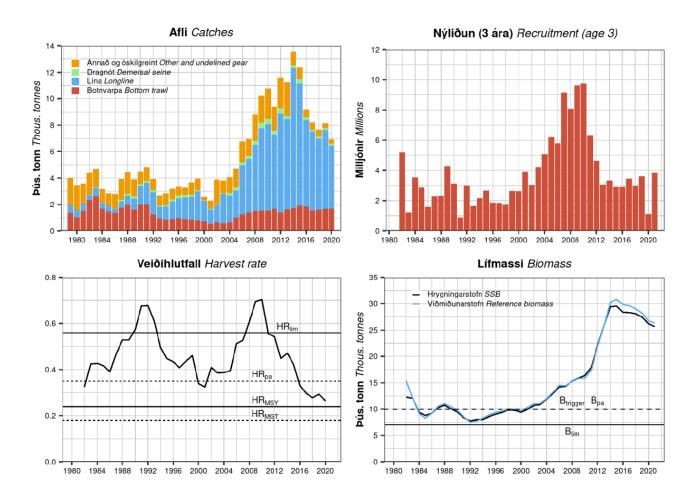


Figure 8. Main results in 2021 assessment.

Reference points and harvest rule

Reference points for ling were defined at the benchmark/management plan evaluation in 2017⁴². They were approved by ICES and adopted by Icelandic authorities. Compatible reference points are incorporated in the management plan. The values are tabulated in Table 5, taken from the MFRI advice⁴³. The reference points remain unchanged since they were set in 2019.

Form 9h Issue 2 June 2021 Page 27 of 103

^{42 &}lt;a href="http://www.ices.dk/sites/pub/Publication%20Reports/Expert%20Group%20Report/acom/2017/WKICEMSE/wkicemse">http://www.ices.dk/sites/pub/Publication%20Reports/Expert%20Group%20Report/acom/2017/WKICEMSE/wkicemse 2017.pdf

^{43 &}lt;a href="https://www.hafogvatn.is/static/extras/images/17-ling1259442.pdf">https://www.hafogvatn.is/static/extras/images/17-ling1259442.pdf



Table 5. Reference points for Ling.

Nálgun	Gátmörk	Gildi	Grundvöllur
Framework	Reference point	Value	Basis
Aflaregla	SSB _{MGT}	9930	B _{pa}
	HR _{MGT}	0.18	Veiðihlutfall af viðmiðunarstofni (B ₇₅₊), leiðir til langtíma
			hámarsksafraksturs. Vænt gildi veiðihlutfalls, þegar veitt er
			samkvæmt aflareglu, er milli 0.12 og 0.28.
Management plan			Percentage of biomass 75+ cm. Leads to long-term MSY.
			Realized HR can range from 0.12-0.28.
MSY	MSY-B _{trigger}	9930 t	B _{pa}
	HR _{MSY}	0.24	Slembireikningar innan Gadget líkans
			Stochastic projections
	F _{MSY}	0.284	Slembireikningar innan Gadget líkans
			Stochastic projections
Varúðarnálgun	Blim	7090 t	B _{pa} /1.4
Precautionary approach	B _{pa}	9930 t	Bloss
	F _{lim}	0.7	Veiðidánartala sem leiðir til þess að hrygningarstofn er yfir B _{lim} með 50% líkum
			Equilibrium F which will maintain the stock above Biim with a 50% probability
	_	0.44	
	F _{pa}	0.41	95% líkur á að veiðidánartala sé undir F _{lim}
			95% probability that true F is below F _{lim} .
	HR _{lim}	0.56	Veiðihlutfall sem leiðir til þess að hrygningarstofn er yfir B _{lim}
			með 50% líkum
			Equilibrium HR which will maintain the stock above B _{lim} with a 50% probability
	HR _{pa}	0.35	95% líkur á að veiðihlutfall sé undir HR _{lim}
			95% probability that true HR is below HR _{lim} .

Targets and limits. The starting point for deriving the precautionary reference points is the lowest observed biomass (Bloss) in the time series (in 1992), at a value representing the mean of that biomass in a bootstrap estimate of its distribution made in 2017 (Figure 9). The corresponding value in the 2021 assessment was 7.76 kt. There is no clear stock-recruitment relationship, the dynamical range is quite narrow and the fishing mortality in the period is relatively low (0.15 – 0.30 for F5-10). In this situation, following the ICES technical guidelines, Bpa was set at Bloss = 9,93 kt and a proxy for Blim was set at Bpa $/e^{1.645*0.2} = 9.93/1.4 = 7.09$ kt.

Form 9h Issue 2 June 2021 Page 28 of 103



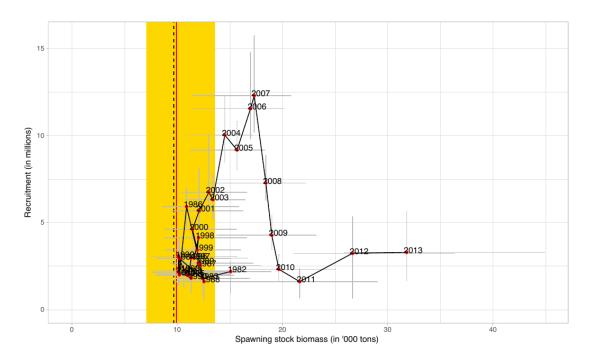


Figure 9. Spawning stock biomass recruitment relationship for ling in 5a. Uncertainty in recruitment and SSB is indicated with 95% quantile intervals. The yellow vertical bar represents the distribution of Bloss. According to the benchmark assessment in 2017.

Precautionary mortality reference points were derived according to standard practise: Flim as the F where the median SSB is at Blim, and Fpa as the F that corresponds to a 5% probability of the true F being above Flim. The HR reference points were derived as the median HR when fishing at reference Fs.

MSY reference points were found by stochastic yield per recruit calculations. FMSY was found at 0.284, corresponding to a harvest rate of 0.24. The MSYBtrigger was set at Bpa according to standard practise.

Management plan

The management plan prescribes an exploitation with a harvest rate of 0.18 (TAC/Reference biomass). The reference biomass is the biomass of fish larger than 75 cm in the assessment year, which is not far from SSB. The official formulation is ⁴⁴:

The management strategy for Icelandic ling is to maintain the exploitation rate at the rate which is consistent with the precautionary approach and that generates maximum sustainable yield (MSY) in the long term. According to the Harvest Control Rule (HCR) the TAC for the fishing year y/y+1 (1 September of year Y to 31 August of year y+1) as 18% (HRMGT) of the biomass of ling 75cm and larger (BRef,y) in the assessment year (y) calculated as:

 $TACy/y+1 = HRMGT^* BRef, y$

44 https://www.government.is/topics/business-and-industry/fisheries-in-iceland/

Form 9h Issue 2 June 2021 Page 29 of 103



If the spawning stock biomass (SSB) falls below 9 930 tonnes (MGT Btrigger), the HCR dictates that harvest rate shall be reduced linearly to zero based on the ratio of the SSB estimated and MGT Btrigger, the TAC for the fishing year y/y+1 is then calculated as:

TACy/y+1 = HRMGT* (SSBy/MGT Btrigger) * BRef,y

The HCR has been evaluated by ICES and found to be consistent with the precautionary approach conforms to the ICES MSY approach.

In accordance with the general aims of the management strategy for ling, the HCR was formally adopted by Icelandic authorities in June 2017 for the consecutive period of 5 fishing years, starting from the 2017/18 fishing year.

The harvest rule was tested by simulations with a forward projecting bootstrap procedure without assessment feedback, but taking into account uncertainty in process, in particular in recruitment as well as assessment uncertainty, both including autocorrelations. The harvest rate at 0.18 is on the safe side of the harvest rate leading to MSY, which is 0.24. The loss in yield compared to the HR_{MSY} is just 2%. When including a corresponding CV of the estimate at 0.28 and an autocorrelation in assessment error at 0.8 which is perceived as the upper limit to potential correlation, and taking the delay (½ year) between assessment and start of the TAC year into account, the probability of falling below Blim was less than 0.005. The lower 5-percentile of SSB would be at Blim with a harvest rate of 0.23. The expected realized Fishing mortality (F15+) when applying the adopted harvest rate of 0.18 was calculated at 0.207 (0.121 - 0.329) and the range of realized harvest rate would be 0.12 – 0.28.

This risk evaluation assumes that the TAC is set according to the target harvest rate. If the subsequent estimate of realized harvest rate is above the target, the obvious recipe would be to apply the rule next year.

As an additional safety precaution, the rule has a trigger biomass with the same value as Bpa (9930 t), below which the harvest rate is reduced with a factor SSB/Btrigger.

A long term target for the stock biomass is not defined explicitly, as the harvest strategy is defined in terms of exploitation rate. The expected long term yield when following the rule was tested by the simulations and found to be near the maximum obtainable. The existing rules, together with strong mechanisms for implementation and enforcement, are regarded as sufficient to protect against overfishing. In addition there are supportive measures (area closures, gear restrictions, discard ban, strict landings control and control at sea) that contribute to keeping exploitation under control.

International approval

ICES⁴⁵ is regarded as the relevant scientific body. It organizes stock assessments, performs evaluations of management plans and advises on a wide range of issues within marine science, including fisheries management. The assessment and the management plan for ling were evaluated and approved in 2017.⁴⁶ The approved procedures have been followed since then.

Stock assessment and advice, including advice on harvest rules, TACs and reference points is provided by ICES.

Form 9h Issue 2 June 2021 Page 30 of 103

^{45 &}lt;a href="http://www.ices.dk">http://www.ices.dk

⁴⁶ http://www.ices.dk/sites/pub/Publication%20Reports/Advice/2017/Special requests/Iceland.2017.09.pdf



The process involves all relevant nations and the advice is for all areas. The advice is taken over by local authorities and published on the MFRI website once it is ready ⁴⁷.

The Icelandic ling stock is a local stock confined to Icelandic waters, and is managed by Iceland alone. The Minister of Fisheries and Agriculture decides on the TAC of the ling stock for each fishing year (Sept –Aug) in accordance to law (Fisheries Management Act 116), based on HCR and the advice mentioned above.

6.3 Landings update

The area distribution of the catches has been stable over many years (Figure 10, see also Figure 2). The fishery for ling is conducted mostly with long line (65%), mostly at depths less than 300 m and trawl (20%), mostly at depths less than 500 meters. This is also unchanged from previous years.

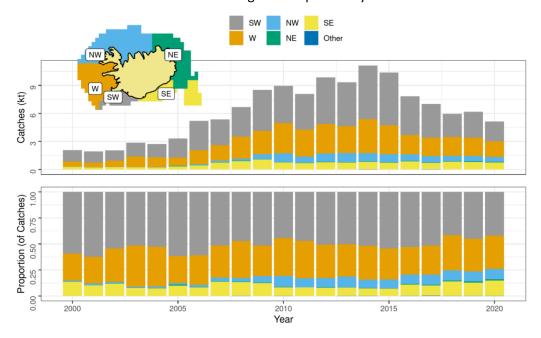


Figure 10. Catches of ling by area.

As shown in Figure 11, the recruitment increased gradually from 2000 onwards, until about 2010. The harvest rate also increased, as well as the catches. Despite the larger harvest rate the SSB (which is quite close to the reference biomass in the harvest rule) also increased. Since about 2010, the harvest rate has been reduced, and the reduction continued after the management plan was introduced in 2017. Since 2015, the SSB has stabilized at a high level while the reduced harvest rate has led to reduced catches. Now, the recruitment is back to what it used to be before the peak. Accordingly, some decrease in stock and catches is to be expected in the coming years.

Form 9h Issue 2 June 2021 Page 31 of 103

^{47 &}lt;a href="https://www.hafogvatn.is/static/extras/images/17-ling1259442.pdf">https://www.hafogvatn.is/static/extras/images/17-ling1259442.pdf



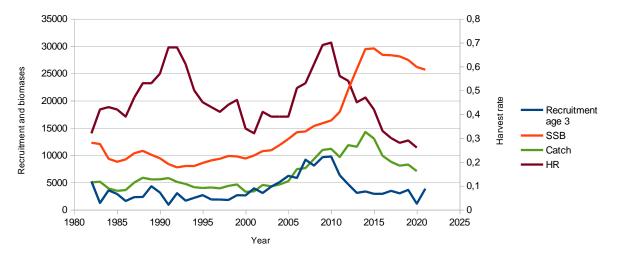


Figure 11. History of stock and exploitation according to the assessment in 2021.

Adherence to the advice, quotas and caches are shown in Table 6 and Figure 12. For the last decade, both before and after the introduction of the harvest rule in 2017, quotas have been set according to the scientific advice with minor exceptions. Since the introduction of the HCR in the fishing year 2017– 2018, the scientific advice has been according to the rule. The expected catch by other nations (Faroes and Norway) has not been taken into account when setting the National TAC. The actual catch has deviated from the TAC, up to about 15% in both directions. In addition to catches by foreign nations, a likely cause is the flexibility that is permitted. The deviations is to a large extent due to transfers between years, and also between species (Figure 12). A ling quota can be used to cover catches of other species (negative transfers) or quotas of other species can be used to cover catches of ling (positive transfers).

Table 6. Recommended TAC, quotas and reported catches for Icelandic ling.

Fiskveiðiár Fishing year	Tillaga Recommended TAC	Aflamark National TAC	Afli Íslendinga Catches Iceland	Afli annarra þjóða Catches other	Afli alls Total catch
2010/2011	7500	7500	9327	768	10 095
2011/2012	8800	9000	10074	1059	11 133
2012/2013	12 000	12 000	11196	1249	12 445
2013/2014	14000	14 000	11717	1683	13 400
2014/2015	14300	14300	11112	1311	12 423
2015/2016	16 200	16 200	9773	1456	11229
2016/2017	9343	9343	7291	1135	8426
2017/2018	8598 ¹⁾	8598	6948	1625	8573
2018/2019	6255 ¹⁾	6255	6927	1101	8028
2019/2020	6599 ¹⁾	6599	6599	462	7061
2020/2021	5700 ¹⁾	5700			
2021/2022	4735 ¹⁾				

^{1) 18%} aflaregla — 18% harvest control rule

Form 9h Issue 2 June 2021 Page 32 of 103



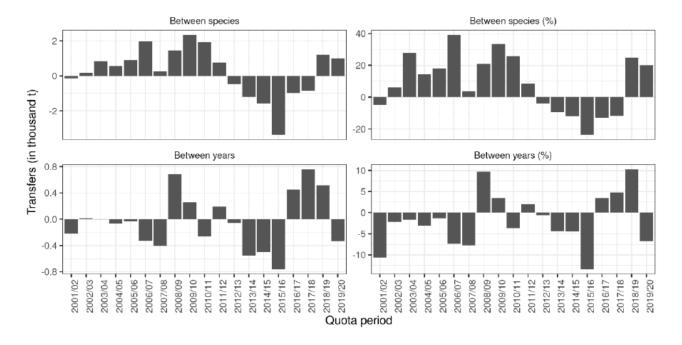


Figure 12. Net transfer of quota to and from ling in the Icelandic ITQ system by fishing year. Between species (upper): Positive values indicate a transfer of other species to ling, but negative values indicate a transfer of ling quota to other species. Between years (lower): Transfer of quota from given quota year to the next quota year.

6.4 Enforcement and Compliance update

The Icelandic Directorate of Fisheries is an independent administrative body responsible to the Fisheries Minister, responsible for the day to day implementation of the Act on Fisheries Management and related legislation, for day-to-day management of fisheries and for supervising the enforcement of fisheries management rules. More specifically, the Directorate of Fisheries works in accordance with the following Acts, the Directorate of Fisheries Act (no. 36/1992)⁴⁸, the Fisheries Management Act (no. 116/2006) ⁴⁹, the Act on Fishing in Iceland's Exclusive Economic Zone (no. 79/1997), the Act concerning the Treatment of Commercial Marine Fish Stocks (no. 57/1996) and the Act on a Special Fee for Illegal Marine Catch (no. 37/1992). Accordingly, it issues fishing permits to vessels and allocates catch quotas, imposes penalties for illegal catches, supervises the transfer of quotas and quota shares between fishing vessels, monitors vessels using the VMS system e-logbooks, controls the reporting of data on the landings of individual vessels and monitors the weighing of catches⁵⁰. It also provides supervision on board fishing vessels and in ports of landing (i.e. shore based monitoring), which involves inspecting the composition of catches, fishing equipment and handling methods. It works closely with the Icelandic Coast Guard, which carries out fisheries inspection at sea, monitors the EEZ and receives required notifications from vessels, Port Authorities and the MFRI.

Form 9h Issue 2 June 2021 Page 33 of 103

⁴⁸ https://www.althingi.is/lagas/149a/1992036.html

⁴⁹ https://www.ecolex.org/details/legislation/fisheries-management-act-1990-lex-faoc003455/

⁵⁰ http://www.fiskistofa.is/english/about-the-directorate/



A full list of regulations which was harmonised and streamlined starting in 2019 is available on the Ministry's website⁵¹ (see also the digital booklet for the 2021-2022 regulations at https://vefbirting.prentmetoddi.is/raduneyti/stjorn fiskveida 2020-21/94/).

The Fisheries Management Act sets out penalties for the violation of its provisions, or rules adopted by virtue of it, which are provided in detail in the Act Concerning the Treatment of Commercial Marine Fish Stocks (Act No. 57 1996⁵²). Provisions of the Act on a Special Fee for Illegal Marine Catch⁵³ are also applied as appropriate. Penalties range from the issue of reprimands by the Directorate of Fisheries and the suspension of commercial fishing permits to fines and, in cases of serious or repeated deliberate violation, imprisonment for up to six years (Article 24 and 25 of Act No. 116/2006).

Control of discarding of fish is provided for by the Treatment of Commercial Marine Stocks Act No. 57 1996, which prohibits discarding and fishing without sufficient quota. The Act requires the Directorate of Fisheries to monitor and publish information on catches of the fleet (Articles 2-3). Furthermore, the Act stipulates that all fish caught within the Icelandic EEZ, or during trips where a proportion of fishing activities take place in the EEZ, must be landed in an officially recognised port. Fiskistofa also performs check at sea to check for differences in catches of certain vessels when the Fiskistofa inspector in on beard and when not, to detect discards. Some findings have been published in 2019⁵⁴ and 2020⁵⁵.

Within two hours of landing catches are officially separated, weighed and recorded by accredited weighing stations and reported against the appropriate quota allocation following provisions outlined in the Act No 57, 1996 concerning the Treatment of Commercial Stocks, and Regulation No. 745/2016 on Weighing and Recording of Marine Resources⁵⁶.

The weight registration document for each vessel is transmitted to the Fisheries Directorate who record it on their Catch Registration System (the Fisheries Directorate and Landing Ports database GAFL). The Directorate also receives the e-logbook information. During the 2021 remote audit, Fiskistofa confirmed that starting in September 2020 smaller Icelandic vessels are now required to log their catches in an App (essentially an e-logbook) which contains information on catch and bycatch, including that of marine mammals and seabirds. This follows regulation 298/2020⁵⁷. The App also called Afladagbókina or catch diary⁵⁸ ⁵⁹automatically records the location of the boat during fishing and the captains then records the catch, its condition and by-catch, in a very simple way. The app replaces paper logbooks in the small boat sector, with an electronic catch recording system.

Weighing is undertaken on official port scales certified by the Fisheries Directorate and operated by individuals authorised by the Directorate. In circumstances where there are significant difficulties in using a port scale, private weighing scales can be used provided the company involved has been approved by the port authority, the scales and operators using them are certified and Fisheries Directorate inspectors have unimpeded access to the

Form 9h Issue 2 June 2021 Page 34 of 103

⁵¹ https://www.stjornarradid.is/efst-a-baugi/frettir/stok-frett/2021/09/23/Stjorn-fiskveida-2021-2022-Log-og-reglugerdir/

⁵² https://www.althingi.is/lagas/149a/1996057.html

⁵³ https://www.althingi.is/lagas/149a/1992037.html

⁵⁴ http://www.fiskistofa.is/umfiskistofu/frettir/aflasamsetning-a-botnvorpu-og-dragnotarveidum

⁵⁵ http://www.fiskistofa.is/umfiskistofu/frettir/aflasamsetning-i-thorskanetum-og-botnvorpu

⁵⁶ https://www.stjornartidindi.is/Advert.aspx?RecordID=884be309-64a5-4367-9e4d-f5e7216b6f40

⁵⁷ https://www.reglugerd.is/reglugerdir/eftir-raduneytum/atvinnuvega--og-nyskopunarraduneyti/nr/21887

⁵⁸ http://www.fiskistofa.is/umfiskistofu/frettir/afladagbokin-smaforrit-fyrir-rafraena-skraningu-afla

⁵⁹ https://www.mbl.is/200milur/frettir/2020/08/31/oll aflaskraning rafraen fra og med morgundeginum/



facilities. This is known as a 'Home-weighing license'. Fish markets can also be authorised to weigh catches by the Directorate.

Processed at sea catch are registered as processed weights using an officially approved yield. This is monitored and verified by the Directorate staff. Weights at landing are checked at the processing base by Directorate staff. Processed weights are converted to live weight equivalents for deduction from each vessel's quota and management purposes by staff at the Directorate. Adjustments can be made by the Directorate to correct for errors – the system is transparent in so far that anyone can enter a vessel registration number on the Directorates website and obtain the catch, species, quota, remaining quota, quota rents for any vessel. The Directorate notes on the website that the information may be corrected by staff at later time post original posting of the information.

A December 2018 report from the Icelandic National Audit Office (NAO)⁶⁰ on certain aspects of the Icelandic enforcement system highlighted that more quantitative data are needed to substantiate the conclusions that discards are low and that there are few irregularities in connection with re-weighing of catches after de-icing. Although available evidence (e.g. data from scientific cruises held up against information reported by the vessels) still indicates that discards are low and re-weighing irregularities not significant, the Directorate of Fisheries has recently placed new staff to control re-weighing at processing plants at risk and has started to publish information on its website showing catch composition reported by fishing vessels on trips with and without an inspector on board, with a view to roll this out more widely to several fishing fleets in Iceland. During the 2021 remote audit, Fiskistofa confirmed that they worked on this issue by increasing surveillance. The results of this surveillance are published online to show the violations and deter other potential violators⁶¹.

As a result of this process new Regulation has been put in place which essentially places additional Fiskistofa surveillance at the operators cost, for those that do not comply. This is Regulation 990/2020⁶² on (7th) amendment to Regulation no. 745/2016, on weighing and registration of marine catch. Paragraph 3 Article 8 of the Regulation now reads as follows:

The weigher may deduct 12% when cooling with ice cream or 7% when cooling with an ice concentrate of unprocessed catch which is weighed on a weighbridge finished for export, directly into a transport vessel. The master shall ensure that refrigerant information is received at the port of landing before the catch is weighed and recorded. If the Directorate of Fisheries' inspection reveals a significant deviation from the ice ratio in the vessel's catch, the vessel's catch shall be weighed in accordance with Article 11 for the next 8 weeks. If there are repeated significant deviations from the reported ice ratio in the vessel's catch, the vessel's catch shall be weighed in accordance with Article 11 the next 16 weeks.

Furthermore, Fiskistofa supervised re-weighing 81 times during the 2019/2020 fishing season. Also, in 2019, the Directorate of Fisheries began implementing ISO-31000 the standard intended for effective guidance on risk management for institutions and companies. This is being implemented in an effort to strengthening confidence in the Agency's oversight, and increase efficiency and transparency in the operations of the Directorate of Fisheries.⁶³.

Form 9h Issue 2 June 2021 Page 35 of 103

⁶⁰ https://rikisendurskodun.is/wp-content/uploads/2019/01/Eftirlit-Fiskistofu-Stjornsysluuttekt.pdf

⁶¹ http://www.fiskistofa.is/umfiskistofu/frettir/hlutfall-kaelimidils-mai-til-agust

 $^{^{62}\,\}underline{\text{https://www.reglugerd.is/reglugerdir/eftir-raduneytum/atvinnuvega--og-nyskopunarraduneyti/nr/22140}$

⁶³ http://www.fiskistofa.is/media/arsskyrslur/Arsskyrsla Fiskistofu 2020.pdf



Acts/Laws and Regulations may be accessed by searching by Act/Law/Regulation No./Year (e.g. 116/2006) at http://www.althingi.is/lagasafn/ (for Acts/Laws) or https://www.reglugerd.is/ (for Regulations). In addition to their being easily accessible and searchable online laws and regulations are also effectively disseminated through an online law gazette which provides the most up to date versions of the legislation (i.e. incorporates latest amendments)⁶⁴.

The Fisheries Directorate website also prominently displays announcements relating to the management of the fishery including, for example, in relation to allocation of quota, opening and closure of fisheries, license revocations, reminders about legal requirements etc.⁶⁵

All scientific advice is available online⁶⁶. Harvest control rules are scrutinised on request by an independent scientific body (ICES) with reports being published online.

Up-to-date maps of fisheries closures are available on-line on the Fisheries Directorate website⁶⁷.

Temporary/sudden closures (generally 2 weeks triggered by high juvenile abundance on fishing grounds) are announced by the Coastguard on VHF radio on a specified wavelength and on the radio before the news and weather (Fisheries Directorate pers. com. site visit November 2021). They are also published on the MFRI website. The short-term closure monitoring (and issuing of) was transferred to Fiskistofa in the fall of 2020. Some regulation regarding the short-term closures was also changed in 2020, whereby the trigger size limit was increased for cod, which led to significant decrease in the number of closures. An updated table as provided by the management authorities (MFRI and Fiskistofa) is shown below.

Table 7. Short term closures in Iceland for the years 2018-2021.

Year	Species	Number of closures	
2018	Cod	90	
2018	Saithe	4	
2018	Shrimp	2	
2018	Haddock	1	
2019	Cod	50	
2019	Haddock	1	
2020	Cod	9	
2020	Haddock	1	
2020	Greenland halibut	1	
2021	Sea cucumber	2	
2021	Cod	3	
2021	Haddock	1	

Form 9h Issue 2 June 2021 Page 36 of 103

⁶⁴ https://www.stjornarradid.is/efst-a-baugi/frettir/stok-frett/2021/09/23/Stjorn-fiskveida-2021-2022-Log-og-reglugerdir/

⁶⁵ http://www.fiskistofa.is/

⁶⁶ https://www.ices.dk/advice/Pages/Latest-Advice.aspx

⁶⁷ http://atlas.lmi.is/mapview/?application=haf



Directorate Inspections at Sea

Days spent by Fisheries Directorate inspectors at sea inspecting vessels is shown in the table below.

Table 8. Directorate inspector days on fishing vessels (Source: Directorate of Fisheries, November 2021 remote audit).

Season	Fishery type: Bottom Trawl	Fishery type: Longline	Fishery type: Gillnet	Other Gears (e.g. pelagic gears used to catch herring)?
2015/16 season days	553	Not Available	81 (60 days cod, 21 days lumpsucker)	Not Available
2016/17 season days	780	230	117 (60 days cod, 57 lumpsucker)	195
2017/2018 season days	570	202	154 (41-113)	156
2018/2019 season days	674	190	155 (59- 36- (Greenland halibut 60)	102
2019/2020 season days	468	92	85 (44-37-4)	127
2021/2021 season days*	315 (1.3% of trips)	2 (0.0% of trips)	0 specifically for cod	59 trips on pelagic trawls (3.4% of trips)

^{*} This season was been heavily affected by Covid-19 restrictions and the Fiskistofa observers were limited by social distancing regulations in their capacity to board and inspect vessels.

6.4.1 Enforcement by Fiskistofa

The Directorate of Fisheries monitors compliance with laws and regulations which apply to fishing, handling of commercial stocks and treatment catch. In many cases, the Directorate of Fisheries is intended to respond to violations of laws and regulations through the application of administrative sanctions. Sanctions are intended to have a protective effect to reduce or prevent further violations. The main resources available to the Directorate of Fisheries for violations are reprimands and revocation of a fishing license. Alleged violations can also be prosecuted by the police and in some cases it is the only available remedy to respond to violations. Then the Directorate of Fisheries can in individual cases, deprive individuals of a fishing license to enforce law enforcement and rules.

Based on the latest available Fiskistofa report, published in 2020, 164 cases were suspected of violations. The table below contains information on the number of cases by category.

Table 9. Fiskistofa suspected violations in 2020. Source: Fiskistofa 2020 Annual Report⁶⁸.

Suspected violation	No.
Veiðar án leyfis / Fishing without a permit	14
Brottkast / offences	11
Vigtun afla / weighing of catch	
par af vigtun vigtarleyfishafa of which the weighing by the weighing licensee	

⁶⁸ http://www.fiskistofa.is/media/arsskyrslur/Arsskyrsla Fiskistofu 2020.pdf

Form 9h Issue 2 June 2021 Page 37 of 103



Framhjálöndun / landing		
Afladagbók / logbook		
Vanskil afladagbókar / submitting logbook late	470	
Veiðar án aflaheimilda / Fishing with insufficient catch quotas	6	
Mál vegna umframafla / Cases due to excess power	1321	
Lax og silungsveiði / salmon and trout fishing	24	
Undirmálsfiskur / bottom fish fishing		
Röng tilgreining tegunda / Incorrect identification of species		
Grásleppuveiðar / Greenland halibut fishing		
Strandveiðar / coastal fishing		
Annað s.s. tilkynningarskylda, löggilding vigtarmanns, vigtun án löggilts vigtarmanns, ónákvæmni við áætlun afla og hindrun eftirlits. / Other s.s. notification obligation, certification of the weigher, weighing without a certified weigher, inaccuracy in the		
catch plan and obstruction of control.	14	

The table below also contains information regarding the penalties for suspected violations. The information does not show whether the decision of the Directorate of Fisheries has been repealed or amended by a ruling of the industry and the Consumer Innovation Council. The information in the tables cannot be compared with each other. One case could deal with several types of offenses. This can result in penalties and correction of catch registration. In addition, several violations by the same party may have been merged into one case.

The Directorate of Fisheries sent 470 letters due to catch logbooks not being retuned on time and 1,321 cases arose due to fishing in excess of catch quotas, which then must be rectified by purchasing additional quota to balance the books or no further fishing is permitted.

Table 10. Fiskistofa penalties and follow up for suspected violations in 2020. Source: Fiskistofa 2020 Annual Report⁶⁹.

Penalties for suspected violations	No.
Mál kærð til lögreglu / Cases reported to the police	
Áminningar / reminders	
vegna brota gegn reglum um veiðar/ for violations of fishing rules	8
vegna brota gegn reglum um vigtun og skráningu afla / for violations of the rules on weighing and registration of catches	4
vegna brota gegn reglum um afladagbók / for violations of the rules on catch logbooks	5
framhjálöndun / for landing	4
brottkast / discards	4
ófullnægjandi flokkun undirmáls (aflaskráning einnig leiðrétt) / inadequate sub-classification of catches (catch registration also	
corrected)	3
Svipting veiðileyfis/ Revocation of fishing license	11
vegna brota gegn reglum um veiðar / for violations of fishing rules	4

⁶⁹ http://www.fiskistofa.is/media/arsskyrslur/Arsskyrsla Fiskistofu 2020.pdf

Form 9h Issue 2 June 2021 Page 38 of 103



vegna brota gegn reglum um afladagbók /for violations of the rules on	5
catch logbooks	
vegna brottkasts / due to discard	2
Ófullnægjandi flokkun undirmáls (aflaskráning einnig leiðrétt)	
/Insufficient sub-category classification (catch registration also	
corrected)	1
Hindrun eftirlits / Obstruction of control	1
Afturköllun vigtarleyfis / Revocation of weighing license	1
Afturköllun framkvæmdaleyfis í eða við veiðivatn / Revocation of a	
construction permit in or near a fishing lake	1
Mál sent öðru stjórnvaldi / Case sent to another authority	4
Ekki tilefni til beitingar viðurlaga eða leiðbeina / No need for sanctions or	
guidance	40
Leiðrétting aflaskráningar (auk leiðréttingar ófullnægjandi flokkunar	
undirmáls) / Correction of catch registration (in addition to correction of	
inadequate sub-classification of subheadings)	12
Leiðbeiningarbréf / Letter of instruction	119
Innheimtumál / Collection issues	
Ítrekunarbréf vegna ógreiddra veiðigjalda á árinu 2020: / Recurring letter	
regarding unpaid fishing fees in the year 2020:	181
Veiðileyfissviptingar: / Fishing license revocations:	
Álagning gjalds vegna ólögmæts sjávarafla: / Imposition of a fee for	
illegal fishing	1323

6.4.2 Enforcement by the Icelandic Coast Guard

At sea surveillance is primarily the remit of the Icelandic Coast Guard (ICG). The Icelandic Coast Guard monitors commercial fishing vessels in Iceland's EEZ on a continuous basis. There are requirements surrounding the reporting of vessel position (manually or using VMS systems) and the reporting of catch on entering or leaving Icelandic waters, among others.

During the remote audit in November 2021 the ICG reported that surveillance in 2020 and 2021 was challenging due to the COVID 19 pandemic. By beginning of March 2020, severe restrictions on direct interactions between people were imposed. This restricted surveillance possibilities on board vessels for Maritime Surveillance and Control agency such as the Icelandic Coast Guard (ICG).

To meet the situation the ICG patrol vessels increased their visibility, using their boats to monitor the fisheries close to the fishing vessels. There was also increased support and cooperation with Directorate of Fisheries by operating DF drones for surveillance from ICG patrol vessels.

In spite of the Coast Guard efforts the pandemic has had its impact. Fewer inspections and boardings of vessels resulted in less measuring of fish, which was reflected in fewer Short Time Closures in 2020 and 2021 (see Table 7) and none based on Fisheries inspections by ICG. The overall number of inspections since 1988 is shown below.

Form 9h Issue 2 June 2021 Page 39 of 103



Figure 13. Overall number of ICG inspection from 1988 to 2021. Source: provided by the ICG during the remote audit, November 2021.

Also, we show here below a figure for the amount of air surveillance performed in 2021.

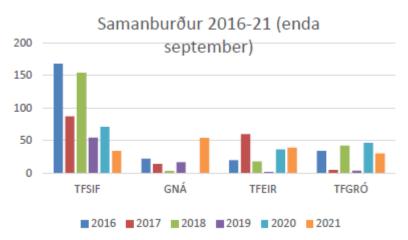


Figure 14. Air surveillance by four different Icelandic assets from 2016 to 2021. Samtals is the total. Source: provided by the ICG during the remote audit, November 2021.

Seven foreign flag vessels were also inspected the ICG in 2021, three Faroese vessels of which one was a longliner and two capelin fishing vessels, and four Norwegian capelin fishing vessels, all within Icelandic EEZ.

In terms of overall infringements, 8 reports of apparent infringements were reported in 2021, noting however that not all reports are due to fishing infringements and one report can include more than one type of Apparent Infringement. The types of apparent infringement in 2021, included: Lögskráningar/Crew registry, Veiðar/Fisheries, Veiðileyfi /Fishing permit, Ferilvöktun /Vessel monitoring, Farþegafjöldi /Passengers, Haffæri /Sea

Form 9h Issue 2 June 2021 Page 40 of 103



worthiness and a new addition Fyrirmælum ekki fylgt /Instructions not obeyed. These are shown below (until the end of September 2021) compared to historical data up to 2016.

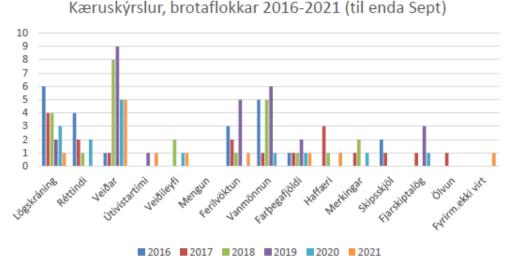


Figure 15. Overview of ICG infringement reports in 2016-2021. Source: provided by the ICG during the remote audit, November 2021.

From these eight reports, 12 apparent infringements were reported in 2021. For 2021, infringements on Veiðar /Fishing are the 5 most common, and adding Veiðileyfi /Fishing permit brings the total number of infringements specifically regarding fisheries to 6. No apparent infringement were reported in 2021 in the following categories; Réttindi /License, Mengun /Pollution, Vanmönnun /Manning, Merkingar /Markings, Skipsskjöl /Ships documents, Fjarskiptalög /Communications or Ölvun /intoxication. Of the 8 vessels that were reported for apparent infringements in 2021, up to end of September, 6 vessels are less than 24 meters in length; 2 are more than 24 meters in length, one of which is a passenger vessel.

6.5 Bycatch, habitat and ecosystem update

Associated species catch and bycatch to the fishery

The Icelandic groundfish fishery is multispecies in nature with vessels simultaneously targeting numerous species. With regards to catches, most commercially fished species in Iceland are now part of the ITQ system. Discarding is prohibited and comparison between observer measured catch compositions and self-reporting by fishers ensures that a high level of compliance with the ban on discarding is maintained. The species listed below are those that were identified during the ling full assessment⁷⁰. A status update on each of these species has been provided.

Table 11. Status of bycatch and associated species in the common ling target and non-target fisheries.

Form 9h Issue 2 June 2021 Page 41 of 103

⁷⁰ https://www.responsiblefisheries.is/media/1/form-11.2-iceling-initial-assessment-final-report-and-determination-1.pdf



Status of bycatch and associated species in the common ling target and non-target fisheries as identified during the full assessment from historic average catches for each relevant gear type. All data and information is derived from the MFRI Advice page⁷¹ for each individual species.

ÞORSKUR – COD (Gadus morhua)⁷²

MFRI assesses that fishing pressure on the stock is above HRMSY. Spawning stock size is above MSY Btrigger, Bpa, and Blim.

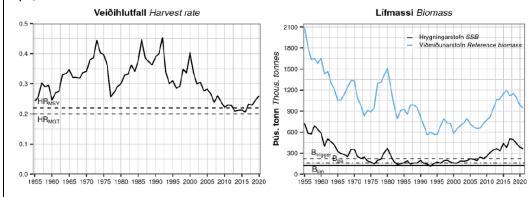


Figure 16. Icelandic cod harvest rate and biomass.

ÝSA – HADDOCK (Melanogrammus aeglefinus)⁷³

The spawning-stock biomass (SSB) has decreased since 2008, but stabilized above MSY Btrigger in recent years. MFRI and ICES assesses that fishing pressure on the stock is above both HRMSY and HRpa and below HRIim. Spawning stock size is above MSY Btrigger, Bpa and Blim. Reference biomass expected to increase in the next two years while the 2014 cohort remains in the fishery. The 2015–2017 cohorts are estimated close to the long-term mean recruitment and, while the 2018 cohort is estimated to be low, it is expected that the stock will remain stable, after the 2014 cohort has been removed from the fishable biomass, due to lower fishing pressure. The results from scientific surveys conducted by the MFRI suggests that the 2019 and 2020 cohorts are above average.

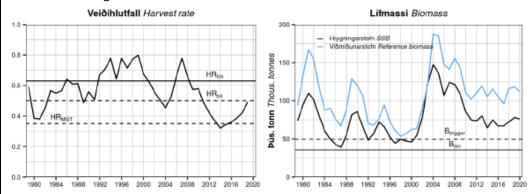


Figure 17. Icelandic haddock harvest rate and biomass.

Form 9h Issue 2 June 2021 Page 42 of 103

⁷¹ https://www.hafogvatn.is/en/harvesting-advice

⁷² https://www.hafogvatn.is/static/extras/images/01-cod1259506.pdf

⁷³ https://www.hafogvatn.is/static/extras/images/02-haddock1259378.pdf



UFSI - SAITHE (Pollachius virens)74

The spawning-stock biomass (SSB) is currently at the time-series maximum. MFRI assesses that fishing pressure on this stock is below HRMSY, HRpa, and HRlim; spawning stock size is above MSY Btrigger, Bpa, and Blim.

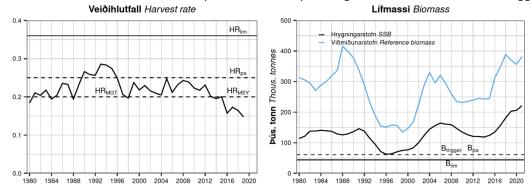


Figure 18. Icelandic saithe harvest rate and biomass.

GULLKARFI - GOLDEN REDFISH (Sebastes norvegicus)75

MFRI and ICES assesses that fishing pressure on the stock is above FMSY and below Fpa and Flim, and that spawning-stock size is above MSY Btrigger, Bpa, and Blim.

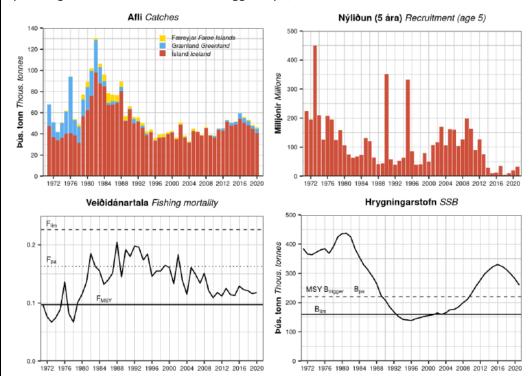


Figure 19. Icelandic golden redfish harvest rate and biomass.

Form 9h Issue 2 June 2021 Page 43 of 103

⁷⁴ https://www.hafogvatn.is/static/extras/images/03-saithe1259383.pdf

⁷⁵ https://www.hafogvatn.is/static/extras/images/04-goldenredfish1259391.pdf



DJÚPKARFI – DEMERSAL BEAKED REDFISH (Sebastes mentella)⁷⁶

The IS-SMH biomass index has been variable since 2012. Since 2007, survey estimates have consistently shown very low estimates for juveniles (≤30 cm). The biomass index shows some stability in recent years although recruitment is very limited and cause for caution. Catches in the previous 5 years have generally been in agreement with advice and TAC.

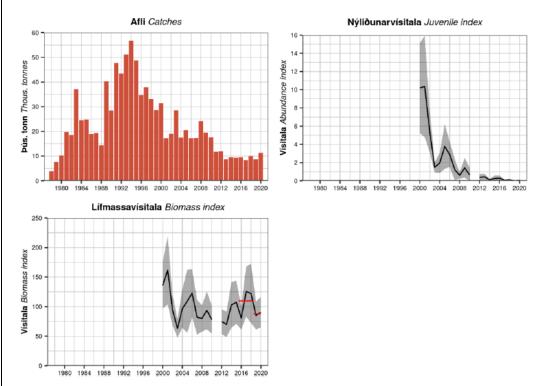


Figure 20. Catches, and IS-SMH juvenile (≤30 cm) and biomass indices. Grey areas represent 95% CI. Red horizontal lines indicate average biomass indices for 2016–2018 and for 2019–2020 used in the advice calculations.

GRÁLÚÐA – GREENLAND HALIBUT (Reinhardtius hippoglossoides)⁷⁷

The stock biomass is stable and is above MSY Btrigger. Fishing mortality is estimated to be just below FMSY.

Form 9h Issue 2 June 2021 Page 44 of 103

⁷⁶ https://www.hafogvatn.is/static/extras/images/05-demersalsmentella1259395.pdf

⁷⁷ https://www.hafogvatn.is/static/extras/images/08-greenlandhalibut1259406.pdf



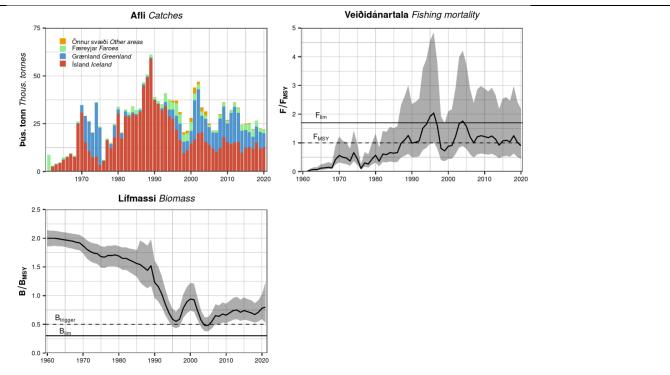


Figure 21. Greenland halibut harvest rate and biomass.

STEINBÍTUR-ATLANTIC WOLFFISH (Anarhichas lupus)⁷⁸

Fishing pressure on the stock is below FMSY. MFRI cannot assess the stock status relative to maximum sustainable yield (MSY) and precautionary approach (PA) reference points, because the reference points are undefined. However, exploitable biomass is assessed to be above candidate reference points.

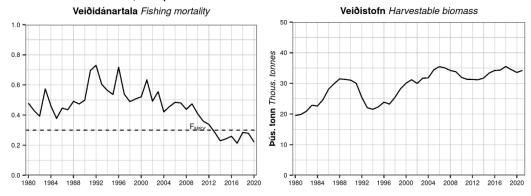


Figure 22. Atlantic wolffish harvest rate and biomass.

GULLLAX - GREATER SILVER SMELT (Argentina silus)79

Form 9h Issue 2 June 2021 Page 45 of 103

⁷⁸ https://www.hafogvatn.is/static/extras/images/15-atlanticwolffish1259434.pdf

⁷⁹ https://www.hafogvatn.is/static/extras/images/23-greatersilversmelt1259465.pdf



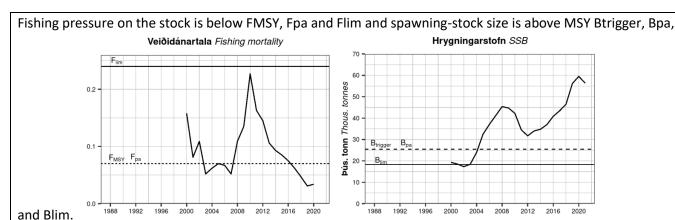


Figure 23. Greater silver smelt harvest rate and biomass.

SKARKOLI - PLAICE (Pleuronectes platessa)80

The harvestable biomass steadily increased from 2000–2015. Fishing mortality has declined since 1997 and has been around FMSY since 2011.

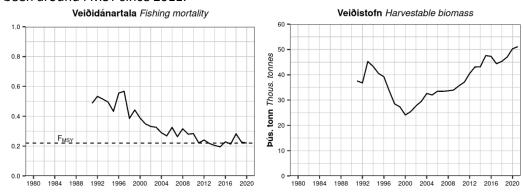


Figure 24. Plaice harvest rate and biomass.

HUMAR - NORWAY LOBSTER (Nephrops norvegicus)81

Stock abundance is estimated to have declined by 27% from 2016–2020. The harvest rate has declined from 1.9% in 2016 to 0.4% in 2020. Burrow density in 2020 (0.065 burrows/m2) is one of the lowest reported for other functional units within ICES. The stock is assumed to be below any candidate value for Blim. MFRI advised a monitoring fishery of no more than 143 tonnes in 2021 for sampling and mapping of distribution. MFRI furthermore advises that Norway lobster fishing areas in Jökuldjúp and Lónsdjúp should be closed for all Norway lobster fishing. To reduce fishing disturbance on Norway lobster grounds, MFRI also advised that areas in Breiðamerkurdjúp, Hornafjarðardjúp and Lónsdjúp remain to be closed for bottom trawling other than Norway lobster trawling. Since 2014/15 catches have been within advice and within the National TAC. The harvest rate is now nominal (i.e. 0.4%).

Form 9h Issue 2 June 2021 Page 46 of 103

⁸⁰ https://www.hafogvatn.is/static/extras/images/09-plaice1259410.pdf

⁸¹ https://www.hafogvatn.is/static/extras/images/040-humar1235184.pdf



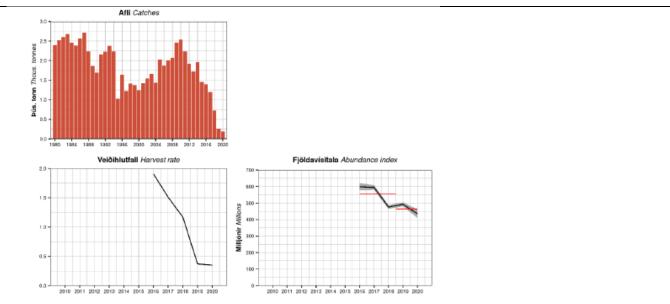
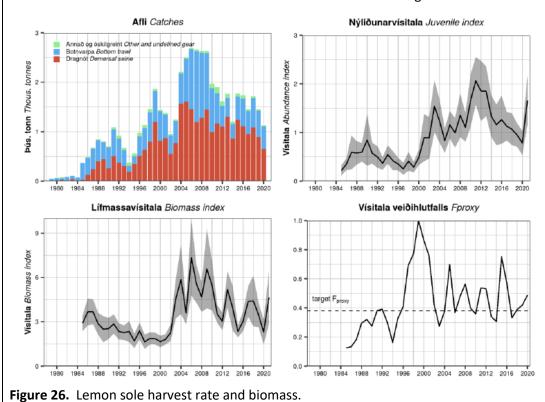


Figure 25. Norway lobster harvest rate and biomass.

ÞYKKVALÚRA – LEMON SOLE (Microstomus kitt)82

The IS-SMB biomass index has been variable and decreasing from the maximum in 2006. Fproxy has been highly variable for two decades. IS-SMB recruitment index is close to average but increased considerably this year.



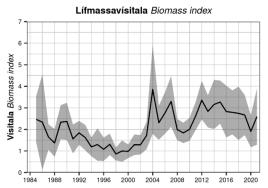
⁸² https://www.hafogvatn.is/static/extras/images/10-lemonsole1259413.pdf

Form 9h Issue 2 June 2021 Page 47 of 103



LANGLÚRA - WITCH (Glyptocephalus cynoglossus)83

IS-SMB biomass index has been high since 2004. The recruitment index has, however, declined since 2009 and reached an all-time low in 2011–2020, with some increase in the last year of data. Fproxy has remained relatively stable over the last eight years at the target Fproxy reference point.



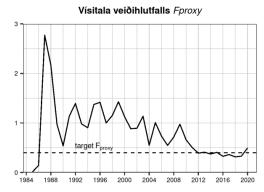
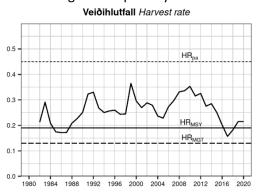


Figure 27. Witch harvest rate and biomass.

KEILA - TUSK (Brosme brosme)84

SSB has remained constant at a low level in recent years but the reference biomass (tusk ≥40 cm) has decreased since 2008 and is now at a low level in the time series. Harvest rate declined in 2010–2017, but has increased since then and is above HRMGT and HRmsy. Recruitment in 2012–2014 was low, but has increased since then and was high in the past 3 years.



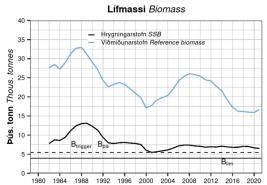


Figure 28. Tusk harvest rate and biomass.

SKÖTUSELUR – ANGLERFISH (Lophius piscatorius)85

The biomass index was high in 2005–2011 compared to previous years but has since then decreased substantially. Juvenile indices show strong recruitment for year classes 1998–2007, but poor recruitment after this period. Fproxy was stable when the stock peaked but has decreased in recent years. Catches since 2013/14 have been on average advice and National TAC.

Form 9h Issue 2 June 2021 Page 48 of 103

⁸³ https://www.hafogvatn.is/static/extras/images/11-witch1259417.pdf

⁸⁴ https://www.hafogvatn.is/static/extras/images/19-tusk1259450.pdf

⁸⁵ https://www.hafogvatn.is/static/extras/images/20-anglerfish1259454.pdf



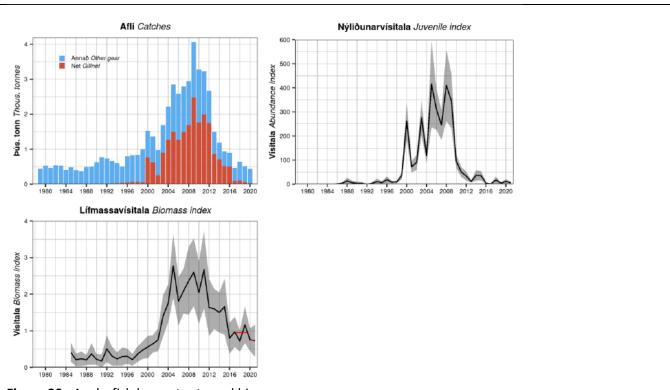


Figure 29. Anglerfish harvest rate and biomass.

STÓRKJAFTA - MEGRIM (Lepidorhombus whiffiagonis)86

IS-SMB juvenile index declined rapidly between 1989 and 1994. It stayed low until 1999, after which it increased and remained high until 2012. Since 2013 the juvenile index has remained very low. The biomass index has for the most part followed the fluctuations in the recruitment index. It remained stable in 2006-2018 but in the past two years the biomass index has declined and has not been lower since 2001. Megrim is only caught as a bycatch and usually in small quantities (average of around 400 tonnes a year in the past decade). In 2020, approximately 52% of landed megrim was fished in Nephrops trawl with the rest caught in other gears. To ensure stock conservation, the MFRI has made for the first time a recommendation on TAC for megrim for the 2021/2022 fishing year.

Form 9h Issue 2 June 2021 Page 49 of 103

⁸⁶ https://www.hafogvatn.is/static/extras/images/12-megrim1259421.pdf



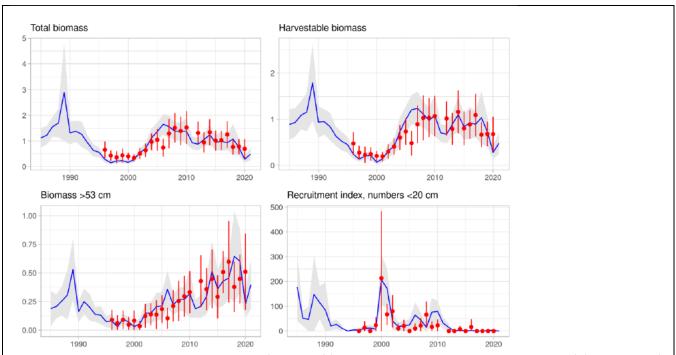


Figure 30. Megrim. Total biomass indices (upper left) and harvestable biomass indices 40 cm) (upper, right), biomass indices of larger ind. 53 cm) (lower left) and juvenile abundance indices (≤20 cm) lower right from the spring survey (blue) from 1985 and autumn survey (red) from 1996, along with the standard deviation.

Endangered, Threatened and Protected (ETP) and vulnerable species interactions

Context to the ling fishery. Some of the updates below are only partially relevant to the ling fishery because although (cod) gillnets are responsible for the majority of issues relating to seabird and marine mammal bycatch, ling catches from gillnet gear in the past 5 years have generally been limited, at around 6% of total gillnet catches. However, bycatch updates from longline (main gear) and trawl gear (second most important gear for ling) are certainly more relevant to the ling fishery.

The MFRI has not provided any further bycatch data for marine mammals and seabirds. The latest data from 2016 to 2019 was provided at the previous surveillance.

Relevant updates for species for which data is available is provided below. All the species below were identified and analyzed as vulnerable or ETP species in the full assessment that resulted in the current certificate for this fishery (see relevant audit report at https://www.responsiblefisheries.is/certification/certified-fisheries).

Harbour Porpoises (Phocoena phocoena)

Harbour porpoises are classified as Least Concern in the IUCN Red List⁸⁷ (population trend unknown, last assessed in 2020). They are also classified as Least Concern in the Icelandic National Redlist (based on a 2016 assessment)⁸⁸. Annual estimates of harbour porpoise by-catch have decreased in recent years as gillnet effort has decreased from

Form 9h Issue 2 June 2021 Page 50 of 103

⁸⁷ https://www.iucnredlist.org/species/17027/50369903

⁸⁸ https://www.ni.is/node/27406



a high of 7,300 animals in 2003 to about 1600 animals in $2009-2013^{89}$ and down to about 750 animals in 2014-2015.

The latest Report of the NAMMCO Scientific Committee Working Group on Harbour Porpoise (19-22 March 2019)⁹⁰ reported the following about the Icelandic harbour porpoise population.

After reviewing the assessment and noting the recent decline in by-catch, the WG agreed that there was no specific cause for concern for harbour porpoises in Iceland. However, they also concluded that the lack of time and expertise meant they were not in a position to provide management advice on sustainable removals.

An aerial survey in Iceland is planned for harbour porpoise in 2023.

Harbour seals

The MFRI 2021 advice for harbour seals⁹¹ indicates that the 2020 harbour seal census resulted in a population estimated of 10,319 animals (95% confidence intervals: 6,733-13,906). The current population estimate is 69% lower than the first abundance estimate from 1980 and the estimate is 14% under the management objective of 12 thous. Animals (Hafrannsóknastofnun 2021). In 2019, new regulation regarding seal hunting in Iceland was enacted (Atvinnuvega- og nýsköpunarráðuneytið 2019). All seal hunting is banned, but it is possible to obtain an exemption for traditional hunt. It is also forbidden to sell Icelandic seal products. Bycatch in gillnets is probably the highest mortality risk for harbour seals in Iceland currently. Limited data are available on seal bycatch, but data collected by on-board observers of the Directorate of Fisheries, and in the MFRI gillnet survey, indicate that on average, 1389 (coefficient of variation, CV=35) harbour seals have been bycaught annually in the lumpfish fishery between 2014 and 2018. Bycatch in cod gillnet fishery and bottom trawls is less common and more uncertainty associated with the bycatch estimates in those fisheries. Between 2014 and 2018, it has been estimated that annually, 15 harbour seals were bycaught in cod gillnet fisheries (CV=102) and 17 harbour seals in bottom trawls (CV=100) (Hafrannsóknastofnun, 2019). Negative effects from the cod gillnet fisheries (and associated fisheries that land fish in those nets) are considered to be very limited.

Other marine mammals

The MFRI confirmed that no interaction with Blue whales and Northern right whales recorded in recent years.

There are no further updates from NAMMCO or the MFRI in relation to other marine mammal species (i.e. seals), aside from what we reported in the previous surveillance report.

Pingers testing

The MFRI has been conducting pinger/acoustic device testing in gillnet fisheries for several years now, with mixed results. The last device tested in 2019-2020 showed promise, and publication on the results and possible larger scale trials were planned for 2021 (MFRI, personal communication, November 4th 2021).

Gulper sharks

Form 9h Issue 2 June 2021 Page 51 of 103

⁸⁹ Pálsson ÓK, Gunnlaugsson Th, and Ólafsdóttir D. 2015. By-catch of seabirds and marine mammals in Icelandic Fisheries. Marine Research no 178. https://www.hafogvatn.is/static/research/files/fjolrit-178pdf

⁹⁰ https://nammco.no/wp-content/uploads/2019/02/final-report hpwg-2019.pdf

⁹¹ https://www.hafogvatn.is/static/extras/images/radgjof-landselur20201286028.pdf



Some catch of leaf scale gulper sharks has been recorded, last in 2016. Survey trends are presented below.

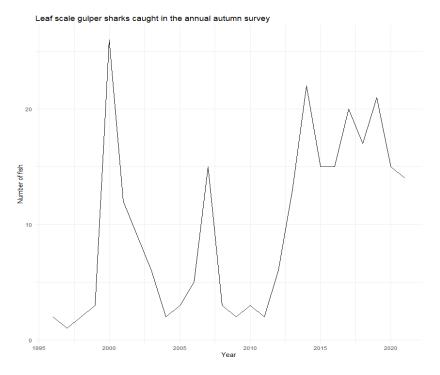


Figure 31. Leaf scale gulper shark caught in the annual autumn survey, from 1995 to 2021.

Grey skate (*Dipturus flossada / batis*) landed catch in 2019 was 194 t, and 160 t in 2020. Survey abundance is variable but has been on average relatively stable in recent years.

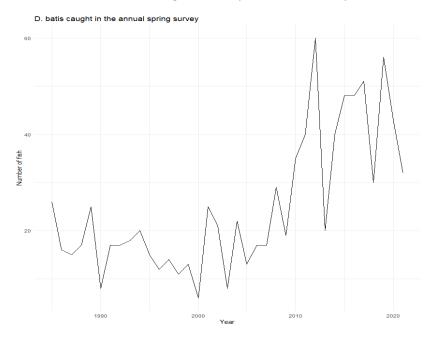


Figure 32. D. batis caught in the annual spring survey, from 1985 to 2021.

Form 9h Issue 2 June 2021 Page 52 of 103



Landed catch of dogfish (Squalus acanthias) was 1 t in 2019 and 3 t in 2020. Survey trends are very sporadic.

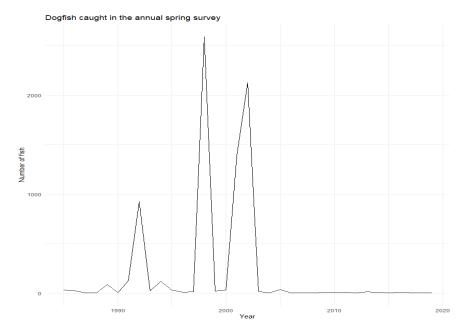


Figure 33. Dogfish caught in the annual spring survey, 1985 to 2021.

Landed catch of Greenland shark (*Somniosus microcephalus*) was 6 t in 2019 and 2 t in 2020. Survey trends are also very sporadic.

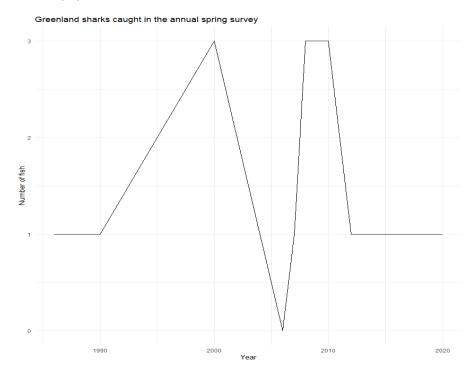


Figure 34. Greenland shark caught in the annual spring survey.

Form 9h Issue 2 June 2021 Page 53 of 103



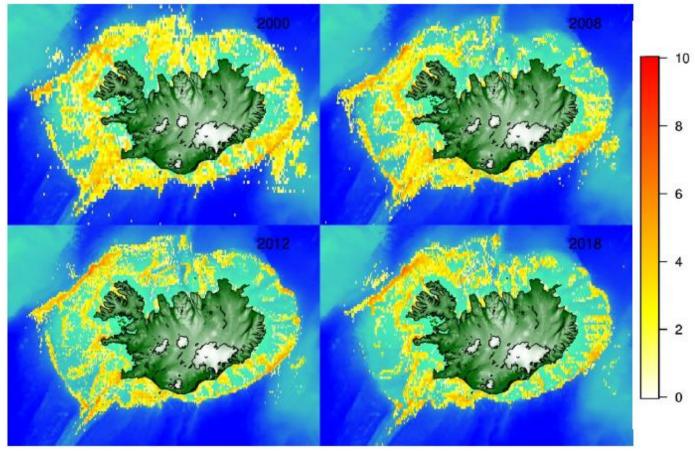
Landed catch of porbeagle in 2019 was 2.6 t and 3.6 t in 2020.

Porbeagles (*Lamna nasus*) are rarely caught in surveys, but two were caught in the autumn survey in 2021 and one in the gillnet survey in 2019.

6.5.1.1 Habitat

Trawl effort spatial extent

The ICES 2020 Icelandic ecosystem overview report⁹² indicates that within the ecoregion, abrasion caused by bottom trawls has been shown to impact fragile three-dimensional biogenic habitats in particular (e.g. sponge aggregations, coral gardens, and coral reefs), with impacts happening mainly in deeper waters (> 200 m). Effects of bottom trawling on soft substrates in shallow waters have been shown to be minor. Other impacts involve overturning boulders, scouring the seabed, and direct removal of and/or damage to epifaunal organisms. Using vessel monitoring system (VMS) and logbook data ICES estimates that mobile bottom trawls used by commercial fisheries in the 12 m+ vessel category have been deployed over approximately 132,485 km² of the ecoregion in 2018, corresponding to ca. 17.5 % of the ecoregion's spatial extent. A map of spatial distribution of bottom trawl effort is shown below. The Icelandic bottom trawl fleet consists of about 50 vessels (30–80 m length) fishing mainly for cod, haddock, saithe, redfish, and Greenland halibut.



Form 9h Issue 2 June 2021 Page 54 of 103

⁹² https://www.ices.dk/sites/pub/Publication%20Reports/Advice/2020/2020/EcosystemOverview IcelandicWaters 2020.pdf

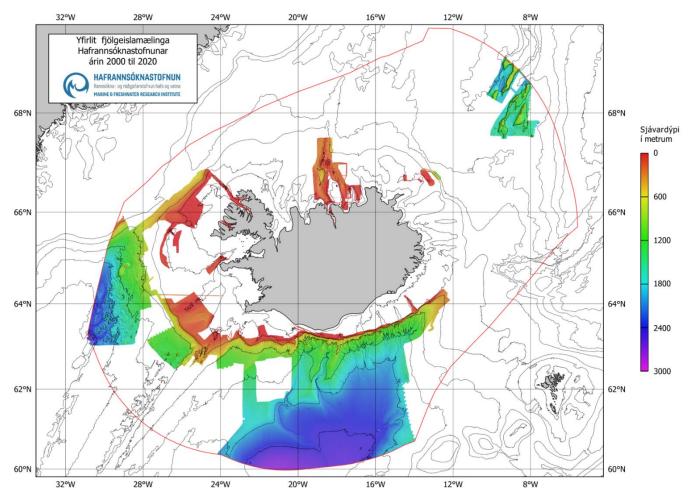


Figure 35. Spatial distribution of bottom-trawl effort (1000 kW hr) based on logbooks from trawl fishery targeting demersal fish, shrimp, and Norway lobster in 2000, 2008, 2012, and 2018.

Habitat mapping

Seabed mapping is one of the Marine and Freshwater Research Institute's projects which started with the launching of the research vessel, Arni Fridriksson RE 200, in the year 2000. The vessel is equipped with a multibeam echo sounder which enables a detailed mapping of the seabed. Until spring 2017 the multibeam echo sounder was of the type Kongsberg EM 300 (30 kHz, 135 beams, 2°x2°) but was then updated to Kongsberg EM 302 (30 kHz, 432 beams, 1°x2°, water column data) and a subbottom profiler, Kongsberg TOPAS PS18.

From the year 2017 the seabed mapping project is one of MFRI's major initiatives for the next 12 years. The main emphasis is to gain information within the economic zone which is useful for multifaceted purpose and is a prerequisite for scientific approach for sustainable utilization, protection and research of resources in the ocean, on, in and under the seabed. The detailed mapping has been valuable for the research of the marine environment, the physical properties of the ocean and the marine geology. Mapping fishing grounds and vulnerable areas, i.e. benthic communities and habitats, has played a significant role. An update of their work has been provided below.



Form 9h Issue 2 June 2021 Page 55 of 103



Figure 36. MFRI overview of seabed mapping in Icelandic waters between 2000 and 2020. Source: https://www.hafogvatn.is/en/research/seabed-mapping.

NovasArc project

Records of sensitive benthic species were used in the project NovasArc – a Nordic project on vulnerable marine ecosystems and anthropogenic activities in arctic and sub - arctic waters (https://novasarc.hafogvatn.is). In the NovasArc project, distribution forecast maps were prepared for sensitive species off the Faroe Islands, eastern Greenland, Iceland and Norway. The forecast maps indicate areas that could be suitable for these species based on available information on known distribution and environmental factors related to them (Buhl - Mortensen et al. 2019)⁹³. These maps were also compared to the footprint of bottom fishing and the collision between them discussed. The project was a collaborative project of the Marine Research Institute with Havstovan in the Faroe Islands and the Institute of Marine Research in Bergen, supported by the Nordic Council of Ministers NORDEN.

The 2019 NovasArc report highlighted through a risk assessment method that within the Icelandic EEZ, overlap between the fishing effort and the optimal predicted habitat was high for several VMEs, including sublittoral sea pen communities (54.8% of their optimal habitat), hard bottom sponge aggregations (51.2%), stylasterid corals (50.5%), cold-water coral reefs (50.4%), soft bottom sponge aggregations (41.6%), and hard bottom gorgonians (42.3%). However, the authors also note that historical trawl disturbance may have decreased the amount of suitable habitat for these benthic groups.

Also, a paper was published by Burgos et. al (2020)⁹⁴ based on the findings of the Novasarc work. The group that produced this publication has received an additional funding to develop this work further including managemental aspects in 2021. The MFRI highlighted during the November 2021 site visits that Novasarc II is now ongoing and will concentrate on updating predictive models and discuss the output for managemental purposes.

Benthos recorded in the MFRI survey

Recording of benthic animals as a bycatch in the autumn MFRI trawl took place for the fifth time in 2020 ((Jakobsdóttir et al. 2020⁹⁵) (Figure 37). Benthic animals were collected at 105 stations. Benthic animals are classified into species as far as possible, counted and weighed. Amount of benthic animals in tows ranged from 0.028 kg to 97.5 kg and the number of individuals counted in tow ranged from 1 to 1,213 (Fig. 21). The largest number of individuals were fungi. Maximum number of identified species or groups in tow there were 71 species at a station west of Kolbeinseyjarhrygg and the fewest species, a total of 3, occurred two stations in the continental shelf south of the country. At one point west of Reykjanes was the total weight of benthic animals in a tow was 97.5 kg and a total of 50 species, most of which contained 80 kg of coral. Sponges weighed the most at other stations. Six benthic species were identified at the Faroe Islands ridge that have not occurred in previous surveys. A total of over 700 species have been identified from the five autumn surveys since benthos bycatch has been recorded.

Form 9h Issue 2 June 2021 Page 56 of 103

⁹³ http://norden.diva-portal.org/smash/get/diva2:1304079/FULLTEXT02.pdf

⁹⁴ https://www.frontiersin.org/articles/10.3389/fmars.2020.00131/full

⁹⁵ Klara Björg Jakobsdóttir, Höskuldur Björnsson, Jón Sólmundsson, Kristján Kristinsson, Steinunn Hilma Ólafsdóttir og Valur Bogason. 2020. Protected areas within Iceland's territorial waters and fragile ecosystems. Summary for the Ministry of Industry and Innovation of the available data from areas in the sea around Iceland that have been closed for over 10 years and fishing with demersal gear has been restricted or banned. HV 2021-49 https://www.hafogvatn.is/static/research/files/hv2020-54.pdf



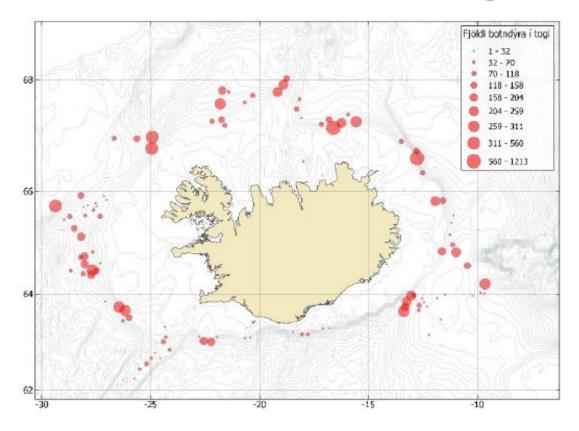


Figure 37. Benthos recorded in the autumn Icelandic autumn groundfish survey in 2020. Number (kg) per tow.

The Ministry of Industry and Innovation has begun work on formulating a protection policy for vulnerable bottom ecosystems (or vulnerable marine ecosystems) within the Icelandic economic zone to shape procedures for the protection of fragile benthic ecosystems based on international standards criteria that Iceland is signatory to. This includes defined demersal fishing areas and protected areas. Therefore, the Ministry requested that the Marine Research Institute compile information in addition to evaluating five aspects of fragile benthic ecosystems, reported on by Ólafsdóttir et al. 2021⁹⁶. These five aspects are:

- 1. An assessment of which species in Icelandic waters are considered fragile ecosystems in Iceland. At the same time, an overview of the state of knowledge is compiled the distribution and density of the species. The summary will take into account FAO guidelines as well as the work of ICES, NAFO and NEAFC.
- 2. Define for each species or groups that can be considered as characteristic species ecosystems, when their density is considered so high that an area is considered to be a fragile ecosystem.
- 3. Perform an analysis of any of the areas that have been closed for a long time to evaluate if it meets the criteria for being considered a vulnerable bottom ecosystem.
- 4. Propose a definition of what can be considered a significant negative effect from bottom fishing gear on fragile bottom ecosystems.

Form 9h Issue 2 June 2021 Page 57 of 103

_

⁹⁶ Steinunn Hilma Ólafsdóttir, Stefán Á. Ragnarsson, Julian M. Burgos, Einar Hjörleifsson, Klara Jakobsdóttir og Guðmundur Þórðarson. 2021. Protection of fragile benthic ecosystems. Summary of information and evaluation of five factors is concern sensitive bottom ecosystems for the Ministry of Industry and Innovation. HV 2021-50 https://www.hafogvatn.is/static/research/files/hv2021-50.pdf



5. Define demersal fishing areas where fishing has taken place for the past 20 years (or other years if this describes fishing in recent decades better), with bottom fishing gear (bottom trawls, seines, nets, lines, dredges).

One of the outputs of the report is shown below. The map below shows details of closed areas (in grey), and in yellow or red the distribution of areas where bottom trawling has taken place for 4 years or less and 5 years or more between 2009-2019. Light yellow surfaces show shrimp and lobster trawl fishing grounds.

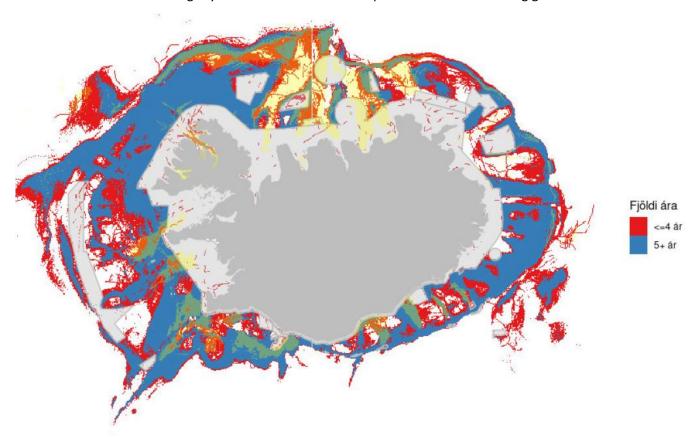


Figure 38. Long term closures and selected fishing distribution around Iceland between 2009-2019.

Long term area closures

Fiskistofa has created a new GIS platform where all spatial data relevant to Icelandic fisheries management has been integrated. The figure below for example contains information on long term spatial closures in Iceland.

Form 9h Issue 2 June 2021 Page 58 of 103



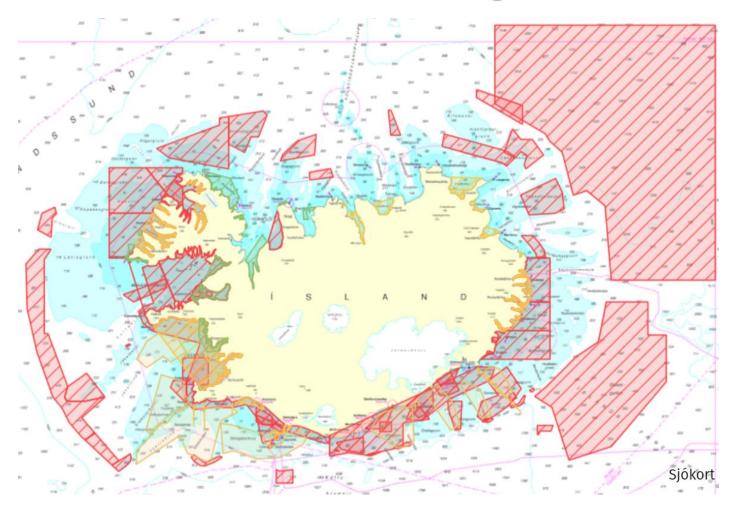


Figure 39. Regulatory long-term closures in Iceland, all gear types. Red closures tend to be bottom trawl and sometime all gear closures. Yellow/orange boxes with internal lines near the coast (East, West and North West) are longline closures. Open yellow/orange boxes south and southeast of Iceland are lobster trawl restricted areas. For details on each closure including dates and gear restrictions please click on each red box in the Atlas/GIS website managed by Fiskistofa at http://atlas.lmi.is/mapview/?application=haf.

Bottom trawl effort from the same map can be seen in the figure below.

Form 9h Issue 2 June 2021 Page 59 of 103



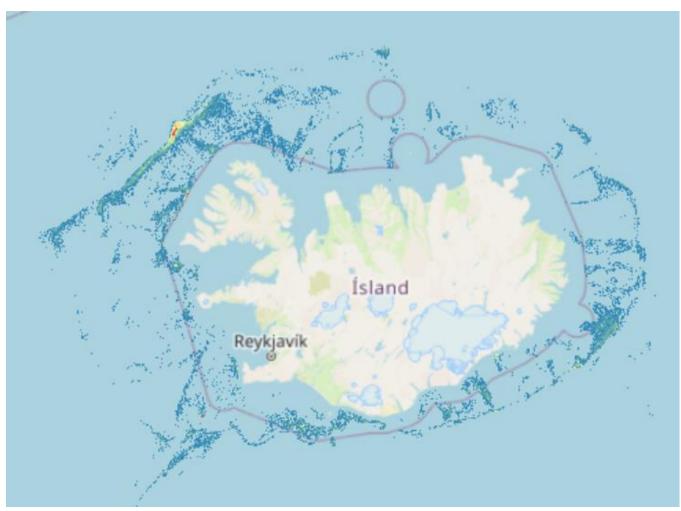


Figure 40. Bottom trawl effort in Iceland. Red areas indicate highest effort, yellow areas indicate medium effort, while blue dots indicate lower effort. Source: Atlas/GIS website managed by Fiskistofa at http://atlas.lmi.is/mapview/?application=haf.

The MRFI has proposed new closures to protect vulnerable ecosystems to the Ministry of Fisheries.

6.5.1.2 Foodweb considerations

Ling feed on smaller fish such as herring, flatfishes, and other codfishes, as well as benthic invertebrates. Ling are in turn predated upon by marine mammals; however, they do not represent a key prey species in Icelandic food webs.

For the current fishery there are no further updates in terms of foodweb considerations aside from the data from Sturludottir *et. al.* 2018 ⁹⁷ which described the results of an ecological end-to-end model built using the Atlantic framework for the Icelandic marine ecosystem, and in which Icelandic common ling (likely grouped within the classes FOC=Other codfish, FDC=Demersal commercial or FDF=other demersal fish) was found to be reasonably well connected to other key fish species as both prey and predator, and as such did not appear to be a key prey species in the Icelandic marine ecosystem, like capelin for example.

Form 9h Issue 2 June 2021 Page 60 of 103

⁹⁷ https://www.sciencedirect.com/science/article/pii/S0165783618301620



Update on consistency to the fundamental clauses of the RFM Fishery Standard 6.6

This section includes a brief update on changes in the fishery relevant to the fundamental clauses of the IRF Fishery Standard and a statement of continuing consistency (or not) to those fundamental clauses.

Section 1. Fisheries Management

6.6.1 Clause 1.1 Fisheries Management System and Plan for Stock Assessment, Research, Advice and **Harvest Controls**

- 1.1 Fisheries Management System and Plan for Stock Assessment, Research, Advice and Harvest Controls including:
 - The fisheries management system
 - The fisheries management plan

Summary of relevant **Overview** changes:

The fisheries management consists of a network of organisations and agencies with a legal basis in terms of a suite of laws and regulations. The Ministry of Industries and Innovation has the ultimate responsibility, the Directorate of Fisheries is the executive body, the Coast Guard does control and surveillance and the MFRI is the scientific institution that provides advice to the Ministry. Internationally, ICES organizes and approves assessment and management plan evaluation. The legal basis for the management is a suite of laws and regulations. Laws are given by the Parliament (Althingi), regulations are given by the Ministry.

The main regulations are quota regulations of the catches in an ITQ system, technical regulations (gear standards, mesh sizes etc), area closures (permanent and temporary, including short term closures), landing obligations in authorized ports where the catches have to be weighed by authorized staff and a discard ban. There are rules for minimum landing size – smaller fish has to be landed but the fisher gets only a fraction of the payment. There are a range of special regulations for small coastal boats and regulation of tourist fishery (which also has quotas). Log books are compulsory, and recently, only electronic logbooks (or mobile phone apps) are accepted. The fishing year in Iceland runs from 1st September - 31st August.

All catches have to be accounted against quotas, and there is an active marked or selling and buying quotas as needed. For most stocks, including ling, quotas can be transferred between years and between species, within certain bounds.

The management plan includes the measures noted above. It has a harvest rule for deriving the total quota from a stock assessment. The plan includes reference points for biomass and exploitation rate. Such plans are generally developed by Iceland, mostly by the MFRI, and evaluated and endorsed by ICES.

References:

Please refer to the footnotes and references in the text above, the summary/background section and the Reference section at the end of this document.

Statement of continuing consistency to the IRF Fishery Standard

The fishery continues to remain consistent with the standard.

Form 9h Issue 2 June 2021 Page 61 of 103



6.6.2 Clause 1.2 Research and Assessment

1.2 Research and Assessment

Summary o relevant changes:

of Ling is regarded as a local Icelandic stock and assessed as such. The assessment is based on catches in numbers at length and age-length distributions. In addition, data from the spring bottom trawl survey (amounts caught and biological sample) are used. The total amounts landed is provided by the Directorate according to the landings reported by landing sites There is a well-organized system for sampling of catches.

The assessment is done with a forward projecting length and age disaggregated stock model fitted to catch and survey data. The software (Gadget) is publicly available and is used for several Icelandic stocks.

The assessment method was established and approved by ICES in a benchmark process in 2017, and has remained unchanged since then. As the time-series of data is still short, the perception of the state and history of the stock may change substantially form year to year. In the 2021 MFRI assessment⁹⁸ (Figure below), biomass estimates were revised downwards and mortality estimates upwards, which also led to reduced catch recommendations for next year when following the harvest rule. Nevertheless, there is no doubt that the stock is in a good shape, but that the recruitment remains low.

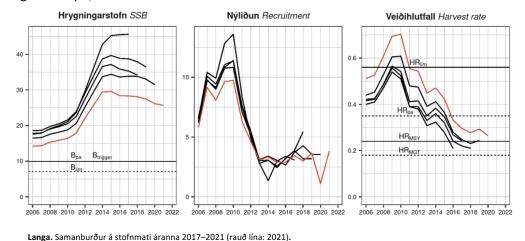


Figure 41. Main results of 2021 assessment, including historic retrospective deviations.

Changes since last year

There has not been any changes to the methods and procedures for assessment for ling in recent years, only the inclusion of one more years data, which led to an downwards adjustment of the stock abundance estimate and upwards adjustment of the harvest rate estimate.

Form 9h Issue 2 June 2021 Page 62 of 103

Ling. Current assessment (red line) compared with previous estimates (2017–2020).

⁹⁸ https://www.hafogvatn.is/static/extras/images/17-ling1259442.pdf



1.2 Research and Assessment

References: Please refer to the footnotes and references in the text above, the summary/background

section and the Reference section at the end of this document.

Statement of continuing

consistency to the IRF Fishery The fishery continues to remain consistent with the standard.

Standard

Clause 1.3 Stock under Consideration, Harvesting Policy and the Precautionary Approach 6.6.3

- 1.3 Stock under Consideration, Harvesting Policy and the Precautionary Approach including:
 - 1.3.1 The precautionary approach
 - 1.3.2 Management targets and limits
 - Harvesting rate and fishing mortality 1.3.2.1
 - 1.3.2.2 Stock biomass
 - 1.3.2.3 Stock biology and life-cycle (structure and resilience)

changes:

Summary of relevant The precautionary approach is implemented by applying a harvest rule with a target harvest rate of 0.18, well inside the range defined by precautionary reference points. These reference points, that are tabulated below, were established by ICES at the benchmark process in 2017 and adopted by Icelandic authorities. The lowest observed SSB (9930 kt in 1992, as estimated in 2017) was taken as Bpa, and Blim was set by dividing by a safety margin of 1.4. The harvest rate reference points (HR: Yield as fraction of biomass of fish > 75 cm) were derived by simulations approved by ICES. According to these simulations, the harvest rate leading to maximum long-term yield (H_{MSY}) is 0.24 and the harvest rate with 50% probability of SSB < B_{lim} is 0.56, corresponding to an F_{lim} = 0.7.

Table 12. Precautionary and management reference points.

Nálgun	Gátmörk	Gildi	Grundvöllur
Framework	Reference point	Value	Basis
	SSB _{MGT}	9930	
Aflaregla			B _{pa}
	HR _{MGT}	0.18	Veiðihlutfall af viðmiðunarstofni (B ₇₅₊), leiðir til langtíma
			hámarsksafraksturs. Vænt gildi veiðihlutfalls, þegar veitt er
			samkvæmt aflareglu, er milli 0.12 og 0.28.
Management plan			Percentage of biomass 75+ cm. Leads to long-term MSY.
			Realized HR can range from 0.12-0.28.
MSY	MSY-B _{trigger}	9930 t	Bpa
	HR _{MSY}	0.24	Slembireikningar innan Gadget líkans
			Stochastic projections
	F _{MSY}	0.284	Slembireikningar innan Gadget líkans
			Stochastic projections
Varúðarnálgun	B _{lim}	7090 t	B _{pa} /1.4
Precautionary approach	B _{pa}	9930 t	B _{loss}
	F _{lim}	0.7	Veiðidánartala sem leiðir til þess að hrygningarstofn er yfir B _{lim}
			með 50% líkum
			Equilibrium F which will maintain the stock above Blim with a
			50% probability
	F _{pa}	0.41	95% líkur á að veiðidánartala sé undir F _{lim}
	-		95% probability that true F is below F _{lim} .
	HR _{lim}	0.56	Veiðihlutfall sem leiðir til þess að hrygningarstofn er yfir B _{lim}
			með 50% líkum
			Equilibrium HR which will maintain the stock above B _{lim} with a
			50% probability
	HR _{pa}	0.35	95% líkur á að veiðihlutfall sé undir HR _{lim}
			95% probability that true HR is below HR _{lim} .
		1	

Management targets. The management plan has a target harvest rate of 0.18. This HR leads to almost the maximum long term yield. The relatively low HR reduces the risk caused by uncertain assessment with only minor loss of long term average catch. In line with ICES technical guidelines the MSY B_{trigger} is set as B_{pa}, The rule is to reduce the HR linearly towards

Form 9h Issue 2 June 2021 Page 63 of 103



- 1.3 Stock under Consideration, Harvesting Policy and the Precautionary Approach including:
 - 1.3.1 The precautionary approach
 - 1.3.2 Management targets and limits
 - 1.3.2.1 Harvesting rate and fishing mortality
 - 1.3.2.2 Stock biomass
 - 1.3.2.3 Stock biology and life-cycle (structure and resilience)

the origin for SSB below $MSYB_{trigger} = 9930 \text{ t.}$ As the harvest strategy is to constrain the exploitation rate (HR), and the HR is associated with a low risk of recruitment overfishing, a separate biomass target is considered redundant and has not been defined.

Harvest rule.

The official formulation⁹⁹ is the following:

The management strategy for Icelandic ling is to maintain the exploitation rate at the rate which is consistent with the precautionary approach and that generates maximum sustainable yield (MSY) in the long term.

According to the Harvest Control Rule (HCR) the TAC for the fishing year y/y+1 (1 September of year Y to 31 August of year y+1) as 18% (HRMGT) of the biomass of ling 75cm and larger (BRef,y) in the assessment year (y) calculated as:

$$TACy/y+1 = HRMGT*BRef,y$$

If the spawning stock biomass (SSB) falls below 9 930 tonnes (MGT Btrigger), the HCR dictates that harvest rate shall be reduced linearly to zero based on the ratio of the SSB estimated and MGT Btrigger, the TAC for the fishing year y/y+1 is then calculated as:

$$TACy/y+1 = HRMGT* (SSBy/MGT Btrigger) * BRef, y$$

Both the reference points and the harvest rule have been unchanged since 2017, and the stock remains within the expected bounds. There are no specific revision plans at present.

Further protective measures include area closures and rules for landing of undersized fish. Closed areas can be permanent, which are defined in regulations and remain unchanged from year to year, as well as temporary closures (normally for 3 weeks) of areas where undersized fish are caught. Undersized ling has not led to closures in recent years.

The management of temporary closures was moved from MFRI to the Directorate last year.

Changes since last year. None of the rules or reference points were changed last year. Despite a downwards revision of the assessed stock abundance, the state of the stock relative to the reference points is the same, with one exception: The harvest rate according to the last estimate is now estimated above the target, although the downward trend persists.

99

Form 9h Issue 2 June 2021 Page 64 of 103

https://www.government.is/topics/business-and-industry/fisheries-in-iceland/



1.3	 Stock under Consideration, Harvesting Policy and the Precautionary Approach including: 1.3.1 The precautionary approach 1.3.2 Management targets and limits 		
	1.3.2.1 Harvesting rate and fishing mortality		
	1.3.2.2	Stock biomass	
	1.3.2.3	Stock biology and	d life-cycle (structure and resilience)
Iceland has sent a alia ling in2022.			t a request for a new benchmark and revision of management plans for inter
Ref	References: Please refer to the footnotes and references in the text above, the summary/backg section and the Reference section at the end of this document.		
Statement of continuing consistency to the IRF Fishery Standard		•	The fishery continues to remain consistent with the standard.

6.6.4 Clause 1.4 External Scientific Review

1.4 External Scientific Review			
Summary of relevant	f relevant ICES ¹⁰⁰ is regarded as the relevant scientific body. It organizes stock assessments, performs		
changes:	evaluations of management plans and advises on a wide range of issues within marine		
	science, including fisheries management. The assessment and the management plan for		
	tusk were evaluated and approved in 2017. The approved procedures have been followed		
	since then.		
References:	Please refer to the footnotes and references in the text above, the summary/backgrou		
	section and the Reference section at the end of this document.		
Statement of continuing			
consistency to the IRF Fishery		The fishery continues to remain consistent with the standard.	
Standard			

6.6.5 Clause 1.5 Advice and Decisions on TAC

0.0.5 Clause 1.5 Advice and Decisions on TAC				
1.5 Advice and Decisions on TAC				
Stock assessment and advice, including advice on harvest rules, TACs and reference points				
is provided by ICES. The process involves all relevant nations and the advice is for all area				
The advice is published on the MFRI website once it is ready ¹⁰² . Normally, the MFRI advice				
follows the ICES advice. The Minister of Fisheries and Agriculture decides on the TAC of the				
ling stock for each fishing year (Sept –Aug) in accordance to law (Fisheries Management Act				
116), based on HCR and the advice mentioned above. Formally, the minister has the				
authority to deviate from the advice, but this does not happen in practice.				
The Icelandic ling stock is a local stock confined to Icelandic waters, and is managed by				
Iceland alone.				
Please refer to the footnotes and references in the text above, the summary/background				
section and the Reference section at the end of this document.				

100 http://www.ices.dk

Form 9h Issue 2 June 2021 Page 65 of 103



1.5 Advice and Decisions on TAC	
Statement of continuing	
consistency to the IRF Fishery	The fishery continues to remain consistent with the standard.
Standard	

Form 9h Issue 2 June 2021 Page 66 of 103



Section 2. Compliance and Monitoring

6.6.6 Clause 2.1 Implementation, Compliance, Monitoring, Surveillance and Control

2.1 Implementation, Compliance, Monitoring, Surveillance and Control

Summary o relevant changes:

of The Icelandic Directorate of Fisheries, or Fiskistofa¹⁰³, is an independent administrative body responsible to the Fisheries Minister, in charge of the day to day implementation of the Act on Fisheries Management and related legislation, for day-to-day management of fisheries and for supervising the enforcement of fisheries management rules. More specifically, the Directorate of Fisheries works in accordance with the following Acts, the Directorate of Fisheries Act (no. 36/1992)¹⁰⁴, the Fisheries Management Act (no. 116/2006) 105, the Act on Fishing in Iceland's Exclusive Economic Zone (no. 79/1997), the Act concerning the Treatment of Commercial Marine Fish Stocks (no. 57/1996) and the Act on a Special Fee for Illegal Marine Catch (no. 37/1992). Accordingly, it issues fishing permits to vessels and allocates catch quotas, imposes penalties for illegal catches, supervises the transfer of quotas and quota shares between fishing vessels, monitors vessels using the VMS system e-logbooks, controls the reporting of data on the landings of individual vessels and monitors the weighing of catches¹⁰⁶. It also provides supervision on board fishing vessels and in ports of landing (i.e. shore based monitoring), which involves inspecting the composition of catches, fishing equipment and handling methods. It works closely with the Icelandic Coast Guard, which carries out fisheries inspection at sea, monitors the EEZ and receives required notifications from vessels, Port Authorities and the MFRI.

The Icelandic Coast Guard¹⁰⁷ is responsible for control at sea, both of the catches and the quality of the vessels. It performs sea and air patrols of Iceland's 200-mile exclusive economic zone and 12-mile territorial waters, and monitoring of fishing within the zone in consultation with the Marine and Freshwater Research Institute and Ministry of Industries and Innovation. The Coast Guard operates the Icelandic Maritime Traffic Service within its operations centre which has a key role in ensuring safety at sea, but can also take action if the behaviour of a fishing vessels is unusual.

The Fisheries Management Act sets out penalties for the violation of its provisions, or rules adopted by virtue of it, which are provided in detail in the Act Concerning the Treatment of Commercial Marine Fish Stocks (Act No. 57 1996¹⁰⁸). Provisions of the Act on a Special Fee for Illegal Marine Catch¹⁰⁹ are also applied as appropriate. Penalties range from the issue of reprimands by the Directorate of Fisheries and the suspension of commercial fishing permits to fines and, in cases of serious or repeated deliberate violation, imprisonment for up to six years (Article 24 and 25 of Act No. 116/2006).

Form 9h Issue 2 June 2021 Page 67 of 103

¹⁰³ https://www.fiskistofa.is/umfiskistofu/

¹⁰⁴ https://www.althingi.is/lagas/149a/1992036.html

¹⁰⁵ https://www.ecolex.org/details/legislation/fisheries-management-act-1990-lex-faoc003455/

¹⁰⁶ http://www.fiskistofa.is/english/about-the-directorate/

¹⁰⁷ http://www.lhg.is/english

¹⁰⁸ https://www.althingi.is/lagas/149a/1996057.html

¹⁰⁹ https://www.althingi.is/lagas/149a/1992037.html



Summary of relevant updates in 2021

Temporary/sudden closures (generally 2 weeks triggered by high juvenile abundance on fishing grounds) are announced by the Coastguard on VHF radio on a specified wavelength and on the radio before the news and weather (Fisheries Directorate pers. com. site visit November 2021). They are also published on the MFRI website. The short-term closure monitoring (and issuing of) was transferred to Fiskistofa in the fall of 2020. Some regulation regarding the short-term closures was also changed in 2020, whereby the trigger size limit was increased for cod, which led to significant decrease in the number of closures. An updated table as provided by the management authorities (MFRI and Fiskistofa) is shown below.

Table 13. Short term closures in Iceland for the years 2018-2021.

Year	Species	Number of closures
2018	Cod	90
2018	Saithe	4
2018	Shrimp	2
2018	Haddock	1
2019	Cod	50
2019	Haddock	1
2020	Cod	9
2020	Haddock	1
2020	Greenland halibut	1
2021	Sea cucumber	2
2021	Cod	3
2021	Haddock	1

Directorate Inspections at Sea

Days spent by Fisheries Directorate inspectors at sea inspecting vessels is shown in Table 8. The number has remained consistent with previous years.

Enforcement by Fiskistofa

The Directorate of Fisheries monitors compliance with laws and regulations which apply to fishing, handling of commercial stocks and treatment catch. In many cases, the Directorate of Fisheries is intended to respond to violations of laws and regulations through the application of administrative sanctions. Sanctions are intended to have a protective effect to reduce or prevent further violations. The main resources available to the Directorate of Fisheries for violations are reprimands and revocation of a fishing license. Alleged violations can also be prosecuted by the police and in some cases it is the only available remedy to respond to violations. Then the Directorate of Fisheries can in individual cases, deprive individuals of a fishing license to enforce law enforcement and rules.

Based on the latest available 2020 Fiskistofa report, in 2020, 164 cases were suspected of violations. Table 9 contains information on the number of cases by category.

Form 9h Issue 2 June 2021 Page 68 of 103



Table 10 also contains information regarding the penalties for suspected violations. The information does not show whether the decision of the Directorate of Fisheries has been repealed or amended by a ruling of the industry and the Consumer Innovation Council. The information in the tables cannot be compared with each other. One case could deal with several types of offenses. This can result in penalties and correction of catch registration. In addition, several violations by the same party may have been merged into one case.

The Directorate of Fisheries sent 470 letters due to catch logbooks not being retuned on time and 1,321 cases arose due to fishing in excess of catch quotas, which then must be rectified by purchasing additional quota to balance the books or no further fishing is permitted.

Enforcement by the Icelandic Coast Guard

At sea surveillance is primarily the remit of the Icelandic Coast Guard. The Icelandic Coast Guard monitors commercial fishing vessels in Iceland's EEZ on a continuous basis. There are requirements surrounding the reporting of vessel position (manually or using VMS systems) and the reporting of catch on entering or leaving Icelandic waters, among others.

During the remote audit in November 2021 the ICG reported that surveillance in 2020 and 2021 was challenging due to the COVID 19 pandemic. By beginning of March 2020, severe restrictions on direct interactions between people were imposed. This restricted surveillance possibilities on board vessels for Maritime Surveillance and Control agency such as the Icelandic Coast Guard (ICG).

To meet the situation the ICG patrol vessels increased their visibility, using their boats to monitor the fisheries close to the fishing vessels. There was also increased support and cooperation with Directorate of Fisheries by operating DF drones for surveillance from ICG patrol vessels.

In spite of the Coast Guard efforts the pandemic has had its impact. Fewer inspections and boardings of vessels resulted in less measuring of fish, which was reflected in fewer Short Time Closures in 2020 and 2021 (see Table 7) and none based on Fisheries inspections by ICG. The overall number of inspections since 1988 is shown below.

Form 9h Issue 2 June 2021 Page 69 of 103



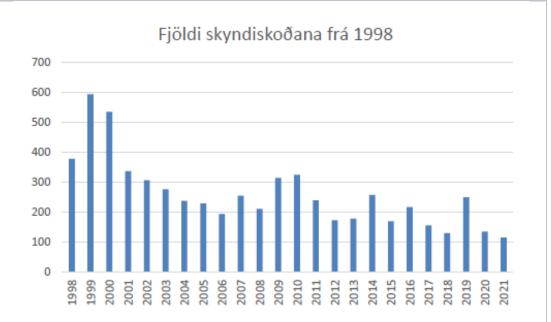


Figure 42. Overall number of ICG inspection from 1988 to 2021. Source: provided by the ICG during the remote audit, November 2021.

Also, we show here below a figure for the amount of air surveillance performed in 2021.

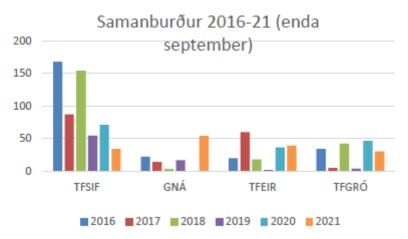


Figure 43. Air surveillance by four different Icelandic assets from 2016 to 2021. Samtals is the total. Source: provided by the ICG during the remote audit, November 2021.

Also, seven foreign flag vessels were inspected the ICG in 2021, three Faroese vessels of which one was a longliner and two capelin fishing vessels, and four Norwegian capelin fishing vessels, all within Icelandic EEZ.

In terms of overall infringements, 8 reports of apparent infringements were reported in 2021, noting however that not all reports are due to fishing infringements and one report can include more than one type of Apparent Infringement. The types of apparent

Form 9h Issue 2 June 2021 Page 70 of 103



infringement in 2021, included: Lögskráningar/Crew registry, Veiðar /Fisheries, Veiðileyfi /Fishing permit, Ferilvöktun /Vessel monitoring, Farbegafjöldi /Passengers, Haffæri /Sea worthiness and a new addition Fyrirmælum ekki fylgt /Instructions not obeyed. These are shown below (until the end of September 2021) compared to historical data up to 2016.

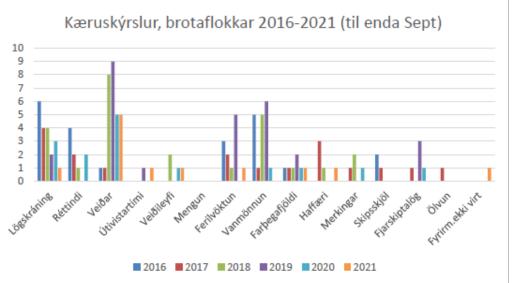


Figure 44. Overview of ICG infringement reports in 2016-2021. Source: provided by the ICG during the remote audit, November 2021.

From these eight reports, 12 apparent infringements were reported in 2021. For 2021, infringements on Veiðar /Fishing are the 5 most common, and adding Veiðileyfi /Fishing permit brings the total number of infringements specifically regarding fisheries to 6. No apparent infringement were reported in 2021 in the following categories;

Réttindi /License, Mengun /Pollution, Vanmönnun /Manning , Merkingar /Markings, Skipsskjöl /Ships documents, Fjarskiptalög /Communications or Ölvun /intoxication. Of the 8 vessels that were reported for apparent infringements in 2021, up to end of September, 6 vessels are less than 24 meters in length; 2 are more than 24 meters in length, one of which is a passenger vessel.

References:

Please refer to the footnotes and references in the text above, the summary/background section and the Reference section at the end of this document.

Statement of continuing consistency to the IRF Fishery Standard

The fishery continues to remain consistent with the standard.

Clause 2.2 Concordance between actual Catch and allowable Catch 6.6.7

2.2 Concordance between actual Catch and allowable Catch

Summary of relevant Context changes:

Catches and landings in Iceland are monitored and recorded in a number of complementary ways. Logbooks, either electronic (e-logs) or standard paper based, depending on the vessel, record landings at sea and these are verified and standardised through physical weighing at accredited weigh stations in landings ports throughout Iceland. Logbooks are

Form 9h Issue 2 June 2021 Page 71 of 103



2.2 Concordance between actual Catch and allowable Catch

compulsory as required by Regulation No.746/2016¹¹⁰. These must be electronic (e-logs). Small vessels used to use paper logbooks until late 2020 when regulation 298/2020¹¹¹ implemented the use of an electronic app. The App also called Afladagbókina or catch diary¹¹² ¹¹³ automatically records the location of the boat during fishing and the captains then records the catch, its condition and bycatch. Catch data must be entered on the e-log using a Fisheries Directorate-approved programme and all changes to entries must be visible and traceable. It is prohibited to start a fishing trip without a logbook on board. Vessel masters are required to record the following information in their logbooks:

- Ship name, ship registration number and call sign.
- Fishing gear, type and size.
- Location determination (latitude and longitude) and time when fishing gear is placed in the sea.
- Catch by quantity and species.
- Harvesting.
- Landing.
- Seabirds bycatch by species and species.
- Marine mammals' bycatch by number and species.

Landings must be weighed within 2 hours of landing by an official weigher using calibrated scales. Following allowances for ice the official weight is forwarded to the Directorate where it is compared with the relevant e-logbook entry before an appropriate deduction is made to that vessels remaining quota. The officially weighed catches are the official catch of record with e-log information being used as a secondary source to ensure accuracy. If a vessel does not have sufficient quota to cover it has a number of options available to it such as renting in additional quota or transferring quota between species; however, the landings must be fully covered within 3 working days as required by law (Act No. 57/1996). In Iceland, the time restrictions attached to landing, recording and rationalising catch and quota mean that while the system is not real time it is very close (circa. 24 hours)⁵⁶.

2021 updates

The Minister of Fisheries and Agriculture decides on the TAC of the ling stock for each fishing year (Sept –Aug) in accordance to law (Fisheries Management Act 116), based on HCR and the advice mentioned below. Before catch is allocated, proportions of the TAC of some species is removed for various reasons such as for the coastal fisheries which any small boat in possession of a licence may access, for research purposes or for chartered angling vessels. In the past 5 seasons ling catches have generally been within advice and TAC save for the 2018/2019 season. Apparent overages in previous years were due catches by other nations,

Form 9h Issue 2 June 2021 Page 72 of 103

¹¹⁰ https://www.stjornartidindi.is/Advert.aspx?RecordID=42a16a67-60a7-4ae7-ad7c-0f53fc254654

¹¹¹ https://www.reglugerd.is/reglugerdir/eftir-raduneytum/atvinnuvega--og-nyskopunarraduneyti/nr/21887

 $^{{\}color{blue} {\tt 112} \, \underline{\tt http://www.fiskistofa.is/umfiskistofu/frettir/afladagbokin-smaforrit-fyrir-rafraena-skraningu-aflamental aflamental af$

¹¹³ https://www.mbl.is/200milur/frettir/2020/08/31/oll aflaskraning rafraen fra og med morgundeginum/



2.2 | Concordance between actual Catch and allowable Catch

landings of juveniles through the VS catch system (up to 5% of TAC), to various arrangements to allow flexibility and reduce the incentive for discards across the spectrum of species managed in Iceland created to allow the functioning of the global discard ban.

Table 14. TACs and actual catches, according to MFRI (source: MFRI, 2021 advice¹¹⁴).

Fiskveiðiár Fishing year	Tillaga Recommended TAC	Aflamark National TAC	Afli Íslendinga Catches Iceland	Afli annarra þjóða Catches other	Afli alls Total catch
2010/2011	7500	7500	9327	768	10 095
2011/2012	8800	9000	10074	1059	11 133
2012/2013	12 000	12 000	11196	1249	12 445
2013/2014	14000	14 000	11717	1683	13 400
2014/2015	14300	14300	11112	1311	12 423
2015/2016	16200	16200	9773	1456	11229
2016/2017	9343	9343	7291	1135	8426
2017/2018	8598 ¹)	8598	6948	1625	8573
2018/2019	6255 ¹⁾	6255	6927	1101	8028
2019/2020	6599 ¹⁾	6599	6599	462	7061
2020/2021	5700 ¹⁾	5700			
2021/2022	4735 ¹⁾				

^{1) 18%} aflaregla - 18% harvest control rule

References:

Please refer to the footnotes and references in the text above, the summary/background section and the Reference section at the end of this document.

Statement of continuing consistency to the IRF Fishery

The fishery continues to remain consistent with the standard.

Standard

6.6.8 **Clause 2.3 Monitoring and Control**

2.3 Monitoring and Control including:

- Vessel registration and catch quotas 2.3.1
- 2.3.2 Fishing vessel monitoring and control systems
- 2.3.3 Catches are subtracted from relevant quotas
- 2.3.4 Rules are enforced
- 2.3.5 Analysis is carried out

changes:

Summary of relevant | Commercial vessels participating in the fishery require a permit issued by the Fisheries Directorate. This is a requirement of the Fisheries Management Act No.116/2006. These permits represent the initial legal requirement without which a vessel may not obtain the quota necessary to fish for Icelandic quota stocks. Quotas conform to the overall decision on TAC, through the individual vessel quota share and other allocations. The headline TAC for a species is determined first and all subsequent allocations are in effect subdivisions of that figure. As a result, the allocated catch quotas for a species (when quotas are initially allocated) are assigned in such a way that the combined quotas for that species conform to the currently effective decision on TAC.

> Catches by vessel are monitored and recorded in near real-time in a central database maintained by the Fisheries Directorate¹¹⁵. The official weight of the catch is subtracted

Form 9h Issue 2 June 2021 Page 73 of 103

¹¹⁴ https://www.hafogvatn.is/static/extras/images/17-ling1259442.pdf

¹¹⁵ http://www.fiskistofa.is/veidar/aflaheimildir/aflahlutdeildalisti/



2.3 Monitoring and Control including:

- 2.3.1 Vessel registration and catch quotas
- 2.3.2 Fishing vessel monitoring and control systems
- 2.3.3 Catches are subtracted from relevant quotas
- 2.3.4 Rules are enforced
- 2.3.5 Analysis is carried out

from that vessels individual quota share for a particular species. The catch quota of each vessel or vessel group for each fish species and fishing year is available on the Fisheries Directorate website. For each vessel the information available for each species is:

- 1. Allocated guota (initial allocation of guota from the overall TAC based on no. of shares)
- **2.** Compensations (quota gained/lost through compensations)
- **3.** Quota transferred from the previous year (this may be a negative balance)
- **4.** Quota transferred between vessels (a negative balance indicates an outward transfer of quota (i.e. quota transferred to other vessels) while a positive balance indicates an inward transfer of quota (i.e. quota gained from other vessels)
- **5.** Allowed catch (the sum of 1 to 4 above)
- **6.** Catch (vessels landings in the season to date of that species)
- 7. Balance (Allowed catch Catch)
- 8. Overfished

Specific data on each Icelandic quota species, its allocation to ITQ holders, transfer information, balances and catches date is available http://www.fiskistofa.is/english/quotas-and-catches/quota-status-and-catches-of-speciesby-vessel/aflastodulisti.jsp?lang=en. Registered catches are based on information from ports of landing and information on catches exported unprocessed. The catch statistics are published, subject to change, once they have been compared to submitted logbooks and reports from buyers, and are available on the Fisheries Directorate website. Accordingly, information on the size and composition of the fleet of fishing vessels is available and documented, and the catch quota of each vessel or vessel group, along with the fishing year is recorded in the official central database (GAFL) in a transparent manner and is publicly accessible.

The Icelandic Coast Guard, working closely with the Fisheries Directorate, administers an integrated monitoring, control and surveillance system which covers the activities of Icelandic and foreign fishing vessels, using VMS for all Icelandic vessels and for all foreign vessels. Fishing gear is subject to inspection, as well as the composition of the catch and its handling onboard the fishing vessels. At-sea inspections are undertaken during boardings by the Coast Guard and on fishing trips accompanied by the inspectors of the Fisheries Directorate. The Coast Guard undertakes unannounced inspections at sea and check logbooks during these boardings. Fisheries Directorate inspectors also make unannounced checks of logbooks during port inspections. The Coast Guard uses several different but complementary electronic vessel monitoring systems including satellite-based systems comprising VMS and use of satellite imagery, the monitoring of coastal activity through a dedicated land-based very high frequency (VHF) system and the use of the Automatic Identification System (AIS), and more recently drones.

Form 9h Issue 2 June 2021 Page 74 of 103



2.3 Monitoring and Control including:

- 2.3.1 Vessel registration and catch quotas
- 2.3.2 Fishing vessel monitoring and control systems
- 2.3.3 Catches are subtracted from relevant quotas
- 2.3.4 Rules are enforced
- 2.3.5 Analysis is carried out

Deviations and flexibility measures

Data related to landings are processed in the Directorate's database and catches are subtracted from vessels' quotas. The system is designed such that reports are received in near real-time so that the Directorate can act quickly if vessels are approaching the end of their quotas. In addition, vessels are aware or can easily check online their current quota status for a particular species. Deviations where they occur can sometimes be rectified using the flexibility within the system (e.g. by using inter-annual, inter-vessel or inter-species transfers to cover catches of a species for which the vessel did not already have quota, or by purchase of additional quota if possible). Excess catches which are not corrected using these flexibility measures can result in a revocation of fishing licenses and fines¹¹⁶.

In addition to the landing, weighing and registration system for catches, export documentation provides an independent comparative check on catch quantities. Analysis of catches includes the comparison of reported catches with the amount of sold or exported products to verify independently that reported landings aligned accurately with those reported. If comparison reveals discrepancies in reported and actual landings received from quayside weighing by registered weighers corrective action is taken as appropriate and Fiskistofa can send inspectors to verify for issues.

Updates for 2021

During the November remote site visit Fiskistofa reported that a new data department has been created to allow for further data analysis relating to catch recording and day to day implementation of management measures, ultimately to improve the ability to detect discrepancies and enforce regulations.

Aside from the above, the monitoring and control systems remain largely unchanged since the previous surveillance. The only other update for 2021 relates to the progress to address the minor non-conformance raised against Clause 2.3.2.4.

Non-conformance #1 (Clause 2.3.2.4: Minor Non-conformance). Although required by legislation, there is some evidence of non-reporting/under-reporting of seabirds and marine mammals bycatch such that the Assessment Team cannot be fully confident that catch amounts by species and fishing area (of marine mammals and seabirds) are estimated and continually recorded in fishing logbooks.

Form 9h Issue 2 June 2021 Page 75 of 103

¹¹⁶ http://www.fiskistofa.is/fiskveidistjorn/stjornfiskveida/#Vidurlog



2.3 Monitoring and Control including:

- 2.3.1 Vessel registration and catch quotas
- 2.3.2 Fishing vessel monitoring and control systems
- 2.3.3 Catches are subtracted from relevant quotas
- 2.3.4 Rules are enforced
- 2.3.5 Analysis is carried out

One important development in terms of corrective action is the development and use of an app to facilitate catch and bycatch recording in smaller vessels. Fiskistofa, the MFRI and the Client group representative confirmed that starting in September 2020, smaller Icelandic vessels are required to log their catches in a phone/tablet app (essentially an e-logbook) which contains information on catch and bycatch, including that of marine mammals and seabirds. This follows regulation 298/2020¹¹⁷. The App also called Afladagbókina or catch diary¹¹⁸ 119 automatically records the location of the boat during fishing and the captains then records the catch, its condition and by-catch, in a very simple way. The app replaces paper logbooks in the small boat sector, with an electronic catch recording system.

As of November 2021, the system continues to be used in the small vessel sector and catch and bycatch data is being collected by Fiskistofa and the MFRI for management purposes. MFRI staff reported that data from the App is in the process of being made available to the MFRI through MFRI/Firskistofa IT staff collaboration. Fiskistofa has also reported as part of this 2nd surveillance audit that since the beginning of the App's implementation it has been mandatory to register all catch and bycatch according to regulation 298/2020 and the data is being received by the authorities. Their inspectors have been busy training fishermen and captains at the quaysides during landing, and their helpline was quite busy in the beginning of the coastal fleet season. Also, one physical meeting was held in Akranes with coastal fishermen. A tutorial video on the use of the App was also published on the Fiskistofa website https://www.fiskistofa.is/ymsaruppl/tilkynningar/afladagbokarapp-myndband and on the Fiskistofa facebook site¹²⁰.

Furthermore, a traceability component to the App has been implemented in April 2021 which is been used to further help with the detection of discrepancies in catch records and to allow better traceability across the supply chain. This traceability component is currently subject to further development.

Status: Open, Corrective Actions in place to be reviewed annually in subsequent audits. Corrective actions are deemed to be on track.

A corrective action plan against this non-conformance has been provided under the <u>Non Conformances and Corrective Action Section</u> of this report. Please refer to it for further detail on the non-conformance, the corrective action plan and the corrective evidence supplied during this audit.

Form 9h Issue 2 June 2021 Page 76 of 103

¹¹⁷ https://www.reglugerd.is/reglugerdir/eftir-raduneytum/atvinnuvega--og-nyskopunarraduneyti/nr/21887

¹¹⁸ http://www.fiskistofa.is/umfiskistofu/frettir/afladagbokin-smaforrit-fyrir-rafraena-skraningu-afla

¹¹⁹ https://www.mbl.is/200milur/frettir/2020/08/31/oll aflaskraning rafraen fra og med morgundeginum/

¹²⁰ https://www.facebook.com/Fiskistofa-1151844504903713/videos/304666984614930/



2.3	Monito	ring and (Control including:				
	2.3.1	Vessel r	registration and catch quotas				
	2.3.2	Fishing	vessel monitoring and control systems				
	2.3.3	Catches	s are subtracted from relevant quotas				
	2.3.4	Rules ar	re enforced				
	2.3.5	Analysis	s is carried out				
Ref	References: Please refer to the footnotes and references in the text above, the summary/background						
	section and the Reference section at the end of this document.						
Stat	Statement of continuing						
con	sistency	to the If	RF Fishery The fishery continues to remain consistent with the standard.				
	Standard The history continues to remain consistent with the standard.						

Form 9h Issue 2 June 2021 Page 77 of 103



Section 3. Ecosystem considerations

6.6.9 Clause 3.1 Guiding Principle

3.1 Guiding Principle

Summary of relevant changes:

Associated species catch and bycatch to the fishery

The Icelandic groundfish fishery is multispecies in nature with vessels simultaneously targeting numerous species. With regards to catches, most commercially fished species in Iceland are now part of the ITQ system. Discarding is prohibited and comparison between observer measured catch compositions and self-reporting by fishers ensures that a high level of compliance with the ban on discarding is maintained. A status update on each of these species identified during the ling full assessment¹²¹ is provided in **Table 11**.

Endangered, Threatened and Protected (ETP) and vulnerable species interactions

Context to the ling fishery. Some of the updates below are only partially relevant to the ling fishery because although (cod) gillnets are responsible for the majority of issues relating to seabird and marine mammal bycatch, ling catches from gillnet gear in the past 5 years have generally been limited, at around 6% of total gillnet catches. However, bycatch updates from longline (main gear) and trawl gear (second most important gear for ling) are certainly more relevant to the ling fishery.

The MFRI has not provided any further bycatch data for marine mammals and seabirds. The latest data from 2016 to 2019 was provided at the previous surveillance.

Relevant updates for species for which data is available is provided below. All the species below were identified and analyzed as vulnerable or ETP species in the full assessment that resulted in the current certificate for this fishery (see relevant audit report at https://www.responsiblefisheries.is/certification/certified-fisheries).

Harbour Porpoises (Phocoena phocoena)

Harbour porpoises are classified as Least Concern in the IUCN Red List¹²² (population trend unknown, last assessed in 2020). They are also classified as Least Concern in the Icelandic National Redlist (based on a 2016 assessment)¹²³. Annual estimates of harbour porpoise by-catch have decreased in recent years as gillnet effort has decreased, from a high of 7,300 animals in 2003 to about 1600 animals in 2009–2013¹²⁴ and down to about 750 animals in 2014-2015.

The latest Report of the NAMMCO Scientific Committee Working Group on Harbour Porpoise (19-22 March 2019)¹²⁵ reported the following about the Icelandic harbour porpoise population.

Form 9h Issue 2 June 2021 Page 78 of 103

¹²¹ https://www.responsiblefisheries.is/media/1/form-11.2-iceling-initial-assessment-final-report-and-determination-1.pdf

¹²² https://www.iucnredlist.org/species/17027/50369903

¹²³ https://www.ni.is/node/27406

¹²⁴ Pálsson ÓK, Gunnlaugsson Th, and Ólafsdóttir D. 2015. By-catch of seabirds and marine mammals in Icelandic Fisheries. Marine Research no 178. https://www.hafogvatn.is/static/research/files/fjolrit-178pdf

¹²⁵ https://nammco.no/wp-content/uploads/2019/02/final-report hpwg-2019.pdf



After reviewing the assessment and noting the recent decline in by-catch, the WG agreed that there was no specific cause for concern for harbour porpoises in Iceland. However, they also concluded that the lack of time and expertise meant they were not in a position to provide management advice on sustainable removals.

An aerial survey in Iceland is planned for harbour porpoise in 2023.

Harbour seals

The MFRI 2021 advice for harbour seals¹²⁶ indicates that the 2020 harbour seal census resulted in a population estimated of 10,319 animals (95% confidence intervals: 6,733-13,906). The current population estimate is 69% lower than the first abundance estimate from 1980 and the estimate is 14% under the management objective of 12 thous. Animals (Hafrannsóknastofnun 2021). In 2019, new regulation regarding seal hunting in Iceland was enacted (Atvinnuvega- og nýsköpunarráðuneytið 2019). All seal hunting is banned, but it is possible to obtain an exemption for traditional hunt. It is also forbidden to sell Icelandic seal products. Bycatch in gillnets is probably the highest mortality risk for harbour seals in Iceland currently. Limited data are available on seal bycatch, but data collected by on-board observers of the Directorate of Fisheries, and in the MFRI gillnet survey, indicate that on average, 1389 (coefficient of variation, CV=35) harbour seals have been bycaught annually in the lumpfish fishery between 2014 and 2018. Bycatch in cod gillnet fishery and bottom trawls is less common and more uncertainty associated with the bycatch estimates in those fisheries. Between 2014 and 2018, it has been estimated that annually, 15 harbour seals were bycaught in cod gillnet fisheries (CV=102) and 17 harbour seals in bottom trawls (CV=100) (Hafrannsóknastofnun, 2019). Negative effects from the cod gillnet fisheries (and associated fisheries that land fish in those nets) are considered to be very limited.

Other marine mammals

The MFRI confirmed that no interaction with Blue whales and Northern right whales recorded in recent years.

There are no further updates from NAMMCO or the MFRI in relation to other marine mammal species (i.e. seals), aside from what we reported in the previous surveillance report.

Pingers testing

The MFRI has been conducting pinger/acoustic device testing in gillnet fisheries for several years now, with mixed results. The last device tested in 2019-2020 showed promise, and publication on the results and possible larger scale trials were planned for 2021 (MFRI, personal communication, November 4^{th} , 2021).

Sharks

Form 9h Issue 2 June 2021 Page 79 of 103

¹²⁶ https://www.hafogvatn.is/static/extras/images/radgjof-landselur20201286028.pdf

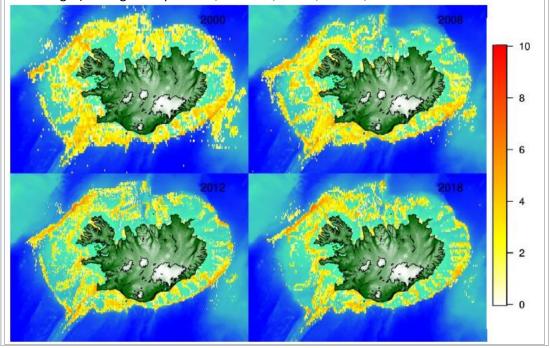


Generally speaking, landed catches of sharks remain quite small. Some catch of leaf scale gulper sharks has been recorded, last in 2016. Grey skate (*Dipturus flossada / batis*) landed catch in 2019 was 194 t, and 160 t in 2020. Survey abundance is variable but has been on average relatively stable in recent years. Landed catch of dogfish (*Squalus acanthias*) was 1 t in 2019 and 3 t in 2020. Survey trends are very sporadic. Landed catch of Greenland shark (*Somniosus microcephalus*) was 6 t in 2019 and 2 t in 2020. Survey trends are also very sporadic. Landed catch of porbeagle in 2019 was 2.6 t and 3.6 t in 2020. Porbeagles (*Lamna nasus*) are rarely caught in surveys, but two were caught in the autumn survey in 2021 and one in the gillnet survey in 2019.

Trawl effort spatial extent

The ICES 2020 Icelandic ecosystem overview report¹²⁷ indicates that within the ecoregion, abrasion caused by bottom trawls has been shown to impact fragile three-dimensional biogenic habitats in particular (e.g. sponge aggregations, coral gardens, and coral reefs), with impacts happening mainly in deeper waters (> 200 m). Effects of bottom trawling on soft substrates in shallow waters have been shown to be minor. Other impacts involve overturning boulders, scouring the seabed, and direct removal of and/or damage to epifaunal organisms.

Using vessel monitoring system (VMS) and logbook data ICES estimates that mobile bottom trawls used by commercial fisheries in the 12 m+ vessel category have been deployed over approximately 132,485 km² of the ecoregion in 2018, corresponding to ca. 17.5 % of the ecoregion's spatial extent. A map of spatial distribution of bottom trawl effort is shown below. The Icelandic bottom trawl fleet consists of about 50 vessels (30–80 m length) fishing mainly for cod, haddock, saithe, redfish, and Greenland halibut.



¹²⁷ https://www.ices.dk/sites/pub/Publication%20Reports/Advice/2020/2020/EcosystemOverview IcelandicWaters 2020.pdf

Form 9h Issue 2 June 2021 Page 80 of 103



Figure 45. Spatial distribution of bottom-trawl effort (1000 kW hr) based on logbooks from trawl fishery targeting demersal fish, shrimp, and Norway lobster in 2000, 2008, 2012, and 2018.

Habitat mapping, NovasArc project

Records of sensitive benthic species were used in the project NovasArc – a Nordic project on vulnerable marine ecosystems and anthropogenic activities in arctic and sub - arctic waters (https://novasarc.hafogvatn.is). In the NovasArc project, distribution forecast maps were prepared for sensitive species off the Faroe Islands, eastern Greenland, Iceland and Norway. The forecast maps indicate areas that could be suitable for these species based on available information on known distribution and environmental factors related to them (Buhl - Mortensen et al. 2019)¹²⁸. These maps were also compared to the footprint of bottom fishing and the collision between them discussed. The project was a collaborative project of the Marine Research Institute with Havstovan in the Faroe Islands and the Institute of Marine Research in Bergen, supported by the Nordic Council of Ministers NORDEN.

The 2019 NovasArc report highlighted through a risk assessment method that within the Icelandic EEZ, overlap between the fishing effort and the optimal predicted habitat was high for several VMEs, including sublittoral sea pen communities (54.8% of their optimal habitat), hard bottom sponge aggregations (51.2%), stylasterid corals (50.5%), cold-water coral reefs (50.4%), soft bottom sponge aggregations (41.6%), and hard bottom gorgonians (42.3%). However, the authors also note that historical trawl disturbance may have decreased the amount of suitable habitat for these benthic groups.

Also, a paper was published by Burgos et. al (2020)¹²⁹ based on the findings of the Novasarc work. The group that produced this publication has received an additional funding to develop this work further including managemental aspects in 2021. The MFRI highlighted during the November 2021 site visits that Novasarc II is now ongoing and will concentrate on updating predictive models and discuss the output for managemental purposes.

Benthos recorded in the MFRI survey

Recording of benthic animals as a bycatch in the autumn MFRI trawl took place for the fifth time in 2020 (Jakobsdóttir et al. 2020¹³⁰) (Figure 37). Benthic animals were collected at 105 stations. Benthic animals are classified into species as far as possible, counted and weighed. Amount of benthic animals in tows ranged from 0.028 kg to 97.5 kg and the number of individuals counted in tow ranged from 1 to 1,213 (Fig. 21). The largest number of individuals were fungi. Maximum number of identified species or groups in tow there were 71 species at a station west of Kolbeinseyjarhrygg and the fewest species, a total of 3, occurred two stations in the continental shelf south of the country. At one point west of Reykjanes was the total weight of benthic animals in a tow was 97.5 kg and a total of 50 species, most of which contained 80 kg of coral. Sponges weighed the most at other stations. Six benthic species were identified at the Faroe Islands ridge that have not occurred in previous surveys. A total of over 700 species have been identified from the five autumn surveys since benthos bycatch has been recorded.

Form 9h Issue 2 June 2021 Page 81 of 103



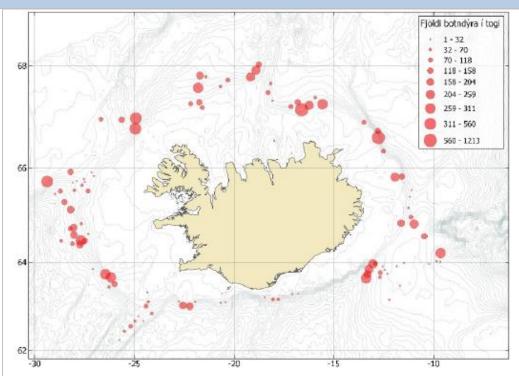


Figure 46. Benthos recorded in the autumn Icelandic autumn groundfish survey in 2020. Number (kg) per tow.

Policy for vulnerable marine ecosystems

The Ministry of Industry and Innovation has begun work on formulating a protection policy for vulnerable bottom ecosystems (or vulnerable marine ecosystems) within the Icelandic economic zone to shape procedures for the protection of fragile benthic ecosystems based on international standards criteria that Iceland is signatory to. This includes defined demersal fishing areas and protected areas. Therefore, the Ministry requested that the Marine Research Institute compile information in addition to evaluating five aspects of fragile benthic ecosystems, reported on by Ólafsdóttir et al. 2021¹³¹. These five aspects are:

Form 9h Issue 2 June 2021 Page 82 of 103

¹²⁸ http://norden.diva-portal.org/smash/get/diva2:1304079/FULLTEXT02.pdf

¹²⁹ https://www.frontiersin.org/articles/10.3389/fmars.2020.00131/full

¹³⁰ Klara Björg Jakobsdóttir, Höskuldur Björnsson, Jón Sólmundsson, Kristján Kristinsson, Steinunn Hilma Ólafsdóttir og Valur Bogason. 2020. Protected areas within Iceland's territorial waters and fragile ecosystems. Summary for the Ministry of Industry and Innovation of the available data from areas in the sea around Iceland that have been closed for over 10 years and fishing with demersal gear has been restricted or banned. HV 2021-49 https://www.hafogvatn.is/static/research/files/hv2020-54.pdf

¹³¹ Steinunn Hilma Ólafsdóttir, Stefán Á. Ragnarsson, Julian M. Burgos, Einar Hjörleifsson, Klara Jakobsdóttir og Guðmundur Þórðarson. 2021. Protection of fragile benthic ecosystems. Summary of information and evaluation of five factors is concern sensitive bottom ecosystems for the Ministry of Industry and Innovation. HV 2021-50 https://www.hafogvatn.is/static/research/files/hv2021-50.pdf



- 1. An assessment of which species in Icelandic waters are considered fragile ecosystems in Iceland. At the same time, an overview of the state of knowledge is compiled the distribution and density of the species. The summary will take into account FAO guidelines as well as the work of ICES, NAFO and NEAFC.
- 2. Define for each species or groups that can be considered as characteristic species ecosystems, when their density is considered so high that an area is considered to be a fragile ecosystem.
- 3. Perform an analysis of any of the areas that have been closed for a long time to evaluate if it meets the criteria for being considered a vulnerable bottom ecosystem.
- 4. Propose a definition of what can be considered a significant negative effect from bottom fishing gear on fragile bottom ecosystems.
- 5. Define demersal fishing areas where fishing has taken place for the past 20 years (or other years if this describes fishing in recent decades better), with bottom fishing gear (bottom trawls, seines, nets, lines, dredges).

One of the outputs of the report is shown below. The map below shows details of closed areas (in grey), and in yellow or red the distribution of areas where bottom trawling has taken place for 4 years or less and 5 years or more between 2009-2019. Light yellow surfaces show shrimp and lobster trawl fishing grounds.

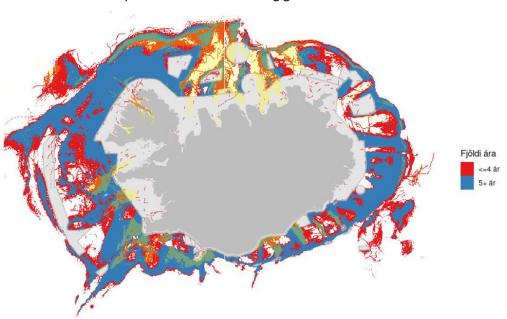


Figure 47. Long term closures and selected fishing distribution around Iceland between 2009-2019.

The MRFI has proposed new closures to protect vulnerable ecosystems to the Ministry of Fisheries.

Foodweb considerations

Form 9h Issue 2 June 2021 Page 83 of 103



Ling feed on smaller fish such as herring, flatfishes, and other codfishes, as well as benthic invertebrates. Ling are in turn predated upon by marine mammals; however, they do not represent a key prey species in Icelandic food webs.

For the current fishery there are no further updates in terms of foodweb considerations aside from the data from Sturludottir et. al. 2018 132 which described the results of an ecological end-to-end model built using the Atlantic framework for the Icelandic marine ecosystem, and in which Icelandic common ling (likely grouped within the classes FOC=Other codfish, FDC=Demersal commercial or FDF=other demersal fish) was found to be reasonably well connected to other key fish species as both prey and predator, and as such did not appear to be a key prey species in the Icelandic marine ecosystem, like capelin for example.

References:

Please refer to the footnotes and references in the text above, the summary/background section and the Reference section at the end of this document.

Statement of continuing consistency to the IRF Fishery Standard

The fishery continues to remain consistent with the standard.

6.6.10 **Clause 3.2 Specific Criteria**

3.2 Specific Criteria including:

- 3.2.1 Information gathering and advice
- 3.2.2 By-catch and discards
- 3.2.3 **Habitat Considerations**
- 3.2.4 **Foodweb Considerations**
- 3.2.5 **Precautionary Considerations**

changes:

Summary of relevant Information is available on the legal specification of fishing gear in the Icelandic groundfish fishery. The primary aim of fishing gear regulations is size selectivity with a secondary aim being species selectivity. Gears are regulated in several ways to regulate both size and species selectivity. The MFRI provide advice for 40 fish stocks in Iceland as well as advice for harvest of marine mammal species (e.g. fin whale and common minke whale). Their most recent advice (i.e. 2021), which include results of routine monitoring and assessment efforts is available online at https://www.hafogvatn.is/en/harvesting-advice. The Directorate of Fisheries monitors catches of a larger suite of species (many of them non-target species) including starry ray/thorny skate, common skate, dogfish, Greenland shark, Porbeagle shark, Atlantic halibut, orange roughy, shagreen ray, etc... Catch records for over 50 species can be retrieved on their website. 133

> There have been no changes in the gear used in Icelandic waters. Fiskistofa and the Client group confirmed that longliners use night settings and lasers of sounds cannons to keep birds off the longlines, while trawlers use semi-pelagic trawl doors and rock hoppers to

Form 9h Issue 2 June 2021 Page 84 of 103

¹³² https://www.sciencedirect.com/science/article/pii/S0165783618301620

¹³³ http://www.fiskistofa.is/veidar/aflastada/aflastodulisti/



3.2 Specific Criteria including:

- 3.2.1 Information gathering and advice
- 3.2.2 By-catch and discards
- 3.2.3 Habitat Considerations
- 3.2.4 Foodweb Considerations
- 3.2.5 Precautionary Considerations

decrease drag on the seabed to save fuel and decrease gear habitat contact. Gillnetters are mainly restricted through area closures.

The status of bycatch and associated species has been detailed in the previous clause. Vulnerable species effects are considered generally limited and not significantly affecting any of the species listed by OSPAR, or the marine mammals and seabirds regularly caught in the gillnet fisheries (mostly in lumpfish).

According to section 2 of Act no. 57/1996, concerning the treatment of commercial marine stocks, discard of catches (although with minor exceptions) is prohibited, hence the very vast majority if not all catches are landed. Actual discards are illegal and considered relatively small in Icelandic waters. Discarding violations are subject to penalty ranging from ISK 400K to 8M. One feature of this ban is that it has some inbuilt flexibility, as any 5% of demersal catches from a fishing trip (called VS catch), irrespective of fish species or size, may be excluded from quota restriction (which means that VS catches are additional to the TAC). On sale of VS catches in public fish markets 20% of the revenue generated is paid to the vessel with the remaining 80% going to a designated research and development fund (the VS fund, under the auspices of the Ministry). A maximum of 20% return on VS catches means that there are limited incentives for fishermen to land such catches.

Habitat considerations are listed in the yearly ICES ecosystem report for the Icelandic waters, the last of which was published in December 2020¹³⁴. Key findings summarised in the report highlight that using vessel monitoring system (VMS) and logbook data ICES estimates that mobile bottom trawls used by commercial fisheries in the 12 m+ vessel category have been deployed over approximately 132,485 km² of the Icelandic ecoregion in 2018, corresponding to ca. 17.5 % of the ecoregion's spatial extent. Extensive spatial closures are also shown in the region.

Foodweb considerations can be gleaned from the data from Sturludottir *et. al.* 2018 ¹³⁵ which described the results of an ecological end-to-end model built using the Atlantic framework for the Icelandic marine ecosystem, and in which Icelandic common ling (likely grouped within the classes FOC=Other codfish, FDC=Demersal commercial or FDF=other demersal fish) was found to be reasonably well connected to other key fish species as both prey and predator, and as such did not appear to be a key prey species in the Icelandic marine ecosystem, like capelin for example.

Precautionary considerations are integrated in the management of associated and non-target species.

Form 9h Issue 2 June 2021 Page 85 of 103

¹³⁴ https://www.ices.dk/sites/pub/Publication%20Reports/Advice/2020/2020/EcosystemOverview IcelandicWaters 2020.pdf

https://www.sciencedirect.com/science/article/pii/S0165783618301620



3.2	Specific	Specific Criteria including:					
	3.2.1	Informa	tion gathering and	d advice			
	3.2.2	By-catch	n and discards				
	3.2.3	Habitat	Considerations				
	3.2.4	Foodwe	b Considerations				
	3.2.5	Precaut	ionary Considerat	ions			
Ref	References: Please refer to		Please refer to	the footnotes and references in the text above, the summary/background			
	section and the F			Reference section at the end of this document.			
Stat	Statement of continuing		uing				
con	consistency to the IRF Fishery		RF Fishery	The fishery continues to remain consistent with the standard.			
	ndard			·			

Form 9h Issue 2 June 2021 Page 86 of 103



7 Update on compliance and progress with non-conformances and agreed action plans

This section details compliance and progress with non-conformances and agreed action plans including:

- a) A review of the performance of the Client specific to agreed corrective action plans to address non-conformances raised in the most recent assessment or re-assessment or at subsequent surveillance audits including a summary of progress toward resolution.
- b) A list of pre-existing non-conformances that remain unresolved, new nonconformances raised during this surveillance, and non-conformances that have been closed during this surveillance.
- c) Details of any new or revised corrective action plans including the Client's signed acceptance of those plans.
- d) An update of proposed future surveillance activities.

During the full assessment audit¹³⁶ of this fishery in 2019 (first certification cycle), all clauses but one was found to be in full conformance. In this respect, one minor non-conformance was identified against clause 2.3.2.4 of the IRFM Standard (V2), relating to the appropriate recording of marine mammal and seabird bycatch data in fishing logbooks. Progress against the NCs for this 2nd Surveillance is shown below. No new non-conformances were identified during the current Surveillance.

Non-conformance	Non-conformance 1 (of 1)							
Clause:	2.3.2.4. Catch amounts by species and fishing area shall be estimated and continually							
	recorded in fishing logbooks on-board the fishing vessels							
Non-	Minor Non-conformance							
conformance								
level:								
Non-	Although required by legislation, there is evidence of extensive non-reporting/under-							
conformance:	reporting of seabirds and marine mammals bycatch such that the Assessment Team cannot							
	be confident that catch amounts by species and fishing area (of marine mammals and							
	seabirds) are estimated and continually recorded in fishing logbooks.							
Rationale:	The recording of marine mammals and seabirds by number and species is required by							
	Icelandic regulation ¹³⁷ . Despite the implementation of new mandatory logbook reporting							
	procedures for seabird and marine mammal bycatch, available evidence suggests that far							
	fewer incidences of seabird and marine mammal bycatch are reported via the electronic							
	logbook system than would be expected given the levels reported by onboard observers.							
	This suggests significant levels of under-reporting and/or non-reporting of seabird and							
	marine mammal bycatch. Examples of available evidence to support this conclusion include							
	the findings of Pallson et al. 2015 ¹³⁸ and the March 2018 MFRI report titled: "Bycatch of							
	Seabirds and Marine Mammals in lumpsucker gillnets 2014-2017".							
	Pallson et al. 2015 highlighted the fact that their bycatch estimates were based on limited							
	data that needed to be increased and improved with a functioning reporting system for the							
	fishery and better follow up.							

¹³⁶ https://www.responsiblefisheries.is/media/1/form-11.2-iceling-initial-assessment-final-report-and-determination-1.pdf

Form 9h Issue 2 June 2021 Page 87 of 103

¹³⁷ https://www.reglugerd.is/reglugerdir/eftir-raduneytum/sjavarutvegsraduneyti/nr/18967

¹³⁸ https://www.hafogvatn.is/static/research/files/fjolrit-178.pdf



	The MFRI 2018 report found that although reported bycatch in E-logbooks by the fleet has increased (suggesting better compliance with reporting requirements) the overall bycatch rates are still much lower than observed in the trips by inspectors. Overall, the marine mammal and seabird bycatch rate during inspector trips was around four times higher than reported by the fleet in 2017 ¹³⁹ .
	Furthermore according to a 2017 presentation to NAMMCO's Working group on bycatch of marine mammals; "logbooks have unfortunately proven unreliable" and "bycatch of birds and marine mammals is 18x higher when observer is present vs logbook records".
	While much of the evidence related to non-compliance with reporting requirements may relate to the lumpsucker fishery, this fishery is still part of the management system under review and in addition there is insufficient evidence to show that compliance in the fisheries under assessment here is better.
Corrective	In accordance with rules of the IRF Programme, the Client is required to submit a Corrective
Action Plan	Action Plan (CAP) within 28 days.
	The Client submitted the following CAP in February 2019

Form 9h Issue 2 June 2021 Page 88 of 103

 $^{{\}color{red}^{139}}\, \underline{\text{https://www.hafogvatn.is/static/files/skjol/techreport-bycatch-of-birds-and-marine-mammals-lumpsucker-en-final-draft.pdf}$





To whom it may concern

Atvinnuvega-og nýsköpunarráðuneytið

Ministry of Industries and Innovation

Skúlagötu 4 101 Reykjavík Iceland tel.:+ (354) 545 9700 postur@anr.is anr.is

Reykjavík February 15, 2019 Reference: ANR18030330/11.02.09

The Icelandic fisheries management system is based on responsible conservation and sustainable use of living marine resources and an integral part of the system is to manage ecosystem effects of fishing, including bycatches of commercial and non-commercial species. All management decisions are taken based on the best available science.

Effective control and enforcement is a pivotal element of a responsible fisheries management system. The Directorate of Fisheries monitors fisheries to ensure that rules are being followed. Real-time status of landings is delivered to a live database through a synchronized weight control system at all landing ports. The Directorate also carries out surveillance and inspections of the fishing operations, landing of catches and processing plants in close collaboration with the Icelandic Coast Guard, the Food and Veterinary Authority as well as accredited municipal harbor officials responsible for proper recording of the weight of the landed catch.

Icelandic law explicitly prohibits discards of commercial species, i.e. bycatches of unwanted species or undersized fish. There are certain flexibility options and incentives for compliance incorporated into the system, to make it function well in practice.

Incidental catch of non-commercial species such as seabirds and marine mammals is monitored by mandatory recordings in electronic logbooks. These measures are meant to maintain the delicate balance between effective harvesting and good environmental health to support sustainable fisheries.

The Marine and Freshwater Institute in Iceland issues reports on incidental bycatches of non-commercial species. One issue that is currently being addressed as a result of the recommendations of these reports is the need for further measures to encourage the reporting of these catches in logbooks to prevent the transition from paper-logbooks to electronic reporting from resulting in lower levels of reporting. According to the reports from the MFRI, bycatch of marine mammals and seabirds are most frequent in gillnet fisheries.

The Minister of Fisheries recently received a response to his request to the Committee for consultation on responsible management of living marine resources regarding addressing

Form 9h Issue 2 June 2021 Page 89 of 103



non-commercial bycatches. On the basis of the conclusions of this committee, work has commenced to improve data recording, data availability and reliability and explore certain management measures to reduce bycatch of these species.

The committee comprises individuals from main stakeholder organizations in the fishing industry as well as the Marine and Freshwater Research Institute and the Ministry of Fisheries.

The Ministry will be working with the MFRI, the Directorate and the fishing industry in the next months with the aim of acquiring accurate and more detailed information on frequency of non-commercial bycatches, by fishing-gear, area and time. This information is essential for the MFRI as basis for recommendation on management actions to address any significant adverse impacts of fisheries on these species in question and the ecosystem health in general. These actions could include time and area closures and fishing gear amendments.

On behalf of the Minister of Fisheries and Agriculture



Further to the corrective action letter provided, the client also clarified that the Committee has recommended the following to the Ministry of Industries and Innovation:

- 1) Improvement of information collection and monitoring activities to gather reliable seabird and marine mammal bycatch information from vessel e-logbooks (and directly addressing the non-conformance) through technology development (e.g. mobile app in development by the Directorate), a species identification training program for fishermen and observers, and a general improvement in the quality of bycatch data (i.e. narrower confidence limits) and depth of information recorded (e.g. catch information on area, time, depth etc.) to help design mitigation measures that will result in appropriate industry acceptance and buy in;
- 2) Measures to reduce bycatch (e.g. potential spatial/temporal closures at sensitive times such as around seal pupping or bird breeding season); and
- 3) US Marine Mammal Protection Act importing requirements collectively dealt with through improvements in the previous two points (i.e. information gathering and management measures).

Form 9h Issue 2 June 2021 Page 90 of 103



	Accordingly, the Ministry is now considering further action with a view to determine what arrangements are realistically achievable and by when, potentially resulting in the following corrective action timelines: Year 1: Ongoing work to further refine the actions identified above in terms of specific deliverables with their accompanying timeline; Year 2: Initiate deliverable x, y, z identified in Year 1; Year 3: Fully implement and report on progress; Year 4: Continued implementation and reporting.									
Assessment	The Assessment Team has accep	ted the	Correc	tive Act	tion Pla	n provi	ded by the Client for			
Team CAP	the fishery under assessment.									
response Progress at year	During the 2021 remote audit, Fis	kistofa	confirm	ed that	startin	g in Sen	tember 2020 smaller			
1 - 1 st	Icelandic vessels (including gilln					-				
Surveillance	bycatch of marine mammals and			-			_			
(early 2021)	(essentially a e-logbook) which co	ntains i	nforma	tion on	catch a	nd byca	itch, including that of			
	marine mammals and seabirds. T		_							
	and trialled between 2018 and 2					_	-			
	the catch, its condition and by sai			_	_		•			
	the catch, its condition and by-cat		-		•					
		in the small boat sector, with an electronic catch recording system. It is expected that this app will make the recording of bycatch easier for the fleet.								
	Additionally, the MFRI has provided the latest (available) reported bycatch from the fishing fleet by gear. They report that (as somewhat expected) logbook records were generally much lower than the estimated bycatch. As an example, the total bycatch of reported harbour porpoises in the gillnet fishery over the 4 years was 171 porpoises while the total observed by inspectors and in the MFRI cod gillnet survey (3.7% of total effort) was 119 porpoises (yearly).									
	Bycatch of marine mammals and	l seahir	ds hv a	ear tyn	e in 20	16-2019	as reported by the			
	fishing fleet. Source MFRI, Januar		~~ ~y 6	,cui typ	C 111 20	10 201.	s as reported by the			
	Cod and Greenland halibut gilln	·								
	Species	2016	2017	2018	2019	Total				
	Harbour porpoise	52	45	48	26	171				

Form 9h Issue 2 June 2021 Page 91 of 103

 $[\]frac{140}{\text{https://www.reglugerd.is/reglugerdir/eftir-raduneytum/atvinnuvega--og-nyskopunarraduneyti/nr/21887}}{\text{http://www.fiskistofa.is/umfiskistofu/frettir/afladagbokin-smaforrit-fyrir-rafraena-skraningu-afla}}$

¹⁴² https://www.mbl.is/200milur/frettir/2020/08/31/oll aflaskraning rafraen fra og med morgundeginum/



White beaked dolphin	1	0	0	1		2	
Harbour seal	11	12	7	8		38	
Grey seal		4	1	1	1		7
Harp seal		2	0	0	0		2
Ringed seal		0	0	0	1		1
Humpback whale		1	0	0	0		1
Northern bottlenose wha	ile	0	0	1	0		1
Risso's dolphin		0	0	7	0		7
Total marine mammals		71	58	64	37		230
Common guillemot		32	40	35	38		145
Northern fulmar		0	2	0	0		2
Brünnich's guillemot		0	0	0	3		3
Black guillemot		0	2	0	26		28
Cormorants		0	1	2	4		7
Total seabirds		32	45	37	71		185
Demersal longline							
Species		2016	2017	2018	20	19	Total
Northern fulmar		61	303	539	19	5	1098
Northern gannet		0	27	3	0		30
Seagull species		25	8	3	0		36
Total seabirds		86	338	545	19	5	1164
Demersal otter trawl							
Species	2016	2017	2018	2019		То	tal
Harbour seal 0		0	3	1		4	
Harbour seal							
Unidentified dolphin	0	0	1	0		1	
	0	0 0	1	0 1		5	

Form 9h Issue 2 June 2021 Page 92 of 103



	Total seabirds	0	0	0	3	3			
	All in all, it is expected that the new App will facilitate more precise data collection from the (small boat) fleet. Further progress will be measured at each subsequent surveillance.								
Assessment Team Determination on 1st	The Assessment Team has determined that the information supplied is sufficient to meet the original CAP deliverable for year 1 and 2. The non-conformance remains open and on track towards appropriate closure.								
Surveillance (early 2021) Corrective Evidence	The 2 nd surveillance active above have been carried	out.							
Year 2 progress (2 nd Surveillance, late 2021)	As of November 2021, the bycatch data is being colle staff reported that data free through MFRI/Firskistofa unclear as of November 2 audit that since the beginnall catch and bycatch accounthorities. Their inspect quaysides during landing, fleet season. Also, one phy A tutorial video on the https://www.fiskistofa.is/Fiskistofa Facebook site 143 Furthermore, a traceability which is been used to furt to allow better traceability subject to further develop	ected by om the IT star 2021. Fining of the rectangle to	y Fiskisto App is iff collal iskistofa he App' o regulat ive bee eir helpi neeting v the Ap ppl/tilky	ofa and in the pooration has also impler tion 298 was held by was miningal to the che determined and the che determined in the che che che che che che che che che c	the MFRI for rocess of ban, although so reported mentation is 8/2020 and training for squite bused in Akrane also publicar/afladagber App has beettion of di	for managereing made in timelines do as part of it has been in the data is fishermen by in the begins with coasished on the okarapp-my een implements of the coasis in the coasis	ment purposes. MFRI available to the MFRI for completion are f this 2 nd surveillance mandatory to register being received by the and captains at the ginning of the coastal tal fishermen. The Fiskistofa website and and on the mented in April 2021 is in catch records and		
Assessment Team Determination	The Assessment Team has determined that the information supplied is sufficient to meet the original CAP deliverable for year 2. The non-conformance remains open and on track towards appropriate closure.								
on Year-2 Corrective Evidence	The 3 rd surveillance activ App in the small vessel se		II revie	w evide	ence of cor	ntinuous im	plementation of the		

Form 9h Issue 2 June 2021 Page 93 of 103

¹⁴³ https://www.facebook.com/Fiskistofa-1151844504903713/videos/304666984614930/



7.1.1 Update on Recommendations

Assessment Teams may make Recommendations in areas where conformity to the RFM Standard could be improved. While Recommendations do not require Corrective Action Plans, the issues highlighted in these recommendations may be reviewed at surveillance audits.

recommendations may be	reviewed at surveillance audits.
Recommendation 1 (of 1)	
Clause:	3.1.1 and 3.1.2
Recommendation:	Several fisheries management plans state that it is the policy of the Icelandic government to protect vulnerable marine ecosystems (VMEs). VMEs of particular importance within Iceland include cold water coral communities and hydrothermal vent areas, but also deep-sea sponge aggregations (a threatened and declining habitat, according to OSPAR ¹⁴⁴) and sea-pen fields ¹⁴⁵ . Currently, there are explicit conservation measures for cold water corals and hydrothermal vents (i.e. area closures) but nothing explicit for either deep sea sponge aggregations or sea pen fields. The assessment team recommends that more formal conservation plans/measures are formulated for these VMEs.
Rationale:	These VMEs are not formally protected.
Progress against Recommendation:	The Ministry of Industry and Innovation has begun work on formulating a protection policy for vulnerable bottom ecosystems (or vulnerable marine ecosystems) within the Icelandic economic zone to shape procedures for the protection of fragile benthic ecosystems based on international standards criteria that Iceland is signatory to.

Form 9h Issue 2 June 2021 Page 94 of 103

¹⁴⁴ http://www.ices.dk/sites/pub/Publication%20Reports/Advice/2017/2017/Ecosystem_overview-Icelandic_Waters_ecoregion.pdf

https://novasarc.hafogvatn.is/project/



8 Recommendations for continued certification

8.1 Certification Recommendation

Following this surveillance audit, the Assessment Team recommends that the fishery be awarded continuing certified against the IRF Responsible Fisheries Management Standard Revision 2.0.

8.2 Certification Committee Determination

The involvement of a Certification's Certification Committee is only required where one or more new non-conformances are raised during a Surveillance Audit.

As no new non-conformances were raised during this Surveillance Audit, the involvement of a Global Trust's Certification Committee is not required; therefore, the above recommendation of the assessment team constitutes a Determination.

Form 9h Issue 2 June 2021 Page 95 of 103



9 References

Agnarsson, S, T. Matthiasson and F. Girya. 2016. Consolidation and distribution of quota holdings in the Icelandic fisheries. Marine Policy, 72:263-270	https://www.sciencedirect.com/science/article/pii/S 0308597X16302238
Althingi. 1996. Act 1996 nr. 57 on the conduct of marine fish stocks. Accessed 14 December 2021.	http://www.althingi.is/lagas/148a/2015112.html
Althingi. 2006. Fisheries Management Act, Lög No. 116 -2006 um stjórn fiskveiða. Accessed 14 December 2021.	https://www.althingi.is/lagas/nuna/2006116.html
Althingi. 2017. Act amending the Act on Access to Marine Marine Stocks and the Act on the Directorate of Fisheries (monitoring of weighing license holders). Accessed 14 December 2021.	https://www.althingi.is/altext/stjt/2017.048.html
Althingi. 2018. Act on fishing in Iceland's exclusive fishing zone 1997 no. May 26. Icelandic law, 20 January 2019. Issue 149a. Accessed 14 December 2021.	https://www.althingi.is/lagas/nuna/1997079.html
Althingi. Act 2015 nr. 112 on Marine Research Institute, research and advisory body for sea and water. Accessed 14 December 2021.	https://www.althingi.is/lagas/nuna/2015112.html
Althingi. Act Concerning the Treatment of Commercial Marine Stocks (Act No. 57 1996). Ministry of Business and Innovation. Accessed 14 December 2021.	https://www.althingi.is/lagas/149a/1996057.html
Althingi. Act on a Special Fee for Illegal Marine Catch (1992 nr. 37). Ministry of Business and Innovation. Accessed 14 December 2021.	https://www.althingi.is/lagas/149a/1992037.html
Althingi. Act on the Directorate of Fisheries (1992 no. 36). Ministry of Business and Innovation. Accessed 14 December 2021.	https://www.althingi.is/lagas/149a/1992036.html
Buhl-Mortensen L., Burgos J. M., Steingrund P., Buhl-Mortensen P., Ólafsdóttir S. H. and Ragnarsson S. A. 2019. Vulnerable marine ecosystems (VMEs) Coral and sponge VMEs in Arctic and sub-Arctic waters - Distribution and threats. TemaNord 2019:519 ISSN 0908-6692 http://dx.doi.org/10.6027/TN2019-519	http://norden.diva- portal.org/smash/get/diva2:1304079/FULLTEXT02.pd f

Form 9h Issue 2 June 2021 Page 96 of 103



Burgos JM, Buhl-Mortensen L, Buhl-Mortensen P, Ólafsdóttir SH, Steingrund P, Ragnarsson SÁ and Skagseth Ø. 2020. Predicting the Distribution of Indicator Taxa of Vulnerable Marine Ecosystems in the Arctic and Sub- arctic Waters of the Nordic Seas. Front. Mar. Sci. 7:131. doi: 10.3389/fmars.2020.00131	https://www.frontiersin.org/articles/10.3389/fmars.2 020.00131/full
Collection of laws and regulations in Icelandic fishery, 2021-2022 season.	https://simplebooklet.com/stjrnfiskveia20212022lgo greglugerir
Collette, B., Fernandes, P. & Heessen, H. 2015. Anarhichas minor. The IUCN Red List of Threatened Species 2015: e.T18263655A44739959.	https://www.iucnredlist.org/species/18263655/4473 9959#population
Fiskistofa. 2020 Fiskistofa Annual Report, 2020. Maritime surveillance chapter. Directorate of Fisheries	http://www.fiskistofa.is/media/arsskyrslur/Arsskyrsla _Fiskistofu_2020.pdf
Fiskistofa. 2020. About Fisheries Management. Accessed 14 December 2021.	http://www.fiskistofa.is/fiskveidistjorn/stjornfiskveid a/#Krokaaflamarksbatar
Fiskistofa. 2020. About the Directorate of Fisheries. Accessed 14 December 2021.	http://www.fiskistofa.is/umfiskistofu/
Fiskistofa. 2020. About the Directorate. Accessed 14 December 2021.	http://www.fiskistofa.is/english/about-the-directorate/
Fiskistofa. 2020. Catch composition in cod nets and bottom trawls to detect discards. Accessed 14 December 2021.	http://www.fiskistofa.is/umfiskistofu/frettir/aflasams etning-i-thorskanetum-og-botnvorpu
Fiskistofa. 2020. Catch logbook - App for electronic catch registration. Accessed 14 December 2021.	http://www.fiskistofa.is/umfiskistofu/frettir/afladagbokin-smaforrit-fyrir-rafraena-skraningu-afla
Fiskistofa. 2021. About Fisheries Management. Accessed 14 December 2021.	http://www.fiskistofa.is/fiskveidistjorn/stjornfiskveid a/#Sveigjanleiki_i_aflamarkskerfinu
Fiskistofa. 2021. Allocation of catch quotas for the fishing year 2020/2021. Accessed 14 December 2021.	http://www.fiskistofa.is/veidar/aflaheimildir/uthlutadaflamark/
Fiskistofa. 2021. Catch and quota status by fish species. Accessed 14 December 2021.	http://www.fiskistofa.is/english/quotas-and-catches/quota-status-and-catches-of-species-by-vessel/
Fiskistofa. 2021. Catches of all species. Accessed 14 December 2021.	http://www.fiskistofa.is/veidar/aflaupplysingar/afliallartegundir/
Fiskistofa. 2021. Closures. Accessed 14 December 2021.	http://www.fiskistofa.is/fiskveidistjorn/veidibann
Fiskistofa. 2021. Cod equivalents. Accessed 14 December 2021.	http://www.fiskistofa.is/fiskveidistjorn/stjornfiskveid a/thorskigildisstudlar/
Fiskistofa. 2021. Fisheries Control Division Accessed 14 December 2021.	http://www.fiskistofa.is/umfiskistofu/starfsemi/veidieftirlitssvid/

Form 9h Issue 2 June 2021 Page 97 of 103



Fiskistofa. 2021. Fisheries Management. Accessed 14	http://www.fiskistofa.is/fiskveidistjorn/
December 2021.	
Fiskistofa. 2021. Gutting factor. Accessed 14	http://www.fiskistofa.is/fiskveidistjorn/stjornfiskveid
December 2021.	a/slaegingarstudlar/
Fiskistofa. 2021. Overview map over closures etc	http://atlas.lmi.is/mapview/?application=haf
(Hafsja). Accessed 14 December 2021.	
Fiskistofa. 2021. Overview of VS catches by species.	http://www.fiskistofa.is/veidar/aflastada/vs-
Accessed 14 December 2021.	afli/vsafli.jsp
Fiskistofa. 2021. Regulatory Closures. Accessed 14	http://www.fiskistofa.is/fiskveidistjorn/veidibann/reg
December 2021.	lugerdarlokanir/
Fiskistofa. 2021. Rules for logbooks. Accessed 14	https://www.fiskistofa.is/fiskveidistjorn/afladagbaek
December 2021.	<u>ur/</u>
Fiskistofa. 2021. Rules for quotas for small	http://www.fiskistofa.is/veidar/aflaheimildir/byggdak
communiites (Byggdakvoti). Accessed 14 December	voti/
2021.	
Fiskistofa. 2021. Rules for small scale near shore	http://www.fiskistofa.is/fiskveidistjorn/umfiskveidistj
fisheries (Strandveidar). Accessed 14 December 2021.	ornunarkerfid/strandveidar/
Fiskistofa. 2021. Transfer of fishing rights. Accessed 14 December 2021.	http://www.fiskistofa.is/eydublod/flutningurveidiheimilda/
Fiskistofa. The Icelandic Directorate of Fisheries - Responsibilities and main tasks. Accessed 14	http://www.fiskistofa.is/media/utgefid_efni/DOF.pdf
December 2021.	
Government of Iceland. 2021. Fisheries Management	https://www.government.is/topics/business-and-
– main page. Incl. Link to harvest rules.	industry/fisheries-in-iceland/
Government of Iceland. 2021. Government	https://www.government.is/topics/business-and-
statement on international policy	industry/fisheries-in-iceland/international-policy/
,	
Government of Iceland. 2021. Statement on Fisheries	https://www.government.is/topics/business-and-
Management.	industry/fisheries-in-iceland/fisheries-management/
Guðjón Már Sigurðsson & al. Mælingar á brottkasti	https://www.hafogvatn.is/static/research/files/1608
porsks og ýsu 2016-2018	029972-hv2020-41.pdf
	-
ICES home page	http://www.ices.dk
ICES. 2017. Stock annex for Icelandic ling	http://www.ices.dk/sites/pub/Publication%20Report
	s/Stock%20Annexes/2017/lin.27.5a SA.pdf
ICES. 2019. Advice on management plan for Icelandic	http://www.ices.dk/sites/pub/Publication%20Report
ling.	s/Advice/2017/Special_requests/Iceland.2017.09.pdf
ICES. 2021. Advice on Icelandic ling.	https://www.ices.dk/sites/pub/Publication%20Repor
j	ts/Advice/2021/2021/lin.27.5a.pdf

Form 9h Issue 2 June 2021 Page 98 of 103



ICEC MCDEED Donort 2007, Continue 4 Charle in a matin	https://www.iooc.dk/sitoc/pub/Dublication0/200-
ICES WGDEEP Report 2007. Section 4 Stock identity; Section 4.3.3 Ling.	https://www.ices.dk/sites/pub/Publication%20Reports/Expert%20Group%20Report/acom/2007/WGDEEP
Section 4.3.3 Ling.	/Sec-04-%20Stock%20Identity.pdf
ICG. 2021. Icelandic Coast Guard. Accessed 14	http://www.lhg.is/english
December 2021.	
Jakobsdóttir K. B., Jón Sólmundsson H. B., Kristinsson	https://www.hafogvatn.is/static/research/files/hv20
K., Ólafsdóttir S. H. og Bogason V. 2020. Protected	<u>20-54.pdf</u>
areas within Iceland's territorial waters and fragile	
ecosystems. Summary for the Ministry of Industry and Innovation of the available data from areas in the	
sea around Iceland that have been closed for over 10	
years and fishing with demersal gear has been	
restricted or banned. HV 2021-49	
Manuals for the Icelandic bottom trawl surveys	https://www.hafogvatn.is/static/research/files/fjolrit
Hafrannsóknir nr. 156.	-156.pdf
MEDL 'Munnet's Multi-Hea Pro Programmed	https://github.com/Hafro/Muppet HCR/
MFRI. 'Muppet': Multi Use Pre Programmed Ecosystem Toolbox	intips.//github.com/namo/Muppet_nck/
MFRI. 2021. 2021 Cod technical report. Marine and	https://www.hafogvatn.is/static/extras/images/01-
Freshwater Research Institute.	cod tr1206999.pdf
MFRI. 2021. 2021 Anglerfish advice. Marine and	https://www.hafogvatn.is/static/extras/images/20-
Freshwater Research Institute.	anglerfish1259454.pdf
MFRI. 2021. 2021 Anglerfish technical report. Marine	https://www.hafogvatn.is/static/extras/images/20-
and Freshwater Research Institute.	anglerfish_tr1259453.pdf
MFRI. 2021. 2021 Atlantic halibut advice. Marine and	https://www.hafogvatn.is/static/extras/images/07-
Freshwater Research Institute.	atlantichalibut1259402.pdf
MFRI. 2021. 2021 Atlantic wolffish advice. Marine	https://www.hafogvatn.is/static/extras/images/15-
and Freshwater Research Institute.	atlanticwolffish1259434.pdf
MFRI. 2021. 2021 Blue Ling advice. Marine and	https://www.hafogvatn.is/static/extras/images/18-
Freshwater Research Institute.	blueling1259446.pdf
MFRI. 2021. 2021 Blue whiting advice. Marine and	https://www.hafogvatn.is/static/extras/images/kolm
Freshwater Research Institute.	unni 20211278352.pdf
MFRI. 2021. 2021 Capelin advice. Marine and	https://www.hafogvatn.is/static/extras/images/lodna
Freshwater Research Institute.	haust20211278547.pdf
MFRI. 2021. 2021 Cod advice. Marine and Freshwater	https://www.hafogvatn.is/static/extras/images/01-
Research Institute.	<u>cod1259506.pdf</u>
MFRI. 2021. 2021 Dab advice. Marine and Freshwater	https://www.hafogvatn.is/static/extras/images/13-
Research Institute.	<u>dab1259425.pdf</u>
MFRI. 2021. 2021 Demersal beaked redfish advice.	https://www.hafogvatn.is/static/extras/images/05-
Marine and Freshwater Research Institute.	demersalsmentella1259395.pdf

Form 9h Issue 2 June 2021 Page 99 of 103



MFRI. 2021. 2021 Golden redfish advice. Marine and Freshwater Research Institute.	https://www.hafogvatn.is/static/extras/images/04-goldenredfish1259391.pdf
MFRI. 2021. 2021 Golden redfish technical report. Marine and Freshwater Research Institute.	https://www.hafogvatn.is/static/extras/images/04-goldenredfish_tr1259389.pdf
MFRI. 2021. 2021 Greater silver smelt advice. Marine and Freshwater Research Institute.	https://www.hafogvatn.is/static/extras/images/23-greatersilversmelt1259465.pdf
MFRI. 2021. 2021 Greenland halibut advice. Marine and Freshwater Research Institute.	https://www.hafogvatn.is/static/extras/images/08-greenlandhalibut1259406.pdf
MFRI. 2021. 2021 Haddock advice. Marine and Freshwater Research Institute.	https://www.hafogvatn.is/static/extras/images/02-haddock1259378.pdf
MFRI. 2021. 2021 Haddock technical report. Marine and Freshwater Research Institute.	https://www.hafogvatn.is/static/extras/images/02-haddock_tr1259376.pdf
MFRI. 2021. 2021 harbour seal advice. Marine and Freshwater Research Institute.	https://www.hafogvatn.is/static/extras/images/radgiof-landselur20201286028.pdf
MFRI. 2021. 2021 Herring advice. Marine and Freshwater Research Institute.	https://www.hafogvatn.is/static/extras/images/22-herring1259461.pdf
MFRI. 2021. 2021 Herring technical report. Marine and Freshwater Research Institute.	https://www.hafogvatn.is/static/extras/images/30- herring_tr1260934.pdf
MFRI. 2021. 2021 Lemon sole advice. Marine and Freshwater Research Institute.	https://www.hafogvatn.is/static/extras/images/10-lemonsole1259413.pdf
MFRI. 2021. 2021 Ling advice. Marine and Freshwater Research Institute.	https://www.hafogvatn.is/static/extras/images/17-ling1259442.pdf
MFRI. 2021. 2021 Ling technical report. Marine and Freshwater Research Institute.	https://www.hafogvatn.is/static/extras/images/17-ling_tr1259440.pdf
MFRI. 2021. 2021 Mackerel advice. Marine and Freshwater Research Institute.	https://www.hafogvatn.is/static/extras/images/makr ill 20211278360.pdf
MFRI. 2021. 2021 Megrim technical report. Marine and Freshwater Research Institute.	https://www.hafogvatn.is/static/extras/images/12-megrim_tr1259422.pdf
MFRI. 2021. 2021 Megrim advice. Marine and Freshwater Research Institute.	https://www.hafogvatn.is/static/extras/images/12- megrim1259421.pdf
MFRI. 2021. 2021 Plaice advice. Marine and Freshwater Research Institute.	https://www.hafogvatn.is/static/extras/images/09- plaice1259410.pdf
MFRI. 2021. 2021 Saithe advice. Marine and Freshwater Research Institute.	https://www.hafogvatn.is/static/extras/images/03-saithe1259383.pdf
MFRI. 2021. 2021 Saithe technical report. Marine and Freshwater Research Institute.	https://www.hafogvatn.is/static/extras/images/03-saithe_tr1259382.pdf

Form 9h Issue 2 June 2021 Page 100 of 103



MFRI. 2021. 2021 seals advice. Marine and Freshwater Research Institute.	https://www.hafogvatn.is/static/extras/images/radgiof-landselur20201286028.pdf
MFRI. 2021. 2021 Spotted wolffish advice. Marine and Freshwater Research Institute.	https://www.hafogvatn.is/static/extras/images/16-spottedwolffish1259438.pdf
MFRI. 2021. 2021 Spotted wolffish technical report. Marine and Freshwater Research Institute.	https://www.hafogvatn.is/static/extras/images/16- spottedwolffish_tr1259436.pdf
MFRI. 2021. 2021 Starry Ray advice. Marine and Freshwater Research Institute.	https://www.hafogvatn.is/static/extras/images/24-starryray1259469.pdf
MFRI. 2021. 2021 Tusk advice. Marine and Freshwater Research Institute.	https://www.hafogvatn.is/static/extras/images/19- tusk1259450.pdf
MFRI. 2021. 2021 Tusk technical report. Marine and Freshwater Research Institute.	https://www.hafogvatn.is/static/extras/images/19- tusk_tr1259448.pdf
MFRI. 2021. 2021 Whiting advice. Marine and Freshwater Research Institute.	https://www.hafogvatn.is/static/extras/images/21-whiting1259458.pdf
MFRI. 2021. 2021 Witch advice. Marine and Freshwater Research Institute.	https://www.hafogvatn.is/static/extras/images/11-witch1259417.pdf
MFRI. 2021. MFRI Organisational Chart. Marine and Freshwater Research Institute. Accessed 24 January 2021.	https://www.hafogvatn.is/static/files/enska/skipurit hafrannsoknastofnun_enska.pdf
MFRI. 2021. Seabed mapping. Marine Research Institute.	https://www.hafogvatn.is/en/research/seabed- mapping
MII. 2020. Regulation 1256/2020 on (2nd) amendment to Regulation no. 468/2013, on the utilization of catch and by-products (spotted wolffish live release). Ministry of Industry and Innovation	https://www.reglugerd.is/reglugerdir/eftir- raduneytum/atvinnuvegaog- nyskopunarraduneyti/nr/22242
MII. 2020. Regulation 298/2020 on registration and electronic submission of catch information (via App). Ministry of Industry and Innovation	https://www.reglugerd.is/reglugerdir/eftir- raduneytum/atvinnuvegaog- nyskopunarraduneyti/nr/21887
MII. 2020. Regulation 726/2020 on commercial fishing in the fishing year 2020/2021. Ministry of Industry and Innovation.	https://www.reglugerd.is/reglugerdir/eftir- raduneytum/atvinnuvegaog- nyskopunarraduneyti/nr/0726-2020
MRI. 2010. Manuals for the Icelandic bottom trawl surveys in spring and autumn. Hafrannsóknir nr. 156. Marine Research Institute.	http://www.hafro.is/Bokasafn/Timarit/fjolrit-156.pdf
NAMMCO (2019). Report of the NAMMCO Scientific Committee Working Group on Harbour Porpoise, 19- 22 March, Copenhagen, Denmark.	https://nammco.no/wp- content/uploads/2019/02/final-report_hpwg- 2019.pdf
Nordic Council of Ministers. 2021. Vulnerable marine ecosystems (VMEs) Coral and sponge VMEs in Arctic and sub-Arctic waters – Distribution and threats.	http://norden.diva- portal.org/smash/get/diva2:1304079/FULLTEXT02.pd f

Form 9h Issue 2 June 2021 Page 101 of 103



Ólafsdóttir S. H., Ragnarsson S. A., Burgos J. M.,	https://www.hafogvatn.is/static/research/files/hv20
Hjörleifsson H., Jakobsdóttir K og Þórðarson G. 2021.	<u>21-50.pdf</u>
Protection of fragile benthic ecosystems. Summary of	
information and evaluation of five factors is concern	
sensitive bottom ecosystems for the Ministry of	
Industry and Innovation. HV 2021-50	
Oostdijk, Maartje, Conor Byrne, Gunnar Stefánsson,	https://www.pnas.org/content/117/40/24771
Maria J. Santos, Pamela J. Wood (2020). Catch–quota	
matching allowances balance economic and	
ecological targets in a fishery managed by individual	
transferable quota Proceedings of the National	
Academy of Sciences Oct 2020, 117 (40) 24771-	
24777;	
Regulation 743/2002. Reglugerð um möskvastærðir-	https://www.reglugerd.is/reglugerdir/eftir-
og utbúnað varpna til veiða á botnfiski, rækju og	raduneytum/atvinnuvegaog-
humri. (Mesh size and technical regulations in	nyskopunarraduneyti/nr/4032
bottom trawl for demersal fish, shrips and nephrops.)	
Regulation 745/2016. Reglugerð um vigtunog	https://www.reglugerd.is/reglugerdir/eftir-
skráningu sjávarafla. Regulation on weighing	raduneytum/sjavarutvegsraduneyti/nr/20213
Regulation rn. 660/2019. Detailed rules for	https://www.reglugerd.is/reglugerdir/eftir-
permanent closures for long line	raduneytum/atvinnuvegaog-
	nyskopunarraduneyti/nr/21661
Regulation rn. 660/2019. Detailed rules for	https://www.reglugerd.is/reglugerdir/eftir-
permanent closures for trawl	raduneytum/atvinnuvegaog-
	nyskopunarraduneyti/nr/21660
Vefbirting. 2021. Fisheries Regulation 2021-2022.	https://www.stjornarradid.is/efst-a-
	baugi/frettir/stok-frett/2021/09/23/Stjorn-fiskveida-
	2021-2022-Log-og-reglugerdir/
	1

Form 9h Issue 2 June 2021 Page 102 of 103



10 Appendices

10.1 Appendix 1 – Assessment Team Bios

10.1.1 Assessment Team Bios

Based on the technical expertise required to carry out this assessment, an Assessment Team was selected as follows.

Vito Romito, Lead Assessor

Vito has 10 years of expertise in fisheries certification and is an ISO14001 Certified Lead Auditor and MSC FCR v.2.0 and FCP v.2.1 approved Fisheries Team Leader for SAI Global with extensive experience in ecosystems effects of fisheries. Vito received a BSc (Honours) in Ecology and a MSc in Tropical Coastal Management from Newcastle University (U.K.), in between which he worked for a year in Tanzania, carrying out comparative biodiversity assessments of pristine and dynamited coral reef ecosystems around the Mafia Island Marine Park. For five years he worked at Global Trust Certification/ later SAI Global as Lead Assessor for all the fishery assessments in Alaska, Iceland and Louisiana. Vito has also carried out several IFFO forage fisheries assessments in Chile, Peru, Europe and other various pre-assessments in Atlantic and Pacific Canada. To date, Vito has headed and conducted dozens of assessments involving 40+ different species including salmonid, groundfish, pelagic, flatfish, crustacean and cephalopod species in Europe, North and South America, and SE Asia. For three years, as a senior fisheries consultant and then manager with RS Standards Ltd., he was involved in the development and testing of a Data Deficient Fisheries framework and v.2.0 fisheries standard for the ASMI Alaska RFM Scheme, and IFFO RS Improver/FIP projects related to South East Asia multispecies bottom trawl fisheries. Vito re-joined the SAI Global Fisheries Team in 2018 and has since been involved in MSC and RFM fisheries assessments in Canada, New England, Iceland, Alaska and Louisiana, the Baltic Sea, Ireland and Italy.

Dankert Skagen, Assessor

Dankert retired from the Institute of Marine Research (IMR), Bergen in 2010, where he worked for 22 years. His responsibilities included stock assessment, multispecies work, in particular in the North Sea, work connected to the introduction of the precautionary approach in fisheries and more recently, on development of harvest control rules and management strategies.

He was leader of the IMR research program for population dynamics and multispecies investigations in 1996-97 and for the development of new assessment tools for North-East arctic cod in 1998-99 and the assessment package TASACS in 2007-08. In addition, he has developed several programs for simulating harvest control rules that are commonly used in fisheries management today. Within ICES, he has participated in a wide range of working groups and has been chairman of several of them, including the Study Group of Management Strategies. He was chairman of the Resource Management Committee for 3 years and member of ACFM for 7 years. Dankert has been involved with sustainability assessment of Icelandic fisheries for 10 years.

Form 9h Issue 2 June 2021 Page 103 of 103